











Amended November 7, 2017 (Land Use Map only; under separate cover)
Amended July 24, 2018 (Land Use Map only; under separate cover)



ACKNOWLEDGMENTS

CITY COUNCIL

Bob Sampayan, Mayor

Robert H. McConnell, Vice Mayor

Osby Davis, Mayor (former)

Pippin Dew-Costa

Jesus "Jess" Malgapo

Katy Miessner

Hermie Sunga

Rozzana Verder-Aliga

PLANNING COMMISSION

Landis Graden, Chair

Marvin Kinney, Vice-Chair

Anthony Adams (former)

Roberto Cortez

Karimah Karah (former)

Diosdado "JR" Matulac

Chris Platzer

Robert Schussel

Jim Scoggin (former)

ECONOMIC VITALITY COMMISSION

Blair Abee

Rey Amador

Diana Dowling

Bre Jackson

Singh Jagdip

Francisco Salanga III

Gregoria Torres

PARTNER AGENCIES

Greater Vallejo Recreation District (GVRD)

Solano County Transit (SolTrans)

Solano County Library

Solano County Public Health Department

Solano County Resource Management

Department – Planning Services

Solano Transportation Authority

Vallejo City Unified School District

Vallejo Sanitation & Flood Control District

GENERAL PLAN WORKING GROUP

Tony Adams, Chair

Patricia Gatz, Vice Chair

Jonathan Atkinson

Peggy Cohen-Thompson

Jimmy Genn

Candace Holmes

S. Bre Jackson

Marvin Kinney

Patricia Kutza

Sarah Nichols

Brendan Riley

Cynthia Ripley

Jim Scoggin

Nathan Daniel Stout

Marian Swanson

Pearl Jones Tranter (former)

Johnny Walker (former)

AD HOC ARTS ELEMENT COMMITTEE

Tony Adams, GPWG

Erin Bakke

Paul Boneberg

Jimmy Genn, GPWG

Thia Markson

Sarah Nichols, GPWG

Carol Pearlman

Nathan Stout, GPWG

Dalia Vidor

T.J. Walkup

STAFF

Daniel E Keen, City Manager

Teri Killgore, Assistant City Manager

Craig Whittom, Assistant City Manager (former)

Claudia Quintana, City Attorney

Inder Khalsa, *Attorney*

Andrea Ouse, Community & Economic Development Director

David Kleinschmidt, Public Works Director

Jill Mercurio, P.E., City Engineer

Andrew Bidou, Police Chief

Jack McArthur, Fire Chief

Khadijah Hargett, Assistant City Attorney

Dina Tasini, *Planning Manager*

Mark Hoffheimer, Senior Planner/Project Manager

Michelle Hightower, Senior Planner

Leslie Trybull, Executive Secretary

Kathleen Diohep, *Economic Development Manager*

Alea Gage, Economic Development Project Manager

Joanna Altman, *Administrative Analyst II*

CONSULTANTS

PlaceWorks

Cynaka Harper

BAE Urban Economics

Coastland Civil Engineering

Fehr & Peers Transportation Consultants

Environmental Collaborative

Sonoma State University-Center for Sustainable Communities

PHOTO CONTEST SUBMITTERS

Kathy Beistel Jamin Lombre

S.B. Lauren McNaughton

Ellen Colafrancesco Susan Noll

Cyndi Combs Arianna Sampayan

Christy Dye Dede Scrivner Jonathan Gordon **Brook Sinclair** Monica Steele

Keith Thompson Jerry Horton

Patricia Kutza Isidore Villenas

Matt Larson Bill Williams

TABLE OF CONTENTS

1	INTRODUCTION	1-1
	WHAT IS A GENERAL PLAN?	1-1
	GENERAL PLAN REQUIREMENTS	1-2
	RECENT PLANNING EFFORTS	1-2
	PLAN OBJECTIVES	1-4
	GOALS, POLICIES, AND ACTIONS	
	HOW TO USE THIS PLAN	
	ANNUAL REVIEW BY PLANNING COMMISSION	
	AMENDING THE PLAN	1-8
2	PLANNING FRAMEWORK	2-1
	PLANNING AREA	2-1
	THE GENERAL PLAN UPDATE PROCESS	2-5
	COMMUNITY VISION: RIVER AND BAY CITY	2-8
	FROM VISION TO LAND USE MAP	2-14
3	COMMUNITY AND PEOPLE	3-1
	DEMOGRAPHIC PROFILE	3-2
	GOALS, POLICIES, ANDACTIONS	3-3
	GOAL CP-1: HEALTHY COMMUNITY	3-3
	HEALTHY EATING	3-3
	ACTIVE LIVING	3-5
	URBAN GREENING AND COMMUNITY HEALTH	3-6
	SOCIAL FACTORS AFFECTING HEALTH	3-7
	TOBACCO AND ALCOHOL	3-7
	HEALTHY ENVIRONMENT	3-8

	GOAL CP-2: SAFE CITY	3-10
	LAW ENFORCEMENT AND CRIME PREVENTION	3-10
	FIRE PROTECTION	3-13
	GOAL CP-3: STRONG COMMUNITY BONDS	3-14
	SCHOOLS AND LEARNING	3-14
	PARKS AS GATHERING PLACES	3-16
	RECREATION AND CULTURE	3-24
	GOAL CP-4: ACTIVE, PARTICIPATORY COMMUNITY	
	OPEN GOVERNMENT	3-27
	ACTIVE CIVIL SOCIETY	3-29
	GOAL CP-6: CARING, EQUITABLE COMMUNITY	3-30
	COMMUNITY SERVICES	3-30
	DIVERSITY	3-31
4	NATURE AND BUILT ENVIRONMENT	4-1
	GOALS, POLICIES, AND ACTIONS	4-2
	GOAL NBE-1: BEAUTIFUL CITY	4-2
	NATURAL RESOURCES	4-2
	SCENIC RESOURCES	4-5
	OPEN SPACE	4-5
	URBAN GREENING	4-7
	CULTURAL AND HISTORIC RESOURCES	4-8
	COMMUNITY STANDARDS	4-11
	RESOURCE CONSERVATION	4-12

	GOAL NBE-2: A PLACE WHERE PEOPLE WANT TO BE	4-13
	SENSE OF PLACE	4-13
	REGIONAL DESTINATION	4-15
	GROWTH MANAGEMENT	4-16
	GOAL NBE-3: PRIDE IN IDENTITY	4-17
	DOWNTOWN/WATERFRONT	
	OTHER DISTRICTS	4-20
	EMPLOYMENT CENTERS	
	RESIDENTIAL NEIGHBORHOODS	
	CENTRAL CORRIDOR/NEIGHBORHOOD CORRIDORS	4-22
	GOAL NBE-4: ICONIC WATERFRONT	4-23
	COMMUNITY ENHANCING USES	4-24
	ACCESS AND CONNECTIVITY	4-24
	GOAL NBE-5: HAZARD PROTECTION	4-25
	PREPAREDNESS	4-26
	FLOOD CONTROL	4-30
	HAZARDOUS MATERIALS	
	NOISE	4- 36
5	ECONOMY, EDUCATION, AND TRAINING	5-1
	ECONOMIC PROFILE	
	VALLEJO'S KEY ECONOMIC ASSETS	5-3
	GOALS, POLICIES, AND ACTIONS	5-6
	GOAL EET-1: STRONG, STABLE, AND DIVERSE ECONOMY	
	BUILDING KEY INDUSTRY CLUSTERS	
	ARTS AND ENTERTAINMENT	
	MARKETING VALLEJO	
	STEWARDSHIP OF PUBLIC ASSETS	
	TRACKING PERFORMANCE	5-11
	GOAL EET-2: GOOD JOBS, EDUCATION, AND TRAINING	
	BUSINESS ATTRACTION	
	WORKFORCE DEVELOPMENT	5-13

	GOAL EET-3: INNOVATION, ENTREPRENEURSHIP, AND SUCCESSFU	L
	LOCAL BUSINESSES	5-15
	BUSINESS DEVELOPMENT	
	DISTRICTS AND CORRIDORS	5-16
	INFRASTRUCTURE TO SUPPORT LOCAL INNOVATION AND	
	ENTREPRENEURSHIP	5-17
	GOAL EET-4: SUSTAINABLE ECONOMIC DEVELOPMENT	5-19
	SUSTAINABLE DEVELOPMENT AND GREEN BUSINESS	5-19
	EXPANDING FINANCIAL OPPORTUNITY	5-20
ŝ	MOBILITY, TRANSPORTATION, AND CONNECTIVITY	6-1
	GOALS, POLICIES, AND ACTIONS	6-2
	GOAL MTC-1: REGIONAL TRANSPORTATION HUB	
	REGIONAL TRANSIT	6-4
	REGIONAL GOODS TRANSPORT	6-5
	TRAILS	6-7
	GOAL MTC-2: MOBILE COMMUNITY	6-9
	SAFE STREETS	6-9
	CITYWIDE MOBILITY	6-11
	ECO-MOBILITY AND SUSTAINABLE TRANSPORTATION	6-19
	GOAL MTC-3: INTERCONNECTED COMMUNITY	6-22
	CITYWIDE CONNECTIVITY	
	ACTIVE TRANSPORTATION	6-25
	DOWNTOWN/WATERFRONT	6-26
	WATERWAYS	
7	LIST OF ARTS AND CULTURE AND COMMUNITY HEALTH	
	POLICIES AND ACTIONS	7-1

List of Charts

CHART PF-1	Existing Land Use	2-4
	Vallejo's Ethnic Composition	
CHART CP-2	Educational Attainment in Vallejo	3-2
CHART MTC-1	Commute Modes	6-4

List of Maps

MAP PF-1	Location and Setting	2-2
MAP PF-2	Vacant Residential and Commercial Parcels	2-5
MAP PF-3	Specific Plan and Master Plan Areas	2-10
MAP PF-4	Opportunity Areas	2-11
MAP PF-5	City Elements	2-15
MAP PF-6	Land Use Map	2-17
MAP CP-1	Public Safety Facilities	3-11
MAP CP-2	Parks and Schools	3-18
MAP CP-3	Parks Service Area	3-19
MAP CP-4	Cultural and Recreational Facilities	3-26
MAP NBE-1	Regional Open Space and Waterways	4-6
MAP NBE-2	Historic Resources	4-10
MAP NBE-3	Earthquake and Liquefaction Hazard Zones	
MAP NBE-4	Wildfire Risk Areas	4-28
MAP NBE-5	Flood Zones and Dam Inundation Areas	4-32
MAP NBE-6	Projected Sea Level Rise	4-33
MAP MTC-1	Regional Connections	
MAP MTC-2	Regional Trail Network	6-8
MAP MTC-3	Circulation	6-13
MAP MTC-4	Preliminary Complete Streets Overlay	6-17
MAP MTC-5	Bicycle Network	6-23
MAP MTC-6	Transit Service	6-24

List of Figures

FIGURE PF-1	Vallejo Historical Street Pattern	2-3
	Floor Area Ratio	
FIGURE EET-1	Fiscal Sustainability	5-5
FIGURE MTC-1	Bikeway Classification	6-25

List of Tables

TABLE 1-1	General Plan Chapters and State-Mandated Elements	1-2
TABLE 1-2	Consistency with Adopted Plans	1-3
TABLE PF-1	General Plan Relationship to Development Code	2-23
TABLE PF-2	Development Pattern and Corresponding Development	
	Code	2-24
TABLE CP-1	Age Distribution: Vallejo and the San Francisco Bay Area,	
	2000-2012	3-2
TABLE CP-2	Vallejo Parks and Sports Facilities	3-20
TABLE NBE-1	California Land Use Compatibility for Community Noise	
	Environments	4-37
TABLE EET-1	Vallejo Jobs Trends	5-2
TABLE EET-2	Unemployment Rates 2016	5-2
TABLE EET-3	Vallejo Employment by Industry Sector	5-2
TABLE EET-4	Top Vallejo Employers	5-3
TABLE EET-5	Key Actors in Economic Development	5-4
TABLE MTC-1	Vallejo General Plan Mitigated Update: Traffic Volume	
	Forecasting	6-14
TABLE MTC-2	Vallejo Preliminary Complete Street Definitions	6-15



INTRODUCTION

WHAT IS A GENERAL PLAN?

Every municipality in California is required by the State to adopt and periodically update a general plan that provides a comprehensive, long-range statement of the jurisdiction's land use policies for the coming decades. Propel Vallejo: General Plan 2040 is the City government's primary tool to guide physical change within the city limits, and, in some cases beyond them in a Sphere of Influence (SOI) (where City services may someday be provided), which is collectively referred to as the Planning Area. The SOI includes unincorporated islands in the community and adjacent areas where land use decisions in areas governed by Solano County might affect quality of life for Vallejoans.



A general plan is broad in scope, addressing all geographic areas within the City's Planning Area and all issues relating to the physical character of the city. In addition, the plan is visionary—it looks 25 years into the future and focuses on broad, emerging trends that will shape the Vallejo of tomorrow. Finally, the plan must be internally consistent: its policies and actions are vital to carrying out goals and complement one another across topic areas without conflicting.¹

The Propel Vallejo General Plan is the community's overarching policy document that defines a vision for future change and guides the location and character of development, enhancing the local economy, conserving resources, improving public services and safety, and fostering community well-being. The General Plan is the City's primary land use regulatory tool and describes the means necessary to achieve the community's vision for the future. The General Plan is Vallejo's constitution for future change and, together with the Development Code (Title 16 of the Municipal Code) and other related sections of the Municipal Code, will serve as the basis for planningrelated decisions made by City staff, the Planning Commission, the City Council, and other City boards and commissions.

¹ California Governor's Office of Planning and Research, General Plan Guidelines, Public Draft of the General Plan Guidelines, October 2015.

GENERAL PLAN REQUIREMENTS

A city's zoning regulations and subdivision approvals must be consistent with an adopted general plan. Once a general plan is adopted, updated, or amended, the zoning, subdivision, and other land use regulation ordinances must be amended to be consistent with the plan, as needed. State law requires that a general plan contain seven "elements": land use, circulation, housing, conservation, open space/parks and recreation, safety, and noise. Optional elements may also be added, such as an Economic Development element; several additional optional elements are proposed in the Propel Vallejo General plan. Table 1-1 compares the State-mandated elements to the structure of Propel Vallejo: General Plan 2040.

TABLE 1-1 General Plan Chapters and State-Mandated Elements

Propel Vallejo: General Plan 2040 Chapter	Required Element ^{a,b}	Optional Element
Community & People	Open Space	Healthy Community
Nature & Built Environment	Land Use Conservation Noise Safety	Arts and Culture Historic Preservation
Economy, Education, & Training	_	Economic Development
Mobility, Transportation, & Connectivity	Circulation	-

a. Required per California Government Code Section 65302.

The general plan is to be considered and used as a whole. Case law and accepted land use practice stress the equality of the elements in a general plan. Since all general plan

elements carry equal weight, no single section, chapter, or subject can be stressed while ignoring others. All of the sections should be read together, although updates to the Housing Element are required more frequently under a separate, more specific set of State laws.

The Propel Vallejo General Plan update consolidates the elements found in the 1999 Plan (the last updated General Plan) into the following four chapters: Community and People; Nature and the Built Environment; Economy, Education, and Training; and Mobility, Transportation, and Connectivity. Table 1-1 shows the way in which the General Plan Update incorporates the State-mandated elements. State law requires an update to the Housing Element every seven years; the City last updated the Housing Element in May 2015 to cover the planning period between 2015 and 2023. The General Plan update does not involve any amendments to the Housing Element.

RECENT PLANNING EFFORTS

Perspectives regarding planning in Vallejo have changed significantly since the economic downturn of the 1990s and the closure of the Mare Island Shipyard in 1996, which brought the need to reorient the local economy. The prior General Plan update in 1999, which emphasized Vallejo's strategic location and transportation connections, led to the adoption of long-range plans for key areas, including the Mare Island



b. The Vallejo General Plan also includes the State-required Housing Element. The Housing Element is not part of the General Plan Update.

Specific Plan, Downtown Vallejo Specific Plan, Vallejo Waterfront Planned Development Master Plan and Design Guidelines, and the County Fairgrounds/ Discovery Kingdom area ("Solano 360," see Table 1-2).

Other important recent City planning initiatives include establishment of the Vallejo Waterfront & Downtown Priority Development Area (PDA) and the adoption of the 2015-2023 Housing Element. The General Plan connects the goals of these specific plans together into one unified and cohesive vision that continues to meet the legal requirements of both those specific plans and the General Plan to guide future preservation and change throughout the entire city, including areas that have not previously been subject to more detailed planning efforts.

The General Plan update also solidifies the initiatives contained in the City's first-ever Climate Action Plan (CAP), adopted in 2012. The CAP seeks to reduce communitywide greenhouse gas (GHG) emissions in the categories of City government operations, renewable energy, and transportation; and it promotes energy efficiency, water conservation, and adaptation to changing environmental conditions.



TABLE 1-2 **Consistency with Adopted Plans**

Specific or Master Plan	Consistency with General Plan Update (GPU)
Sonoma Boulevard Specific Plan – (SBSP) 2017	YES: GPU encompasses SBSP uses and is subject to the same Environmental Impact Report and resulting mitigation.
Solano360 Specific Plan – 2013	YES: GPU does not propose any changes to Solano360, and its policies would continue implementation of the Specific Plan.
Waterfront Planned Development Master Plan — (WPDMP) 2007	YES: GPU does not propose any significant changes to WPDMP, and its policies would continue implementation of the Master Plan. GPU allows for a broader range of uses, affording flexibility in associated regulations such as building types and parking in Central and Southern Waterfront areas, pending an amendment process.
Downtown Specific Plan (DSP) – 2005	YES: GPU does not propose any significant changes to DSP, and its policies would continue implementation of the Specific Plan, except for development standards, which will be removed from the Specific Plan and addressed by the City's Development Code.
Mare Island Specific Plan – (MISP) 1999, 2005, most recently amended 2013	YES: GPU does not propose any changes to MISP, and its policies would continue implementation of the Specific Plan, except for the Badge and Pass site at the corner of Wilson Avenue and Tennessee Street, which will be removed from the Specific Plan and addressed by the City's General Plan and Development Code.
White Slough Specific Plan — 1995	YES: GPU does not propose any significant changes to the Specific Plan, and its policies would continue implementation of the Specific Plan, except for land use policies and corresponding development standards for commercial and residential development, which will be removed from the Specific Plan and addressed by the City's General Plan and Development Code.
Northgate Specific Plan — 1988	NOT APPLICABLE: Due to near buildout of the area the Specific Plan has effectively been achieved; the land use designations have been incorporated into the land use map of the General Plan.
Hiddenbrooke Specific Plan – 1987	YES: GPU does not propose any changes to the Specific Plan and its policies would continue implementation of the Specific Plan.

PLAN OBJECTIVES

In conceiving the Propel Vallejo effort, the City Council sought to create a comprehensive General Plan Update that would go beyond State requirements to also emphasize economic development; historic preservation; arts and culture; and community health. The Council's goals for the Plan included not only protecting and improving on the City's existing physical, social, and economic conditions, but also to promote sustainability and improve the efficacy of non-automobile transportation in Vallejo.

The Council directed that a communitywide inclusive process be utilized using both proven and innovative outreach strategies. Accordingly, a multifaceted, two-year campaign of public engagement, ranging from face-to-face to entirely digital input opportunities, brought involvement from community members who represent a broad cross-section of interests and cultural concerns, and ensured participation from all population sectors of the city, including underserved communities.

Based on the City Council direction and broad community input, the specific objectives of the General Plan Update include:

- Focusing future growth to foster a vibrant Downtown/Waterfront District, strong job centers, livable neighborhoods, thriving neighborhood corridors, and retail/ entertainment clusters that draw visitors from the city and the region.
- Preserving and enhancing the natural, historic, and scenic resources that make Vallejo special.
- Establishing Vallejo as an attractive place to live, work, shop, and enjoy time off.
- Providing a balance of employment and housing opportunities locally.
- Attracting and supporting investment for rehabilitation and new development that builds the tax base and provides fiscal stability to fund municipal services.

- Promoting infill development, particularly on vacant and underutilized parcels in central areas of Vallejo.
- Leveraging publicly owned lands and infrastructure investments to catalyze development in key opportunity areas.
- Ensuring there is land available to accommodate public facilities as growth takes place.






- Focusing development and redevelopment near existing and planned transit facilities including the Ferry Terminal and Vallejo Transit Station, to make it easier and more convenient for residents and people who work in Vallejo to use transit.
- Strengthening and enhancing connections between neighborhoods and key destinations in the community.
- Providing a range of options for getting around Vallejo, including alternatives to the automobile such as biking, walking, and transit.
- Fostering a stable and diverse local economy built on local strengths in the manufacturing, health and life sciences, higher education and tourism sectors.
- Helping to build strong connections between residents, businesses, community groups, and City officials, and encouraging active participation in civic life.
- Increasing personal safety and emergency preparedness.

GOALS, POLICIES, AND ACTIONS

Propel Vallejo: General Plan 2040 is built around a series of goals, policies, and actions that describe what needs to be done to achieve the community's vision for the future. "Goals" are end-states; they describe what the community wants to accomplish to resolve a particular issue or problem. Policies and actions guide day-to-day decisionmaking so that there will be continuing progress toward the attainment of goals. Goal, policy, and action are further defined as follows:

- Goal: A general, overall, and ultimate desired outcome toward which the City will direct effort during the 25-year timeframe of the general plan.
- Policy: A specific statement that regulates activities in the City, guides decisionmaking, and directs implementing actions to achieve a goal. General Plan policies



- guide City staff and the Planning Commission in their review of land development projects and in decision-making about City actions.
- Action: A measure, procedure, or technique intended to implement one or more policies to help reach a specified goal. An action may be ongoing or something that can be completed in a targeted timeframe.

The goals, policies, and actions are a critical component of the General Plan. Goals determine what should be done and where. Policies and actions together establish who will do the work and how and when the goals will be carried out. Accompanying narratives explain why. Taken together, they describe the steps the City and the community must take to make the vision of the General Plan a reality.

The plan is meant to be a useful, everyday guide for what to do where and when. Explanatory text is provided where needed, and every action is listed and numbered under a specific policy. However, an action can sometimes help implement more than one policy, so there are cross-references provided in the Plan where appropriate.

STRUCTURE

Propel Vallejo: General Plan 2040 includes this introduction; a description of the City's land use planning framework; and the four separate chapters that establish goals, policies, and actions for the seven elements covering the topics required by California State Government Code Section 65302; as well as for optional elements covering economic development, historic preservation, arts and culture, and community health. In addition, the plan includes an index, glossary, and implementation plan summarizing all of its actions. The General Plan structure is summarized as follows:

1. **Introduction** – Describes the required elements of a General Plan and its production process, and provides an overview of the plan's principles, objectives, and organization.

- Planning Framework Covers existing land use conditions and policy framework, and presents opportunity areas that help guide the location, intensity, and type of future growth and development in the city and its SOI.
- 3. Community & People Addresses a range of issues related to community well-being and includes strategies for strengthening bonds between community members. The focus of this chapter is on fostering a climate of collaboration and opportunities for collective impact. It is organized around five key goals that represent priorities for Vallejoans: healthy community; safe city; strong community bonds; active participatory community; and caring, equitable community.
- **4. Nature & Built Environment** Covers the following topic areas required by California law: land use, conservation, open space, noise, and safety. Additionally it covers the following optional topics of importance to the Vallejo community: historic preservation and arts and culture.
- 5. Economy, Education, & Training Covers economic development, an optional topic for the State, but a topic of great importance and emphasis for the City. It outlines a vision for building a strong, stable, and diverse economy, and it addresses the locally important issues of workforce development, innovation, and green business practices.
- 6. Mobility, Transportation, & Connectivity Covers the State-mandated topic area of circulation, including circulation of people and goods by road, rail, and water for all users, such as pedestrians, bicyclists, motor vehicles, and trucks. Additionally, it addresses the locally important issues of regional and local connectivity within and between Vallejo's neighborhoods, including recreational trails.

7. Index & Glossary – The index cross-references goals, policies, and actions found throughout the plan, while the glossary lists terms used in the plan, organized by subject.

Chapters 3 through 6 take their titles from and build on the four categories of Guiding Principles developed by community members for Propel Vallejo (see Chapter 2). An additional section within the Nature and Built Environment chapter has been added to satisfy State legal requirements for policies and actions needed to protect life and property from natural and human-made hazards.

HOW TO USE THIS PLAN

The General Plan is used as a point of reference for a variety of interested parties. Some of the key groups that will use the General Plan include elected and appointed City officials, City staff, city residents, and individuals proposing new development projects when making decisions regarding such topics as subdivisions, capital improvements, and neighborhood rehabilitation. For all of these users and many others, the policies in this General Plan are intended to provide clear guidance and explanation of the City land use decision-making processes and about how Vallejo may grow, change, or stay the same.

In general, actions that use the words "require," "prohibit," or "shall" are mandatory. Policies that use the words "encourage," "promote," "discourage," "consider," or "should" are not mandatory, and the City may choose to modify its course of action in cases where a policy may not prove appropriate for a particular situation or if extenuating factors, such as competing priorities or budget limitations, would make it difficult to follow a policy direction verbatim.

As described in Chapter 2, Planning Framework, the general plan update process involved a wide variety of stakeholders and interests. As a result, this General Plan is

intended to meet multiple, and sometimes competing, policy objectives, and the City may not be able to strictly adhere to every policy in every decision that it makes to implement the overall goals of this General Plan. The City Council will continue to have discretion over prioritizing overall policy objectives to implement this General Plan in instances in which competing policy objectives may affect a single decision.

Finally, the plan is intended to be understandable and easily available to the public, in part because policies will be carried out only if they continue to merit community support. If and as conditions in Vallejo change, the Plan can and should be interpreted, and modified as necessary, to reflect and remain consistent with the City's and community's desires and priorities.

ANNUAL REVIEW BY PLANNING COMMISSION

State law requires the Planning Commission to report annually to the City Council, California Office of Planning and Research, and California Department of Housing and Community Development on:

- The status of the plan and progress in implementing it.
- The City's progress in meeting its share of regional housing needs pursuant to Government Code Section 65584.
- Local efforts to remove governmental constraints to the maintenance, improvement, and development of housing pursuant to Government Code Section 65583(c)(3).
- The degree to which the plan complies with the general plan guidelines developed and adopted pursuant to Government Code Section 65040.2.

In addition, the State expects the Planning Commission to review the City's capital improvements program annually for consistency with the General Plan.

AMENDING THE PLAN

Finally, the General Plan is intended to be as dynamic as needed by the Vallejo community. State law allows up to four general plan amendments *per mandatory element* per year. Requested amendments in California tend to be proposed by land owners seeking to change the land use designation for specific properties. In addition, the City could amend the General Plan in response to changes in growth and market demand or for other policy reasons.

Although much of the General Plan represents regulatory guidance and is subject to this limitation, many items in the General Plan are provided for informational purposes only. Items included for illustrative purposes, such as photographs, figures, and maps, do not establish General Plan policy and do not require a formal General Plan amendment to update or revise; their purpose is to help make the plan more user friendly. Similarly, typographical corrections and parcel boundary changes may be made without a formal General Plan amendment. However, modifications to figures that reflect State or City regulation, such as the General Plan Land Use Map (Map PF-5) or Circulation map (Map MTC-3) could require a General Plan amendment.

As time passes, the City may find it desirable to revise portions of the General Plan to reflect land use map changes or other changing circumstances. It generally is recommended that the City comprehensively review the plan every five years to determine whether it still reflects the community's values, as well as the city's physical and economic conditions. State law requires California's Office of Planning Research to publish the names of jurisdictions with general plans older than 10 years and to notify the respective City Councils of these jurisdictions.



PLANNING FRAMEWORK

Valleio is a vibrant and diverse community, located in the San Francisco Bay Area at a gateway to the inner Bay Area and the Napa Valley. Blessed with scenic natural beauty and a rich history, Vallejo is the largest city in Solano County and the tenth largest in the Bay Area (with 118,000 residents in 2016). This chapter presents the planning context for the Vallejo General Plan, summarizing local history, existing land use, major recent planning initiatives, and the process for developing the plan. It also outlines the vision for Vallejo in 2040, encapsulated in the General Plan Land Use Map.

PLANNING AREA

The city encompasses an area of approximately 50 square miles, framed by San Pablo Bay and the Napa/Sonoma Marshes on the west, the Carquinez Strait to the south, and unincorporated Solano County open space lands to the northeast (see Map PF-1). The General Plan considers land within the city limit as well as surrounding land the City may annex in the future, known as the Sphere of Influence (SOI). Determined in conjunction with the Solano County Local Agency Formation Commission (LAFCO), the SOI is an area of approximately 4.5 square miles that could be provided with City services in the future and can therefore be considered as a potential future boundary of Vallejo. In the future, a General Plan amendment would address these areas if and when the City considers annexing these areas. Together, the city limit, unincorporated County islands within the community, and the SOI comprise the Planning Area.





Napa -Sonoma Marshes Wildlife Area CITY OF AMERICAN CANYON Napa-Sonoma Marshes Wildlife Area Napa/ Sonoma San Pablo Bay National Marshes Wildlife Refuge Benicia MARE ISLAND San Pablo Bay Recreation Area CITY OF BENICIA 0 0.325 0.65

MAP PF-1 Location and Setting

Vallejo City Limit



Regional Open Space (Outside Vallejo)



Sphere of Influence (SOI) Railroad

Regional Location



Source: City of Vallejo, 2014; Solano County, 2014; USGS, 2014; Bay Area Open Space Council, 2014; PlaceWorks, 2016.

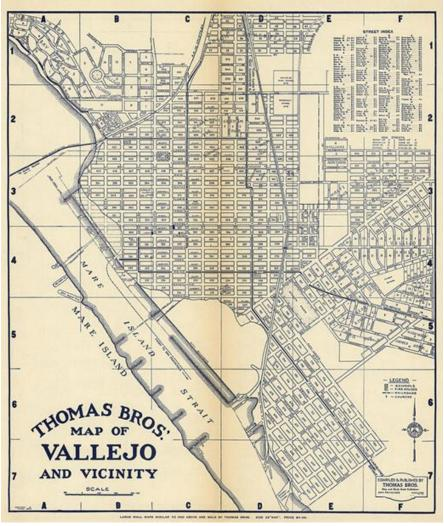
HISTORY

While some of the earliest settlers of the area were the Native American Patwin and Carquin peoples, the town of Vallejo was originally built by people of European descent with streets laid out in a simple grid pattern along the waterfront. When California gained statehood in 1850, General Mariano Guadalupe Vallejo donated 156 acres of land to the United States, and for three years the city was the seat of State government. In the early days, growth was slow, in part because of a shortage of building materials, but with the establishment of the first west coast US naval facility on Mare Island in 1854 and the arrival of the transcontinental railroad in 1870, the population and the local economy began to grow.

With the addition of fill into the Mare Island Strait in the later 1800's, Vallejo's main street moved shoreward from Alameda Street (now also Broadway Street to the north) to Sonoma Street (now Sonoma Boulevard). The waterfront played a pivotal role in the history of the city, and its commercial importance brought prosperity to Vallejo. Figure PF-1 depicts the street pattern during this time period. Rail connections to agricultural areas made Vallejo the nation's largest wheat shipping port in the late 19th Century, and in the early 20th Century shipbuilding activities on Mare Island were spurred by the Spanish American War, the opening of the Panama Canal, and World War I. The Navy became the primary engine of the local economy during World War II, and the local population swelled from 20,000 residents in 1940 to nearly 90,000 in 1945, as the shipyard workforce expanded.

Development in the early 20th Century was concentrated near the waterfront, across the Strait from the shipyard. The downtown area was largely rebuilt with two and three story buildings between 1910 and 1920; however, the development of highways and freeways began to change the local land use pattern. State Route (SR) 37, running 21 miles along the northern shore of San Pablo Bay, was built in 1917 to connect Novato to Vallejo. Lincoln Highway- the first transcontinental highway-was realigned in 1927 and guided travelers along a route now paralleled by Interstate 80 (I-80) through Davis, Vallejo and Berkeley, where drivers transferred to San Francisco via ferry. What is now Interstate 780 (I-780), opened as a State highway in 1935 and was redesignated to federal status in 1955.

FIGURE PF-1 VALLEJO HISTORICAL STREET PATTERN



Source: Thomas Brothers Maps

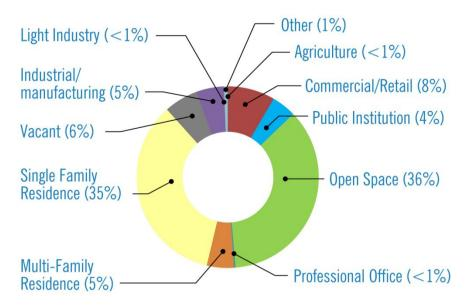
Sonoma Boulevard served not only as a main street but also as a major regional connector until the opening of I-80 in the 1950s; the following decades saw development of Vallejo's suburban neighborhoods, including Glen Cove with over 9,000 homes, Northgate with more than 2,000 homes and 2 million square feet of commercial and business development, and Hiddenbrooke with approximately 1,400 homes around a championship golf course. With new residents and constrained highways, direct ferry service between Vallejo and San Francisco resumed in 1986.

The economic downturn of the 1990s and the closure of the Mare Island Shipyard in 1996 brought the need to reorient the local economy. Activity in the downtown area generally continued to decline over the next two decades, but Vallejo's strategic location and the legacy of excellent transportation connections to the region provide a strong foundation on which to rebuild. Recent investments in the downtown and waterfront area, including development of the Vallejo Station inter-modal transit complex, support downtown revitalization and continue to recognize the waterfront as a critical asset for the community. Attraction and support of a now thriving population of artists and entrepreneurs in and around downtown and Mare Island has signaled an upsurgence in the economic and cultural identity of the city.

EXISTING LAND USE

Today, the urbanized area of Vallejo is predominantly residential in character, with single-family and multi-family development occupying 40 percent of the land within the city limit (see Chart PF-1). Commercial uses, including shopping centers, retail stores, hotels, and gas stations, account for approximately 8 percent of existing land uses; while industrial and manufacturing uses, concentrated primarily on Mare Island, make up nearly 5 percent of land in the city. Vacant and undeveloped land accounts for 6 percent of the total land area, with wetlands, parks, and natural open space comprising the balance.

CHART PF-1 Existing Land Use

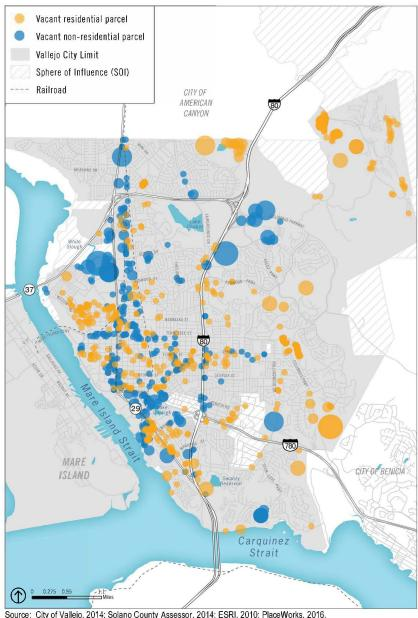


Source: Solano County Assessor, 2014.

Map PF-2 shows the general distribution of vacant residential and commercial properties (i.e. properties with no structures/improvements) in Vallejo, based on 2014 data from the Solano County Assessor. These properties are largely concentrated in the central and western parts of the city, near Sonoma Boulevard and the Downtown/Waterfront area. Many of these parcels are small, but collectively they represent an important opportunity for infill development in established parts of the city well-served by transportation and utility infrastructure.

The transfer of significant portions of Mare Island from U.S. Navy to City ownership has allowed the City to plan for orderly growth and conservation of the area in partnership with interested developers. Among these, the Lennar Corporation (through its Lennar Mare Island subsidiary) has taken the lead in preparing and

MAP PF-2 VACANT RESIDENTIAL AND COMMERCIAL PARCELS



marketing residential, commercial, industrial, and maritime properties. In combination with the organic changes in land uses occurring one property at a time in the Downtown/Waterfront and Mare Island districts, this holistic master planning has marked a new phase in the history and development of Vallejo.

The City of Vallejo owns several large properties downtown, on the waterfront, and on Mare Island, and new activity at these key locations can catalyze economic development and help strengthen sense of place and community identity. City-owned properties include the site of the former Pacific Gas & Electric (PG&E) Manufactured Gas plant on the southern waterfront between Curtola Parkway and the Ryder Street Wastewater Treatment Plant; the northern waterfront area at the western end of Tennessee Street south of the Mare Island Causeway; and North Mare Island east of Azuar Street between SR 37 and the Causeway.

THE GENERAL PLAN UPDATE PROCESS

In 2012, the Vallejo City Council initiated a robust public process to comprehensively update the General Plan and develop a renewed vision for the future of the city. A critical first step in the process was a community-wide effort to develop Guiding Principles. In the spring of 2014, a broad spectrum of community members contributed their energy and ideas either in person at one of four public workshops held in different locations around town, or via the City's online forum. Collaborating successfully with local community organizations, the City also took extra steps to include high school students, residents of South Vallejo, and members of local community groups in the conversation to make sure everyone had a voice in the process. This outreach resulted in the development of 19 Guiding Principles that were translated into goals for the General Plan Update and also served to guide development of the Sonoma Boulevard Specific Plan and the citywide zoning code update that were undertaken in parallel with the General Plan Update.

Guiding Principles

COMMUNITY AND PEOPLE

- 1. *Pride in Identity.* Vallejo takes pride in its identity, natural setting, and history. Its residents, businesses, and government value the City's maritime heritage, cultural diversity, neighborhoods, and thriving arts community—and their links to the region and the world.
- 2. *Strong Community Bonds*. Vallejo builds strong community bonds at the neighborhood level, with activities and recreational opportunities for youth, local festivals, and a strong culture of volunteering, positive role models, and leadership programs.
- 3. *Safe City.* Vallejo is a safe place for everyone. Residents and businesses in every neighborhood collaborate with each other and with responsive law enforcement to promote personal safety.
- 4. *Caring and Equitable Community.* Vallejo treats everyone with compassion, dignity, and fairness and supports stable, diverse neighborhoods. It is a caring community where everyone has access to services, jobs and housing and shares in the vitality and prosperity of the community.
- 5. *Collaborative Civic Engagement.* Vallejo identifies its challenges and takes constructive actions to address them. It is a place with strong, collaborative partnerships between government, residents, and local businesses and where challenges are addressed proactively, drawing on lessons learned from their own experience and from other communities.
- 6. *Active, Participatory Community.* Vallejo supports and depends on active community participation. Vallejo provides timely and understandable information on planning issues and projects, and community members participate directly in shaping plans and policies for the city's future.
- 7. *Healthy Community.* Vallejo promotes the health of its residents and recognizes the value of a proactive, preventative approach to health. All Vallejo neighborhoods have easy access to healthy food, including organic food and locally grown food from school and community gardens.

NATURE AND THE BUILT ENVIRONMENT

- 8. *Beautiful City.* Vallejo values and showcases the City's beauty, historic character, compatible architecture, abundant trees, and local ecology. Gateways into the community make positive, welcoming impressions, and Vallejo's pride is displayed on every block in the way people care for their homes, gardens, businesses, and neighborhoods.
- 9. *A Place People Want to Be.* Vallejo's vibrant downtown, attractive waterfront and open spaces, livable neighborhoods, and varied destinations draw people from the Bay Area and beyond. Vallejo is a place where people of all ages want to be, day and night—to live, work, shop, and recreate.
- 10. *Iconic Waterfront*. Vallejo treasures its waterfront as a centerpiece of the community, with a promenade, multi-use trails, natural open space, and access to water activities. It is a place for community gathering, exercising, socializing, shopping, dining out, and having fun.



Guiding Principles

- 11. *Environmental Stewardship*. Vallejo pursues and promotes environmental education; protects and manages its watersheds, wetlands, and wildlife habitats; and embraces businesses and industries that are sensitive to the environment. It is a community where environmental stewardship is an asset that attracts people and businesses.
- 12. *Sense of Place.* Vallejo values its special character and unique sense of place in its dramatic waterfront setting, varied topography, city-wide views, historic districts, maritime heritage, and favorable weather.

ECONOMY, EDUCATION, & TRAINING

- 13. *Good Jobs, Education, & Training.* Vallejo provides people with good jobs and its young people with job training and the education they need to succeed. Vallejo embraces innovations in education, and the city's excellent educational institutions and trade schools play a prominent role in its economic vitality and community life.
- 14. *Innovation, Entrepreneurship, & Successful Local Businesses.* Vallejo welcomes innovative businesses and fosters entrepreneurship. It is a community that capitalizes on new technologies, community assets, and local knowledge while helping local businesses to succeed.
- 15. *Economic Development Aligned with Natural Environment*. Vallejo values economic development and aligns well-designed projects with the protection and enhancement of environmental resources. It is a community where sustainable development is efficiently processed and provides broad benefits that serve community needs and enhance the quality of life.
- 16. *Stable, Strong, & Diverse Economy.* Vallejo is characterized by fiscal stability; a strong, diverse economy, including health care, education, and manufacturing; and efficient use of its lands and waterways. Vallejo's unique setting, community character, and favorable weather are major resources for economic expansion, including tourism and entertainment.

MOBILITY, TRANSPORTATION, & CONNECTIVITY

- 17. Regional Transportation Hub. Vallejo provides excellent and affordable connections to the surrounding region for people and goods. It is a regional transportation hub by rail, road, ferry, transit, bicycle, and on foot.
- 18. *River & Bay City.* Vallejo's waterways provide transportation and recreational opportunities and are recognized for their important role in the broader ecosystem.
- 19. *Interconnected, Mobile Community.* Vallejo is an interconnected, cohesive community from east to west and north to south, where traveling by foot, bicycle or transit is efficient, easy, safe, and fun. Vallejo offers a range of convenient, affordable, and eco-efficient mobility options for residents and visitors.



The City Council also appointed a 15-member General Plan Working Group (GPWG) to provide recommendations to City staff in creating a General Plan document responsive to neighborhood conditions and the aspirations of the community expressed in the Guiding Principles. With input from the GPWG, key opportunity areas were identified where development could expeditiously produce a significant positive impact on quality of life. These areas are generally locations that have not had the benefit of detailed planning efforts in the past, or where additional attention was needed to refine and update the community's vision. The General Plan both supports continued implementation of the specific and master plans (see Map PF-3) and offers complementary policies and actions for the additional opportunity areas, shown on Map PF-4.

Then in a series of community workshops and online activities held in February and March 2015, the community at large was invited to help develop a vision for each area

and the entire city in 2040. Again with the help of the GPWG, the broad range of ideas generated through that process was distilled into three distinct future scenarios, each of which described a different way that Vallejo could evolve over the coming 25 years.

Next, the future scenarios were presented to the community, together with an assessment of their impact on future economic and fiscal conditions, sustainability and public health, utilities and transportation infrastructure, and public services. In another series of workshops, online activities, and targeted outreach events held in September and October 2015, community members were asked to consider the future scenarios and help select the combination of components to include in a preferred future land use scenario to serve as the core of the General Plan Update. Refined with recommendations from the GPWG, the Economic Vitality Commission (EVC) and the Vallejo Planning Commission, and approved by City Council on March 1, 2016, the Preferred Scenario provided clear direction for the proposed General Plan land use map and the key planks in the policy framework of the Draft General Plan Update. The community vision is described in the following section. Community input received throughout the process informed the development of goals, policies, and actions in the General Plan Update, and the GPWG and EVC also made specific recommendations regarding revisions to the policy statements in the Draft Plan.

COMMUNITY VISION: RIVER AND BAY CITY

The vision for Vallejo in the planning horizon year 2040 is one anchored by a vibrant downtown and waterfront, which together are a focus of local life and a regional tourist attraction (see Map PF-3 City Elements). Strong job centers south of Downtown around Solano Avenue, on Mare Island, and along central Sonoma Boulevard north of Redwood Street provide good jobs for local residents and employees from the wider region. Thriving regional retail and entertainment attractions are located at the intersection of I-80 and SR 37. A network of mixed-use corridors links these key

destinations, supporting safe, livable residential neighborhoods. At some key locations along these corridors, "urban villages," with shops and services catering to the daily needs of residents, act as neighborhood focal points.

DOWNTOWN/WATERFRONT

Downtown/Central Waterfront

The General Plan envisions a vibrant downtown that is a destination for locals and visitors alike. A variety of new housing, including market rate condominiums, live/work units for creative professionals, and senior housing, contributes to downtown's charming character. Mixed-use development on Virginia, Georgia, and York Streets, including redevelopment of some surface parking lots, provides new housing, retail, and office space within easy walking distance to the Ferry Terminal and the Vallejo Transit Station. Larger parcels on York or Virginia Streets host a college campus or student union. The historic Empress Theater anchors the dynamic Downtown Arts and Entertainment District, celebrating local arts and culture. In general, buildings are three-to-six stories high, with restaurants, cafes, shops, and services at ground level and professional offices and housing located above. Workers, residents, and students activate the downtown area seven days a week, providing a critical mass to support a "cafe culture" and technology access, sparking innovation and entrepreneurship.

A series of linkages connect Downtown with the Waterfront, including the Maine Street extension, the existing Vallejo Station Paseo, the Georgia Street extension, and the anticipated Capitol Street extension. Together with enhanced street furnishings, these linkages facilitate pedestrian circulation and visual links between the Waterfront and Downtown.

The General Plan promotes transit-oriented uses around the bus and ferry terminals. Commercial development, such as office, retail, and visitor-serving uses, along Georgia Street adjacent to the parking structure on Santa Clara Street and across from the Vallejo Transit Center, brings commuters, tourists, and business visitors to the area and connects the Ferry Terminal with Downtown. Nearer the Waterfront, between Maine and Capitol Streets, a cluster of mixed-use residential and retail buildings connect the Waterfront with Downtown. Multi-family and condominium development group around public spaces, with retail and restaurant uses reinforcing the Waterfront and Downtown area for live, work, and play. Building heights stepping down closer to the Waterfront ensure that shoreline open spaces remain sunny and open.

The Southern Waterfront, west of Mare Island Way between Maine Street and Solano Street, features a mixed-use development with multi-family or student housing, a corporate campus, or an educational campus. Open space along the strait, including a boat launch, is a hallmark of any development on those sites.

Along the Water's Edge

The General Plan envisions a continuous pathway along the waterfront, or as close to the shoreline as feasible, that extends from Maritime Academy and the Zampa Bridge in South Vallejo through the Downtown/Waterfront District north to River Park and White Slough. It connects to Mare Island via the Causeway. The pathway offers connections to the waterfront and other open space amenities; opportunities for strolling, jogging, skating, and cycling; and pause points, with seating at scenic spots affording views of the water and beyond. The pathway also provides access to places for in-water, recreational activities and for commercial and recreational small craft, such as water taxis, canoes, and kayaks. As it continues through the Central Waterfront, the pathway connects a series of larger public green spaces with recreational amenities for families and children. The pathway is a part of a citywide comprehensive network of multi-use trails, as detailed in a future Bicycle and Pedestrian Master Plan.

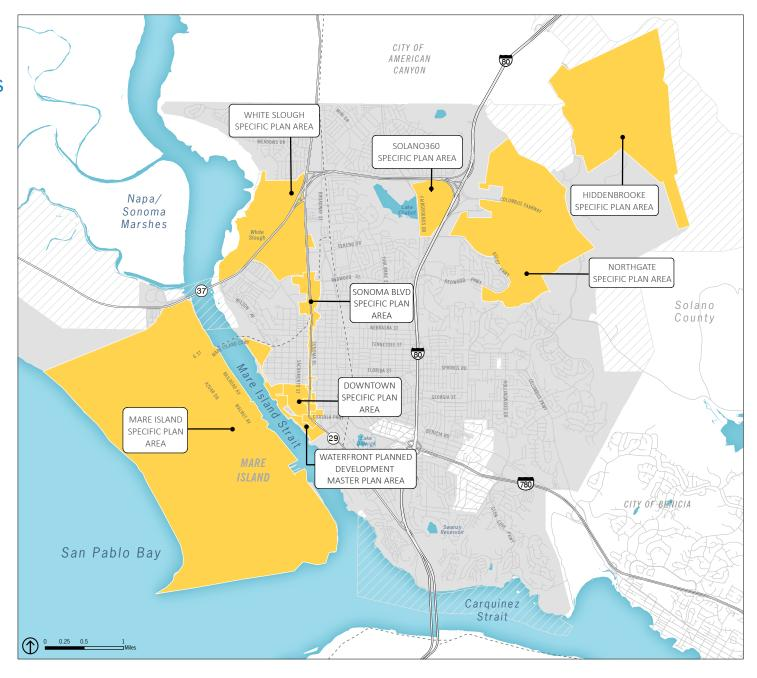
MAP PF-3 Specific Plan and Master Plan Areas

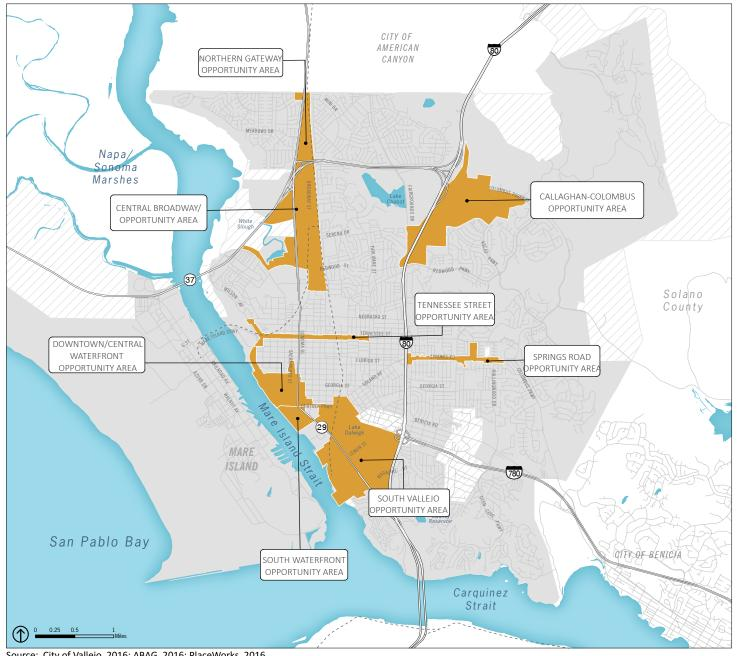
Specific Plan and Master Plan Area

---- Railroad

Sphere of Influence (SOI)

Vallejo City Limit





MAP PF-4 Opportunity Areas

Opportunity Area

Vallejo City Limit

Sphere of Influence (SOI)

---- Railroad

Source: City of Vallejo, 2016; ABAG, 2016; PlaceWorks, 2016.

In the Downtown/Waterfront District, Independence Park, south of the Ferry Terminal, has open space for kite flying and other informal activities, as well as picnic spaces for families, playscapes for children, and public art or monuments with interpretive signage highlighting the City's proud military and maritime history. Service Club Area (the green north of the Ferry Building) continues as an open space available for festivals, events, and informal play. In the Northern Waterfront south of the Mare Island causeway, open space areas along Harbor Way provide a setting for recreation and possibly music and entertainment, as well as a visual amenity with interpretive features for scenic recreation.

On the western side of Mare Strait, on Mare Island, a waterfront promenade extends from the Causeway north and south to the Historic Core Plaza and shipyard area. Southern and western portions of Mare Island offer an array of recreational opportunities, including a 188-acre Regional Park, a 26-acre Community Park, and an 18-hole golf course.

EMPLOYMENT CENTERS

South of Downtown

The General Plan seeks to strengthen the existing employment cluster south of Curtola near Lake Dalwigk and in the area adjacent to Downtown Vallejo. New commercial and light industrial uses complement existing businesses and facilitate a transition to fewer heavy industrial uses over time, bringing activities that are more compatible with residences to the north and south. Along the waterfront, existing industrial uses with long-term leases could become commercial/light industry, subject to property changes prior to the expiration of the existing leasehold, which could include a range of uses from research and development facilities and light manufacturing to hotels and tourist attractions, including a pathway along the waterfront.

Mare Island

The General Plan continues implementation of the Mare Island Specific Plan and the redevelopment of the historic shipyard as a multi-use community with a balance of industrial, office, commercial, residential, educational, recreation, cultural, and open space uses, meeting the needs of future generations. North Mare Island north of G Street is a major employment center, home to industrial, light industrial, office/ R&D, retail, and warehousing uses. Mare Island between North Mare Island and the Historic Core is also a major employment center, with office, research and development, light industrial, warehouse, retail commercial, educational/civic, and residential uses, including a compact, pedestrian-oriented Town Center and adaptive reuse of existing buildings. The Historic Core, generally located between Kansas Street and Tisdale Avenue, is a visitor-oriented mixed-use area that celebrates Mare Island's history through reuse of some of its most historic and attractive buildings. The presence of these buildings along the waterfront provides opportunity for public gatherings, festivals, museum and interpretive activities, historic ships, restaurants, and other visitor-oriented uses in the setting of a working waterfront. Mare Island south of the Historic Core is a major employment center with industrial, light industrial, warehouse, office/R&D, educational (such as Touro University), and retail commercial uses, including the largest buildings on Mare Island, dry docks, and maritime infrastructure.

Sonoma-Broadway

The General Plan encourages commercial/office development along Sonoma Boulevard between Redwood Street and SR 37, with some light industrial uses accommodated both east and west of the corridor north of White Slough. Infill development complements the existing retail uses along the corridor and takes advantage of the regional connectivity provided by Sonoma Boulevard (SR 29). In the Broadway Street corridor between Redwood Street and Sereno Drive, new mixed-use commercial and residential development complements existing major employers, including Kaiser Permanente and Soltrans. An enhanced Sereno Transit Center provides easy access for commuters to this employment center. North of Sereno Drive along the Broadway corridor, the General Plan encourages commercial/office development and some light industrial uses.

RESIDENTIAL NEIGHBORHOODS

The General Plan preserves and enhances the basic land use pattern of Vallejo's residential neighborhoods. Primarily single-family neighborhoods, such as those found most often on the east side of the city, continue to be predominantly single-family detached homes. Central neighborhoods in the more historic parts of the city remain largely characterized by single-family homes; however, the General Plan acknowledges and supports the current mix of housing types, which include converted duplexes and fourplexes, as well as some smaller-scale apartment buildings compatible with the traditional residential neighborhood character of the area.

On Mare Island, two residential villages, with approximately 1,200 residential units, provide a range of housing types, including high-density townhomes and condominiums, medium-density detached homes, and low-density duplexes and detached homes, in addition to civic, park, and open space areas.

In the White Slough area, mixed-use residential development fronting the west side of Sonoma Boulevard and Redwood Street, south of White Slough, complements existing development in the area and completes the neighborhood corridor connection along Sacramento Street and Redwood Street from the Terrace Park neighborhood to Sonoma Boulevard. Closer to White Slough, clustered townhomes provide residents with scenic views and open space for children to play.

CORRIDORS AND URBAN VILLAGES

The General Plan fosters a network of mixed-use corridors connecting Vallejo's neighborhoods with key destinations around town, including the Downtown/ Waterfront area and the employment districts. Infill development along the corridors intensify development and create neighborhood "main streets," with shops, services, and housing for local residents. The corridors include Springs Road between I-80 and Rollingwood Avenue; Solano Avenue between I-80 and Curtola Parkway; Tennessee Street west of I-80; Tuolumne Street between Tennessee Street and Curtola Parkway; Broadway Street from SR 37 to Tennessee Street; and Sacramento Street from Redwood Street to SR 37. An additional corridor includes Sonoma Boulevard between Curtola Parkway and Redwood Street, with improvements implemented by the Sonoma Boulevard Specific Plan.

The corridors run within a half-mile of some of the most densely populated neighborhoods in the city, putting local residents within easy walking and bicycling distance. This development pattern helps to create walkable, livable neighborhoods where people do not have to drive if they do not want to. Each of the neighborhood corridors is a "complete street," with wide sidewalks, street furniture and trees, bicycle lanes, crosswalks, and bus turnouts to make it easy, safe, and enjoyable for all modes of transportation.

At key intersections and at other locations along the corridors, such as the intersection of Sereno Drive and Broadway Street, or the intersection of Springs Road and Oakwood Avenue, mixed-use urban villages with shops and services catering to the daily needs of residents act as neighborhood focal points. Other potential urban villages include Mini Drive and Sonoma Boulevard; Lemon Street and Sonoma Boulevard; and Magazine Street and Sonoma Boulevard.

GATEWAY AREAS

North Gateway Area

Located at the northern end of Sonoma Boulevard north of SR 37, near the border with American Canyon, the General Plan envisions marguee development to announce arrival in Vallejo. In the large triangular area between Sonoma Boulevard and Broadway Street north of SR 37, new commercial-office and/or residential development, such as a corporate campus, hotel, or higher-density residential development, complements existing retail development. At Sonoma Boulevard and Mini Drive, a mixed-use retail/commercial development, accommodating a possible regional bus/bus-rapid station, includes shops and restaurants catering to local residents, transit users, and visitors on route to and from Napa Valley.

I-80/SR 37 Gateway Area

The General Plan supports, enhances, and helps connect several of Vallejo's key regional attractions-the retail center at Gateway Plaza, Six Flags Discovery Kingdom, and Solano County Fairgrounds—with new commercial and residential development.

The General Plan maintains regional retail and entertainment uses in the thriving Gateway Plaza. A mix of uses east of the plaza supports growth of the existing Solano Community College and helps transition from regional mall to the existing residential neighborhoods. North of Columbus Parkway and west of Ascot Parkway, low-rise, welldesigned commercial development, such as retail, office, or hotel, appropriate to the natural beauty of the surrounding hills, complements the regional destinations across the street. The new mixed-use development in the area helps support more frequent transit connections with Downtown Vallejo and other parts of the city.

Attractive commercial-office development on the western portion of the Cooke site, between Turner Parkway and Rotary Way, is visible from the freeway and, together with other development on both sides of the freeway further north, strengthens the sense of place at this important regional destination in Vallejo. On the eastern portion of the Cooke site, residential development acknowledges the site's natural features, allowing for a mix of housing types that transition to the surrounding single-family neighborhoods. On the western side of the freeway, attractive multi-family housing development on vacant and underutilized parcels also contributes to a sense of place. Together, commercial-office and residential development in this area of the city brings more patrons to the planned restaurant, retail, and entertainment uses on the fairgrounds site, supporting the vision described in the Solano360 Specific Plan.

South Gateway Area/South Vallejo

The campus of California State University Maritime Academy (Cal Maritime) sits at the southern gateway to Vallejo. The General Plan supports the continued expansion of the campus at this location and encourages residential development along Sonoma Boulevard from the campus to McLane Street, with mixed-use urban villages providing shops and services for local residents at the Magazine Street and Lemon Street intersections. The General Plan supports community gardens and smaller-scale urban farms in this area, where local residents can grow fresh, healthy food for their families. A completed San Francisco Bay Trail helps connect Cal Maritime and nearby with key destinations in Vallejo.

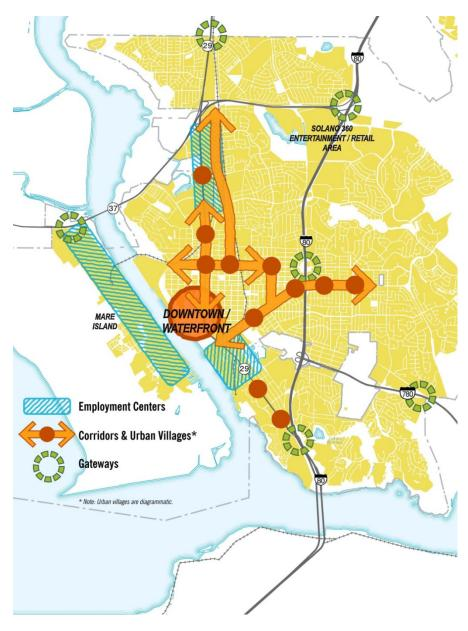
FROM VISION TO LAND USE MAP

Described above, the community's vision is the basis for the City's official land use map (see Map PF-6). The Land Use Map is the backbone of the General Plan, guiding future growth, change, and preservation to achieve the community's vision of Vallejo as a river and bay city with the waterfront as showpiece, downtown as the cultural and commercial heart of the community, and a string of urban villages along pleasant and convenient corridors that connect the city.

The Land Use Map respects and capitalizes on the physical city structure elements shown in Map PF-5 that help define the character of Vallejo, including residential neighborhoods, employment centers, districts, gateways to the community, and the network of neighborhood corridors that connects the city. It also offers a variety of opportunities for to reinforce the roles of these community land use pillars, such as by adding shopping and employment near housing-rich areas and preserving and expanding housing in close proximity to commercial areas.

- Residential neighborhoods form the basic fabric of the community. These are areas of the city characterized primarily by housing, parks, and community facilities. Neighborhood boundaries are based on the historic development pattern, subdivision boundaries, and local tradition. Each neighborhood in Vallejo has its own distinct character, defined by the buildings, streets, and public places, as well as by the people who live there. The older residential neighborhoods closest to downtown, typically built before 1940, tend to have a more walkable grid street pattern with a broader mix of housing types and some small storefronts occupied by local businesses. Newer residential neighborhoods outside the historic core tend to have more auto-oriented, curvilinear street patterns with detached, single family homes.
- Employment centers are areas of the city with significant concentrations of businesses and jobs. They tend to be well-served by public transit and transportation infrastructure, providing employees with a range of commute options. While the primary focus of activity in these areas is employment, they also provide public open spaces, plus cafes and daily services catering to the lunchtime and after-work needs of employees:
 - o South of Downtown Expand the already successful employment between Sonoma Boulevard and Curtola Parkway.

MAP PF-5 CITY ELEMENTS



- o Mare Island Add to the growing mix of industrial, office, and retail uses, as called for in the Mare Island Specific Plan.
- o Sonoma-Broadway Complement major medical and transportation enterprises with support services.
- **Districts** are vibrant mixed-use centers, oriented to a street or pedestrian network and having an identifiable character, that act as major focal points of the community, offering an array of choices for living, working, playing and shopping. They are dynamic destinations with amenities that draw local residents from throughout Vallejo and visitors from the wider region:
 - o Solano 360 Combines destination entertainment with regional and local shopping and a complete neighborhood.
 - o North Gateway Provides a focal point for local and regional retail at the entrance to wine country.
 - o Mare Island Offers a range of opportunities to live work, shop, and play in close proximity.
- **Corridors** are areas that connect all of the elements of the city's structure and tie the community together. They pass through the residential neighborhoods, linking residents to key destinations around town. The corridors should provide safe, convenient connections for transit, bicycling, and walking, and provide opportunities for a range of housing options. Corridors also function as local destinations for nearby residents, serving as neighborhood "main streets" in the city's urban villages, where people run errands, hold festivals, and meet friends and neighbors. Commercial uses tend to be concentrated near key intersections in the urban villages, which themselves are smaller-scale mixed use districts that serve as focal points for community activity.
- Urban Villages are located on mixed-use corridors and are walkable, bicyclefriendly, transit-oriented, mixed-use settings with shops and services catering to

- the daily needs of residents. Urban villages support transit use, incorporate civic spaces and facilities, and act as centers of community life and neighborhood focal points.
- Gateways are entry points into Vallejo located along major regional thoroughfares. They heighten sense of place and announce arrival into the community through building design and placement and site features such as landscaping, plazas, art, and signage. One such gateway includes I-80 at Tennessee Street, which provides direct access to Mare Island.

LAND USE DESIGNATIONS

The land use designations translate the elements of city structure into a detailed map that expresses the community's vision for future conservation and development on public and private land in Vallejo through the year 2040. Each designation includes standards for density or intensity of use. Residential densities are expressed in terms of dwelling units per acre.

Building intensities for non-residential uses are expressed in terms of floor area ratio (FAR), which is the ratio of gross building floor area (excluding areas designated for parking, etc.) to net lot area, both expressed in square feet (see Figure PF-2). FAR does not regulate building placement or form, only the spatial relationship between building size and lot size. In the designations below, FAR represents an expectation of the overall intensity of future development. The maximums assigned to the land use designations below do not constitute entitlements, nor are property owners or developers guaranteed that an individual project, when tested against the General Plan's policies, will be able or permitted to achieve these maximums.

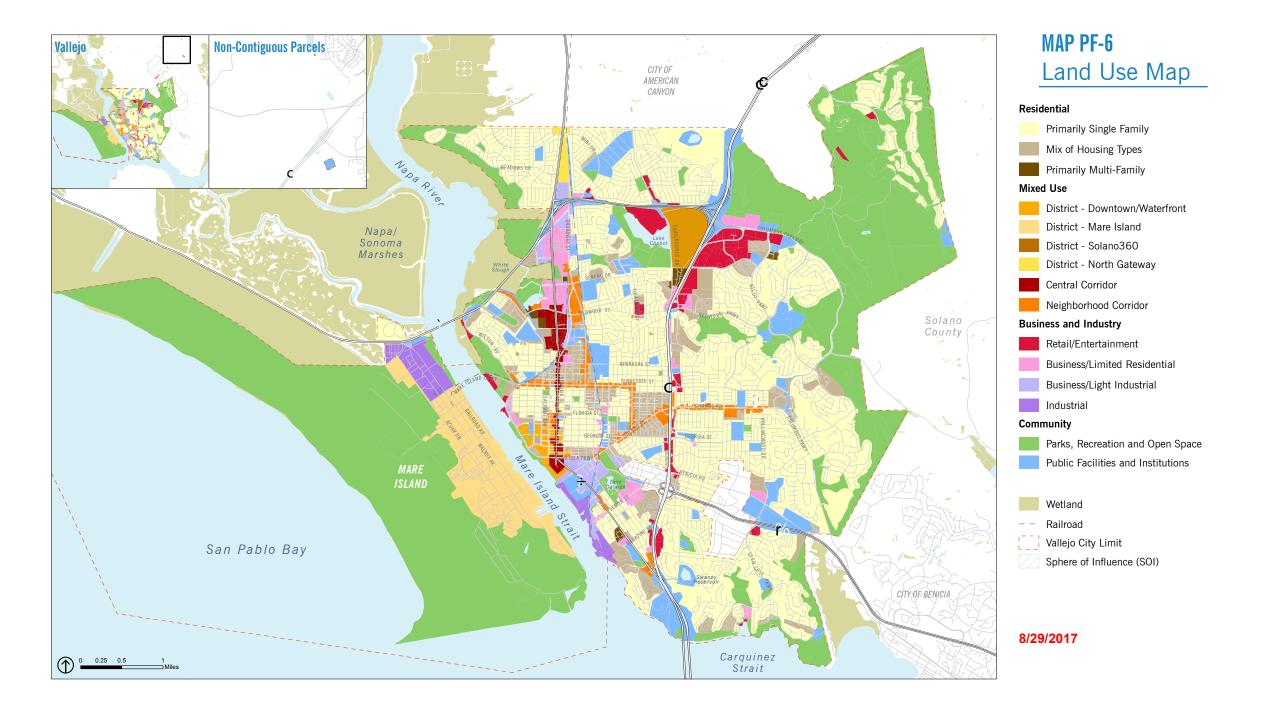


FIGURE PF-2 FLOOR AREA RATIO









FLOOR AREA RATIO

Possible configurations for Floor Area Ratio, which describes how large buildings can be compared to property

Residential

Primarily Single-Family (R-SF). The R-SF designation applies to residential neighborhoods primarily characterized by detached single-family homes, although some older areas also have attached dwellings and small stores. Dwellings typically have front and rear yards, as well as side setbacks. Permitted land uses include singlefamily homes, in some instances duplexes, triplexes, fourplexes, and small commercial spaces, and public facilities such as schools, religious institutions, parks, and other community facilities appropriate within a residential neighborhood. The maximum permitted residential density in the R-SF designation is nine dwelling units per acre;

however, in single-family areas where accessory dwelling units are allowed, maximum permitted residential density is 12 dwelling units per acre.

Mix of Housing Types/Medium Density (R-MH). The R-MH designation applies to residential neighborhoods largely characterized either by 1) single-family homes but with a mix of other housing types, including duplexes, triplexes, fourplexes, some smaller scale apartment buildings, and small commercial spaces; or 2) primarily singleuse, multi-family developments with common outdoor spaces. The residential neighborhoods with single-family and other housing types are typically located in the central and more historic parts of Vallejo. Dwellings typically have front and rear yards, as well as side setbacks. Zero side lots (zero lot lines) may be appropriate where they can be visually integrated into the existing neighborhood context. Permitted land uses include single-family homes; in some instances duplexes, triplexes, fourplexes, smaller scale apartment buildings, and small commercial spaces; and public facilities such as schools, religious institutions, parks, and other community facilities appropriate within a residential neighborhood. For primarily single-use, multi-family development, the R-MH designation applies to residential areas primarily characterized by parcels and buildings containing multiple residences, sometimes on several floors, and, in some instances, small commercial spaces. They are similar in character to those permitted in Primarily Multi-Family (R-MF), but with a lower residential density. The maximum permitted residential density in the R-MH designation is 25 dwelling units per acre.

Primarily Multi-Family (R-MF). The R-MF designation applies to residential areas primarily characterized by parcels and buildings containing multiple residences, sometimes on several floors, and in some instances small commercial spaces. These multi-family developments tend to have common outdoor spaces but may also have individual yards for dwelling units. They may have common exterior entrances with covered or indoor hallways, or residences may have individual exterior entrances. The maximum permitted residential density in the R-MF designation is 40 dwelling units per acre.

Mixed Use

District - Downtown/Waterfront (D-D/W). The D-D/W designation applies to the downtown area, consistent with the Downtown Specific Plan; the adjacent Central Waterfront, subject to the Waterfront Planned Development Master Plan; and the Southern Waterfront. It is intended to promote a vibrant, pedestrian-oriented place that seamlessly integrates downtown with the waterfront. Layering compatible land uses and public amenities, together at various scales and intensities, the D-D/W designation allows for multiple functions within the same building or adjacent to one another in the same general vicinity to foster a mix of uses that encourages people to live, work, play, and shop in close proximity. The D-D/W designation is also intended to create a vibrant destination for people from other parts of the city and the region. The maximum permitted FAR in the D-D/W designation is 6.0, with a minimum residential density of 30 dwelling units per acre up to 90 dwelling units per acre.

District - Mare Island (D-MI). The D-MI designation applies only to the portion of Mare Island subject to the Development Agreement with Lennar Mare Island, LLC. This designation is intended to facilitate implementation of the Mare Island Specific Plan, which seeks to revitalize this historic area of Vallejo and foster a vibrant civilian employment center alongside a balanced new residential neighborhood, subject to the Development Agreement previously executed. Land use density is set by the Specific Plan, with non-residential FAR determined on a project-specific basis.

District - Solano 360 (D-360). The D-360 designation applies only to the 149-acre County-owned fairgrounds property located in Vallejo. It is intended to facilitate implementation of the Solano360 Specific Plan and foster creation of an iconic, regionserving public entertainment destination with private mixed-use development. Land use density and non-residential FAR for new Entertainment-Mixed Uses set by the Specific Plan.

District - North Gateway (D-NG). The D-NG designation applies to the northern portion of the area north of SR 37 between Sonoma Boulevard and Broadway Street, a highly-visible area that serves as a gateway to Napa Valley from SR 37 (heading north) and to Vallejo from American Canyon (heading south). It is intended to foster an integrated, pedestrian-oriented place with a mix of uses, such as retail, dining, entertainment, and lodging, that cater to both motorists passing through and surrounding neighborhoods. It also incorporates higher-density residential development that supports nearby services and activates the area. The maximum permitted FAR in the D-NG designation is 2.0, with a minimum residential density of 30 dwelling units per acre up to 50 dwelling units per acre.

Central Corridor (CC). The CC designation applies only to the Sonoma Boulevard Specific Plan Area. The designation is intended to facilitate implementation of the Sonoma Boulevard Specific Plan and encourage the transformation of the corridor into an economically vibrant, visually attractive, functional, mixed-use, human-scaled, complete street, inclusive of Urban Villages. The Specific Plan identifies individual building types for different locations, instead of residential density or non-residential FAR. The maximum permitted FAR in the CC designation is 3.0. The residential density permitted is between 18 and 50 dwelling units per acre.

Neighborhood Corridor (NC). The NC designation is intended to promote pedestrian-oriented neighborhood "main streets" with an emphasis on shops and services catering to the daily needs of local residents, particularly at mixed-use Urban Villages. Permitted uses in the NC designation include multi-family developments, retail, personal, and automotive services, professional offices, community facilities, and other uses conducted primarily inside buildings and compatible with an eclectic neighborhood-oriented mixed-use environment. The maximum permitted FAR in the NC designation is 2.0, with minimum residential density of 18 dwelling units per acre up to 30 dwelling units per acre.

Business and Industry

Retail/Entertainment (RE). The RE designation provides for general retail, services, and entertainment for local residents as well as consumers and visitors from the wider region. Permitted land uses include shopping centers, auto sales, amusement parks, hotels, restaurants, service stations, marine-related operations, offices, general retail, personal and business services, and similar commercial uses. The maximum permitted FAR in the RE designation is 1.5.

Business/Limited Residential (B/LR). The B/LR designation is intended to facilitate high quality employment-based businesses, including professional office; health care and life sciences; research and development; production, distribution, and repair (PDR); and light industrial, manufacturing, and similar uses conducted primarily inside of buildings. A mix of lot sizes is encouraged to accommodate small businesses as well as larger campus-style uses. Restaurants, retail stores, automotive services, personal and business services, hotels, and recreational facilities that cater to the needs of businesses, employees, and residents of the surrounding area are accommodated in the B/LR designation. Residential-only or mixed-use projects containing a residential component are also accommodated, providing that findings of compatibility can be made. The maximum permitted FAR in the B/LR designation is 2.0, with minimum residential density of 25 dwelling units per acre up to 50 dwelling units per acre.

Business/Light Industrial (B/LI). The B/LI designation is intended to facilitate light industrial activities, including light manufacturing, warehousing and logistics; assembly; automotive service and maintenance, including auto body and painting operations; research and development; and production, distribution and repair (PDR) uses. Some light industrial and similar uses may include exterior storage areas. Professional office uses can also be accommodated in this designation. Secondary and accessory uses such as banks, cafes, printers, and office supply stores to serve the needs of

employees and businesses are also encouraged. The maximum permitted FAR in the BLI designation is 2.5.

Industrial (I). The I designation is intended to facilitate industrial activities, including general industrial, heavy industrial, and manufacturing uses. This designation includes uses that may potentially generate more noise, hazards and truck traffic than do light industrial uses. Uses in this designation may also utilize rail and ships to transport materials and manufactured goods. Some industrial uses may require exterior storage areas. The maximum permitted FAR in the I designation is 2.0.

Community

Parks, Recreation, and Open Space (P-OS). The P-OS designation applies to lands intended for recreational use and/or natural resource preservation. Parks, playgrounds, active and passive recreational facilities, golf courses, marinas, passive uses, such as trails, for conservation and natural resource protection, and other similar uses are permitted in the P-OS designation. There is no maximum permitted FAR in the P-OS designation.



Public Facilities and Institutions (PF). The PF designation encompasses facilities serving the good of the community, including fire and police stations; government buildings; health and social service clinics; hospitals; libraries; schools; educational institutions; and transit stations, as well as churches, community centers and community-serving recreational facilities. In some cases, it includes excess public rights-of-way. Assisted living facilities and neighborhood-oriented retail are conditional uses in this designation requiring permits. Co-location of multiple public facilities on a single site is encouraged where it will increase access to community services while offering cost savings and other benefits to community service providers. The maximum permitted FAR in the PF designation is from 0.1 to 1.0, determined on a case-by-case basis in consideration of the neighborhood context.

GENERAL PLAN AND THE DEVELOPMENT CODE

The General Plan land use designations anticipate and accommodate both conventional and form-based zoning districts to govern improvements to property. Conventional zoning tends to favor a particular land use, and accordingly applies within Residential; Business and Industry; and Community designations. Mixed Use areas, including older Residential areas, are generally better suited to form-based zoning, which emphasizes the placement and design of buildings, as opposed to land use, and therefore tends to be more applicable in more urbanized areas.

Table PF-1 describes the overall relationship between the General Plan and the Zoning Code, referred to as the Development Code. Table PF-2 describes prevalent development patterns in Vallejo and associated zoning approaches-either conventional or form-based.

TABLE PF-1 General Plan Relationship to Development Code

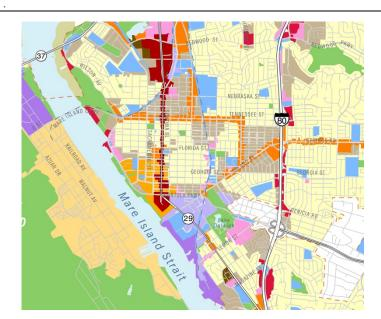
The General Plan establishes a broad vision and framework for land use in Vallejo, and provides policies and actions to manage development through 2040. The Development Code (previously titled Zoning Code) implements the Plan with specific standards that regulate development today. The two must be internally consistent. The functions of these two planning tools are presented below.

General Plan

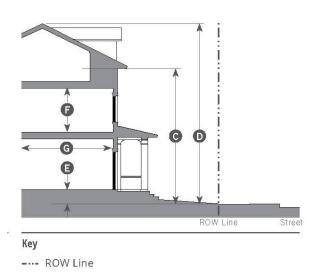
- Identifies the community's land use, circulation, environmental, economic, and social goals and policies as they relate to the future growth and development.
- Defines and locates general land use throughout the city.
- Describes the intent and direction of Vallejo's growth.
- Informs citizens, developers, decision-makers, and other cities and counties of the City's Vision that guides development and provides a basis for decision making in Vallejo.
- Provides citizens with an opportunity to participate in the planning process.

Development Code (Previously titled Zoning Code)

- Specifies permitted and conditionally permitted uses within the zoning districts.
- Establishes development standards for land use throughout the city.
- Regulates density (dwelling units per acre) and intensity (floor area ratio) of development.
- Specifies standards for site design including open space, building orientation, massing, setbacks and relationship to the street and adjacent properties, and parking requirements.
- Provides incentives for affordable housing, transit-oriented development and other types of development.



Source: Map PF-6, General Plan Land Use Map



Source: Vallejo Development Code, 2016.

TABLE PF-2 Development Pattern and Corresponding Development Code

Neighborhoods in Vallejo include those developed with a traditional street-grid pattern, such as Downtown and its surroundings, as well as other areas that reflect a curvilinear pattern, such as eastern Vallejo. The City's Development Code incorporates both Form-Based and Conventional zoning districts and regulations that accommodate both types of land use patterns.

Traditional Development Pattern (Form-Based Zoning)

- Applies to mixed-use districts or neighborhoods characterized by a compact, pedestrian-oriented street pattern and a variety of complementary uses, housing types, and civic spaces, often built at higher densities. This pattern is typically found in districts or neighborhoods built pre-World War II. In these areas, the form and character of development is emphasized rather than land use by applying a Form-Based Code (FBC).
- Characteristics of a traditional development pattern include:
- Parks, schools, civic buildings, and commercial establishments located within walking distance
- Residences with narrower front setbacks, front porches, and detached rear garages or alleyloaded parking.
- Network of streets and paths suitable for pedestrians, bicyclists, and vehicles.
- Narrower streets with crosswalks, streetscaping, and other traffic-calming measures.
- In-scale development that fits the local context.
- Buildings oriented to the street with parking behind.

Central Valleio



Suburban Development Pattern (Conventional Zoning)

- Applies to auto-oriented districts or neighborhoods with relatively low densities. Typically built post-World War II, they are characterized by dispersed, auto-orientated projects with similar uses or housing types. In these areas, land use is emphasized rather than the form and character of development by applying a Conventional Development Code.
- Characteristics of a suburban development pattern include:
- Parks, schools, civic buildings, and commercial establishments located within driving distance of homes rather than by foot.
- Residences with large front setbacks and attached garages which often dominate the streetscape.
- Network of streets and paths more suitable for automobiles rather than pedestrians or bicvclists.
- Wider streets with fewer crosswalks, minimal streetscaping, and fewer traffic-calming measures.
- Buildings not oriented to the street and with parking in the front.

Northeast Vallejo





- **Goal CP-1: Healthy Community:** Promote the health of all Vallejoans.
- Goal CP-2: Safe City: Protect personal safety in Vallejo's neighborhoods and public spaces.
- **Goal CP-3: Strong Community Bonds:** Build strong connections between residents, businesses, community groups, and City officials.
- **G0al CP-4: Active, Participatory Community:** Encourage the active participation of residents and local businesses in civic life.
- **Goal CP-5: Caring, Equitable Community:** Promote a culture of compassion, dignity, and fairness that celebrates Vallejo's diversity.

COMMUNITY AND PEOPLE

A community starts with its people. They need to be healthy, safe, and engaged for the community to thrive. This chapter addresses a range of issues related to community well-being and includes strategies for strengthening bonds between community members. Community bonds are the foundation for positive change. When people are connecting with one another and making choices to improve their lives and their community, it builds a sense of belonging that enhances the overall health and livability of the community. The focus of this chapter is on fostering a climate of collaboration and opportunities for collective impact. It is organized around five key goals that represent the priorities of Vallejoans: Healthy Community; Safe City; Strong Community Bonds; Active Participatory Community; and Caring, Equitable Community.

Community well-being is also addressed in other chapters of the plan. Factors affecting well-being such as access to natural open space, quality of the built environment, and land use compatibility are addressed in Chapter 4, Nature and Built Environment. Economic vitality, education, training, and employment are addressed in Chapter 5, Economy, Education, and Training. Active transportation and roadway safety are addressed in Chapter 6, Mobility, Transportation, and Connectivity. Where policies and actions in other chapters in the plan have co-benefits that will help achieve the goals of this chapter, connections with those chapters are highlighted and cross-referenced.





DEMOGRAPHIC PROFILE

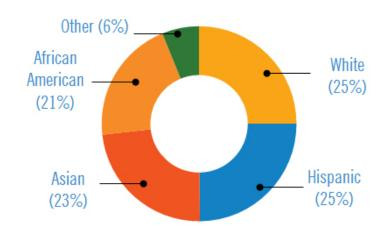
Vallejo is a culturally and ethnically diverse community. Nearly one in three residents was born outside of the US, and the population has a nearly equal share of Hispanic, White, African American, and Asian (largely Filipino) residents, as shown in Chart CP-1. As noted in Table CP-1 and Chart CP-2, Vallejo also has a growing young adult population, with the proportion of residents between the ages of 18 and 35 increasing much faster than the Bay Area as a whole since 2000, and the level of educational attainment, while lower than the Bay Area average, is improving. These factors represent strengths on which to build. With lower household incomes than households in the County and region, a challenge for community building in Vallejo will be to empower all community members so that they can share more equally in regional prosperity in the future.

TABLE CP-1 Age Distribution: Vallejo and the San Francisco Bay Area, 2000-2015

	Vallejo (2000)	Vallejo (2015)	% Change (2000-2015)	Bay Area (2000)	Bay Area (2015)	% Change (2000-2015)
Under 18	32,219	25,207	-22%	1,601,858	1,159,120	-28%
18-34	26,357	28,902	10%	1,716,092	1,772,361	3%
35-44	18,625	14,271	-23%	1,172,570	1,079,923	-8%
45-54	17,066	16,666	-2%	964,638	1,081,236	12%
55-64	9,378	17,831	90%	571,095	925,629	62%
65 +	13,115	16,118	23%	757,507	996,149	32%
Total	116,760	118,995		6,783,760	7,014,423	

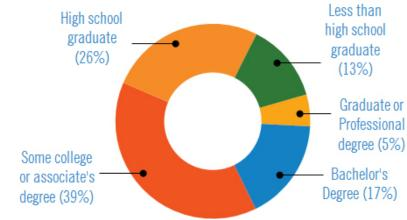
Source: U.S. Census Bureau, U.S. Census 2000; 2011-2015 American Community Survey 5-Year Estimates.

CHART CP-1 VALLEJO'S ETHNIC COMPOSITION



Source: U.S. Census Bureau, 2011-2015 American Community Survey 5-Year Estimates.

CHART CP-2 Educational Attainment in Vallejo



Source: U.S. Census Bureau, 2011-2015 American Community Survey 5-Year Estimates.

GOALS, POLICIES, AND ACTIONS

GOAL CP-1

Healthy Community: Promote the health of all Vallejoans.

Vallejo is committed to being a healthy community. In 2011, the City Council adopted a resolution advocating and supporting the Healthy Eating and Active Living (HEAL) Cities Campaign, joining a growing group of California communities choosing to address the relationship of the built environment and related matters to community health; and identified the General Plan as a primary vehicle to promote the well-being of all Vallejoans.

Health issues in Vallejo center on heart disease, cancer, stroke, asthma, diabetes, mental health, and substance abuse. Unintentional injury (including motor vehicle collisions and pedestrian injuries) and crime present other health concerns. For many of these causes, there are disparities based on location within Vallejo and associated social factors, especially income. In several pockets of the city, about one out of four residents survives below the federal poverty line. Residents In these neighborhoods are also more likely to be disabled and lack adequate health insurance.

While genetics, healthcare, and lifestyle choices affect health, so can land use patterns, transportation infrastructure, access to open space, economic success, and a variety of other factors, which in turn are guided and supported by the City and other partners, such as the Greater Vallejo Recreation District (GVRD), the Solano Public Health, and local educational providers. The wide variety of programs supportive of public health, and their success, can be expanded through continued and enhanced communitywide collaboration with the Greater Vallejo Recreation District, Solano Public Health, other government agencies, foundations, non-profits, community groups, educational institutions, and the business and faith-based communities.

HEALTHY EATING

Nutrition influences the incidence of obesity, diabetes, and a variety of other diseases, as well as school achievement and quality of life generally. General plans can affect the eating habitats of a community by ensuring that all parts of the city are served by healthy retail food sources and promoting programs that support healthy eating. Fortunately, Vallejo can build on an extensive network of healthy eating advocates involved with farmers markets, community gardens, food banks, nutrition education, and other resources.

POLICY CP-1.1

Retail Food Sources. Strive to ensure that all households in Vallejo have easy access to retail sources of affordable healthy food, including organic options, such as fullservice grocery stores, ethnic food markets, produce markets, and convenience stores.

Action CP-1.1A

Work with Solano Public Health, universities, and other partners to identify areas of Vallejo that lack affordable healthy food retail options, using retail food indices and the United States Department of Agriculture (USDA) "food desert" designation, and including maps that illustrate factors such as concentration of fast food restaurants and convenience food outlets, areas that lack affordable healthy food, areas with limited transportation options, and areas of poverty.

		Action CP-1.1F	Work with Solano Public Health and other partners to continue and expand the ability to use the Electronic Benefit Transfer (EBT) program at farmers' markets and other sources of healthy food.
		POLICY CP-1.2	Locally Grown Food. Collaborate with community partners to support and expand Vallejo's community gardens, Community Supported Agriculture (CSA) programs, and urban agriculture.
The second second		Action CP-1.2A	Work with community garden programs, Vallejo City Unified School District (VCUSD), Solano Community College, residents,
Action CP-1.1B	Update City regulations and explore incentives to attract a full service grocery store to South Vallejo and to any other identified "food deserts."		and other local advocates, to establish a network of community gardens as sources of fresh produce, education, and social cohesion.
Action CP-1.1C	In collaboration with Solano Public Health and other partners, consider a program to encourage markets to stock fresh produce and other healthy foods.	Action CP-1.2B	Work with GVRD, residents, colleges and universities, Solano Public Health, and other community partners to identify community garden opportunities in parks or appropriate properties and on City-owned property.
Action CP-1.1D	Consider updating City regulations to limit the number of fast		properties and on eary owned property.
	food outlets and mobile vendors serving primarily unhealthy food near schools and parks and in areas with existing fast food outlets.	Action CP-1.2C	Consider leasing publicly owned, non-contaminated vacant land for agricultural use, and work with partners such as colleges and universities to identify potential sites.
Action CP-1.1E	Work with Soltrans to improve bus service to food shopping; and with Soltrans or other partners to establish a shuttle	Action CP-1.2D	Develop City regulations that encourage urban agriculture and farm stands, as appropriate.
	program for seniors and other community members who may not drive.	Action CP-1.2E	Publicize and promote the availability of food grown in Vallejo.

POLICY CP-1.3	Healthy Eating Programs. Complement access to healthy food with programs to promote healthier eating.	POLICY CP-1.4	Active Recreation Facilities. Ensure all Vallejo residents are served by convenient and safe active recreation facilities that meet the needs of all ages, abilities, and
Action CP-1.3A	Work with schools, Solano Public Health, local hospitals, community health professionals and organizations active in		interest groups.
	urban farming, such as Loma Vista Farms, to develop a public education program highlighting the benefits of a whole foods, plant-based diet.	Action CP-1.4A	Include active recreation opportunities for a range of ages and interests as considerations in planning and projects for the central waterfront and shoreline areas.
Action CP-1.3B	Explore programs with the VCUSD, Solano Public Health, community garden groups, and other advocates to provide healthy foods in schools and other public institutions.	Action CP-1.4B	Assess on an on-going basis the safety of existing recreational facilities in Vallejo by mapping crime in areas near existing facilities and identify measures to increase safety.
Action CP-1.3C	Provide information on State and federal programs such as SNAP (Supplemental Nutrition Assistance Program), WIC (Women, Infants, and Children), and school lunch programs at farmers markets and other community events.	Action CP-1.4C	Explore opportunities for providing access to safe places for recreational in-water activities, such as boating, kayaking, paddle boarding, and swimming.
Action CP-1.3D	Work with Solano Public Health to enlist restaurants in the CalFresh Restaurant Meals Program.	Action CP-1.4D	Support GVRD and the Florence Douglas Senior Center in exploring the need for a multi-generational center that will provide opportunities for education, physical exercise, and other active living programs.

ACTIVE LIVING

Active living, a way of life that integrates physical activity into daily routines through community design, is critical to health. Of the many dimensions to active living, recreation and transportation are key to healthier lifestyles, and they require safe and well-maintained places for the community to gather and travel. The benefits of a community designed to promote active living include enhanced pedestrian safety, especially for seniors and youth. In Vallejo, GVRD offers numerous programs to support active living, including recreation programs and parkland.

Action CP-1.4E

Promote community "ownership" of active recreation facilities by establishing programs that encourage local residents and neighborhood organizations to "adopt," protect, and maintain parks, open spaces, and trails.

¹ Active Living Network Brochure, http://www.activeliving.org/files/aln_brochure_final.pdf.

POLICY CP-1.5	Active Recreation Programming. Support and expand active recreation programs in Vallejo.	Action CP-1.6C	Encourage school siting decisions that take safe walking and bicycling access into account.
Action CP-1.5A	Support the GVRD, residents, and community partners to assess the need for recreation facilities, programs, and services and develop a strategy for addressing those needs.	Action CP-1.6D	Develop guidelines for public and private projects that promote safe, convenient, and attractive bike and pedestrian facilities, including amenities to enhance bike and pedestrian activity, such as bicycle racks, lockers, street trees, public art, and street
Action CP-1.5B	Work with local community groups and Solano Public Health to initiate walking, hiking, cycling, and other recreation clubs and		furniture.
	activities to increase participation, safety, and social cohesion.	Action CP-1.6E	Seek resources to increase police presence in and around bike and walking paths and pedestrian areas, through means such
POLICY CP-1.6	Active Transportation Network. Promote the health benefits of walking and bicycling by providing a		as reintroducing bike patrols by the Vallejo Police Department and re-establishing police substations in key areas.
	convenient and safe network of bicycle paths and routes, sidewalks, pedestrian paths, and trails, including connections with major destinations such as civic	Action CP-1.6F	Work with neighborhood watch groups to improve safety for bicyclists and pedestrians and to increase the use of active transportation.
	facilities, educational institutions, employment centers, shopping, and recreation areas.	Action CP-1.6G	Develop a "safe routes for seniors" program in collaboration with seniors' organizations.
Action CP-1.6A	Identify problem locations in Vallejo regarding pedestrian/auto and bicycle/auto collisions, identify measures (e.g., traffic	URBAN GREENI	NG AND COMMUNITY HEALTH
	calming, improved street lighting) to reduce collisions, and		ed relationship between well-designed urban green space and

There is a recognized relationship between well-designed urban green space and physical and mental health. The most livable cities have important urban green spaces that offer opportunities for formal and informal recreation as well as benefits for public health and the environment. Collaboration will be fundamental to successful urban greening in Vallejo, including cooperation with the Greater Vallejo Recreation District (GVRD), Solano Resource Conservation District and other planning, implementing, and funding partners.

measures.

(STA).

develop a prioritized program for implementing identified

collaboration with the VCUSD, Vallejo Police Department,

Solano Public Health, and Solano Transportation Authority

Support and expand Vallejo's Safe Routes to Schools program in

Action CP-1.6B

POLICY CP-1.7 Green Space. Promote community physical and mental health through provision and preservation of the urban forest, natural areas, and "green" infrastructure (i.e. best practices water management). Seek funding to develop and implement an Urban Greening Action CP-1.7A Plan that identifies needs, opportunities, projects, and potential funding, in collaboration with community partners. Action CP-1.7B Regularly maintain the health of City street trees. Support efforts by stewardship agencies to preserve wetland Action CP-1.7C and open space areas. Work with partners, including Solano Public Health, universities, Action CP-1.7D and other groups to develop and maintain maps that illustrate access to green spaces within Vallejo neighborhoods. Continue to implement green infrastructure practices that draw Action CP-1.7E upon natural processes to address storm water drainage and flood control and potentially add to Vallejo's network of green

providers, the City, and community organizations will be critical to promoting community health by addressing intertwined social factors.

POLICY CP-1.8

Strong Schools, Engaged Students and Families. Support efforts by schools to reduce the dropout rate in recognition that education is a predictor of health.

Action CP-1.8A

Support the VCUSD, Solano Community College, other community partners, and parents helping keep students in and graduate from school.



SOCIAL FACTORS AFFECTING HEALTH

spaces.

The connections between a host of social factors, such as education and employment, and individual well-being are well established, and the strengthening of such factors is an important theme throughout the General Plan. One cornerstone of a healthy community is youth that successfully complete and even enjoy secondary education. Recognizing and growing partnerships between educators, employers, social service

TOBACCO AND ALCOHOL

Tobacco use and alcohol abuse can have significant effects on the community, well beyond the harm they can cause directly to users. Reasonably controlling the effects and availability of these potentially harmful substances can greatly improve the quality of life citywide through policies and actions to reduce exposure to second-hand smoke and third-hand smoke (residual nicotine and other chemicals left on indoor surfaces reacting with common indoor air pollutants) and regulate tobacco and alcohol sales.

•	of a strong network of existing partners working on tobacco and ers, including Solano Public Health and non-profits in the
POLICY CP-1.9	Secondhand Smoke. Limit exposure to secondhand smoke, including from electronic smoking devices.
Action CP-1.9A	Work with GVRD and Solano Public Health to expand the City's existing ordinance prohibiting smoking in its parks to: 1) include electronic smoking devices; and 2) apply it to transit stops and other public outdoor spaces.
Action CP-1.9B	Work with Solano Public Health and other community partners to consider adopting an ordinance regulating smoking in new and existing multi-family units.
POLICY CP-1.10	Tobacco Sales and Children. Protect children by restricting the location of tobacco sales.
Action CP-1.10A	Amend City regulations to require use permit review to consider the potential negative impacts of uses proposing to sell tobacco in proximity to schools and other youth-serving facilities, and in areas with existing tobacco retailers.
Action CP-1.10B	Consider establishing an annual fee on tobacco retailers to fund a regular monitoring program to increase compliance with tobacco related laws.
POLICY CP-1.11	Responsible Alcohol Sales. Promote responsible alcohol sales through regulation and education.

Action CP-1.11A	Consider establishing an annual fee on alcohol retailers to func a regular monitoring program to increase compliance with alcohol sale laws.
Action CP-1.11B	Continue to support responsible beverage service training through the California Department of Alcoholic Beverage Control.
Action CP-1.11C	Consider amending City regulations to limit the number and density of convenience stores selling alcohol, including those within close proximity to one another and to schools and other youth-serving facilities.

HEALTHY ENVIRONMENT

As basic and critical as they are to healthy living, clean water and air are not guaranteed in any community. Improving air and water quality requires constant vigilance, significant expenditures, and often changes in behavior, especially as the impacts of human activities become more pervasive. A healthy environment is especially important, when we consider that climate change impacts tend to disproportionately affect more vulnerable populations such as the elderly and already ill populations. Higher temperatures, wildfires and droughts often increase air contaminants and related respiratory diseases.

POLICY CP-1.12	Clean Air. Protect the community from harmful levels of air pollution.	POLICY CP-1.13	Clean Water. Provide a safe, adequate water supply citywide.
Action CP-1.12A	Convert the City fleet of street sweepers and other large-scale equipment from fossil fuel to alternative fuel types, and work with service providers to convert refuse and recycling trucks to alternative fuels, in conformance with Bay Area Air Quality Management District (BAAQMD) requirements for fleets.	Action CP-1.13A	Periodically assess the need to repair or replace aging water supply infrastructure, and incorporate upgrades and improvements into the Capital Improvement Program as needed.
Action CP-1.12B	Update City regulations to set BAAQMD-recommended limits for	Action CP-1.13B	Develop a plan to upgrade and finance water infrastructure improvements.
	particulate emissions from construction, demolition, debris hauling, and utility maintenance.	Action CP-1.13C	Maintain a water rate structure that adequately funds water infrastructure maintenance and replacement projects as
Action CP-1.12C	Provide information regarding advances in air-quality protection measures to schools, homeowners, and operators of "sensitive	A 11 - 60 - 1-0	required by federal, State, and local regulations.
A diag CD 1 12D	receptors" such as senior and child care facilities.	Action CP-1.13D	Continue to provide information on water conservation best practices to residents and businesses in Vallejo.
Action CP-1.12D	Periodically review and update City regulations to comply with changes in State law and BAAQMD Guidelines pertaining to coal or wood-burning devices.	Action CP-1.13E	Support the efforts of federal, State, regional, and local agencies to clean up impaired water bodies in Vallejo.
Action CP-1.12E	Periodically review the Building Code for consistency with the latest California Green Building Standards Code, and assess the need for updates to require new construction and remodels to employ best practices and materials to reduce emissions, both	POLICY CP-1.14	Healthy Economic Development. Consider healthy community criteria and environmental health standards in efforts to attract new businesses to Vallejo.
	during and after construction.	Action CP-1.14A	Consider developing and adopting a "healthy development checklist" to evaluate potential new development under
Action CP-1.12F	Update City regulations to prohibit grading operations when wind speeds (as instantaneous gusts) exceed 25 miles per hour, or require the use of water trucks to wet soil.		appropriate criteria, which might include exposure to harmful levels of air pollution, effects on the noise environment, relationship to the active transportation network and the safety of that network, and effects on social cohesion.

POLICY CP-1.15 Water Quality. Maintain and improve water quality in a way that provides public and environmental health benefits.

> Require new development to incorporate site design, source control, and treatment measures to keep pollutants out of stormwater during construction and operational phases, consistent with City of Vallejo Municipal Ordinance.

Encourage new development to incorporate low impact development (LID) strategies, such as rain gardens, filter strips, swales, and other natural drainage strategies, to the greatest extent feasible, in order to reduce stormwater runoff levels, improve infiltration to replenish groundwater sources, reduce localized flooding, and reduce pollutants close to their source.

Consult with appropriate regional, State, and federal agencies to monitor water quality and address local sources of groundwater and soil contamination, including possible underground storage tanks, septic tanks, and industrial uses, as necessary, to achieve State and federal water quality standards.

Require new development to connect to the Vallejo Sanitation and Flood Control District sewer system for treatment of wastewater rather than septic systems, which are not allowed.

GOAL CP-2

Safe City: Protect personal safety in Vallejo's neighborhoods and public spaces. 33

Public safety and emergency response are top priorities in Vallejo. The City provides law enforcement, fire protection, and emergency medical services to all areas of Vallejo and to the incorporated Solano County enclaves. The location of public safety facilities is shown on Map CP-1.

LAW ENFORCEMENT AND CRIME PREVENTION

The Vallejo Police Department (VPD) provides professional law enforcement services that enhance, protect, and promote the quality of life for local residents, businesses and visitors. VPD is committed to community policing and works in partnership with more than 200 active Neighborhood Watch groups, providing public information and training services to support citizen participation in crime prevention.

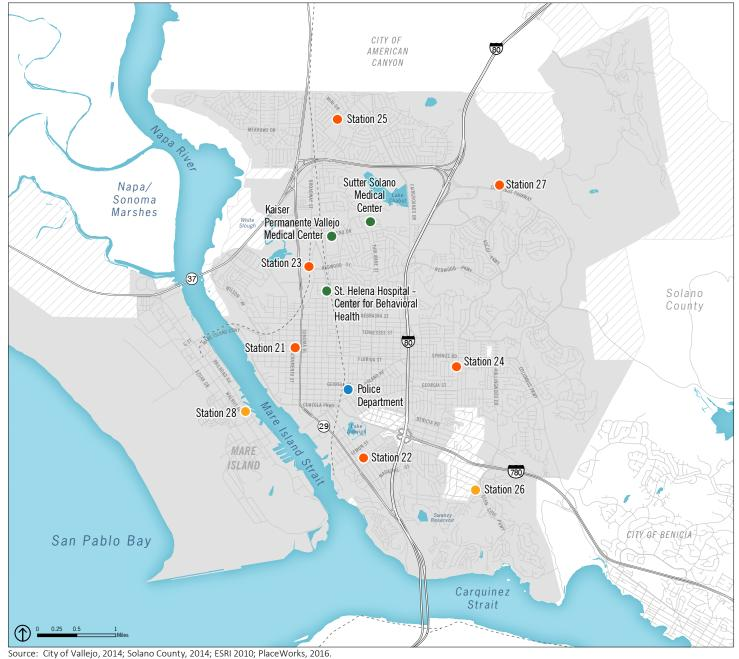
Crime rates in Vallejo have at times exceeded Bay Area and California averages, with property crimes such as burglary, larceny, and robbery accounting for the majority of occurrences. To fight crime and improve public safety, VPD is increasingly making use of technology, with a computer-aided dispatch and records management system that allows rapid access to crime data, as well digital cameras and automated license plate readers in patrol cars. VPD has also successfully used special tactical initiatives to target

Action CP-1.15A

Action CP-1.15B

Action CP-1.15C

Action CP-1.15D



MAP CP-1 **Public Safety Facilities**

- Police Station
- Fire Station
- Closed Fire Station
- Hospital
- Vallejo City Limit
- Sphere of Influence (SOI)
- ---- Railroad

high crime areas. As Vallejo grows in the coming years, the challenge will be to remain alert and responsive to changes that influence crime prevention efforts.

Design of the built environment can also help prevent crime, reduce the fear of crime, and improve the quality of life in urban areas. Research has shown that the most effective deterrent to criminal activity is the risk of being caught, and design of public spaces that places more eyes on the street and limits access points can create safer environments. Strategies for Crime Prevention Through Environmental Design (CPTED) include locating windows to overlook sidewalks and parking lots, increasing pedestrian and bicycle traffic, and selectively installing fencing, landscaping, or lighting to control access. Well-maintained buildings and grounds also signal alert, active owners and can deter criminal activity.

POLICY CP-2.1	Police Services. Provide responsive, efficient, and
	effective police services that promote a high level of
	public safety.
Action CP-2.1A	Maintain community engagement initiatives and strengther

Maintain community engagement initiatives and strengthen
partnerships with community members and neighborhood
groups to combat crime, improve public safety, and facilitate
communication reaardina law enforcement needs.

Action CP-2.1B	Use crime statistics and other data to establish priorities and
	guide crime prevention and response programs.

Continue to leverage and expand the use of technology to Action CP-2.1C enhance efficiency and effectiveness of law enforcement and promote officer and community safety.



Action CP-2.1D Work towards a geographic policing model while continuing to develop and implement tactical initiatives to fight crime and improve public safety.

Action CP-2.1F

Action CP-2.1F

Periodically review response capabilities to determine potential need for additional law enforcement facilities, equipment, or personnel, and identify specific geographic areas requiring expanded services.

> Address the need for a new public safety facility site and building to replace the aging Police Department Facility through a feasibility study and seek out funding opportunities. Identify a suitable location centrally located within easy access to major thoroughfares and freeways.

POLICY CP-2.2 Safer Urban Design. Improve public safety and reduce demand for police service through project design enhancements in new development and public spaces. Continue to include the Police Department in the review of Action CP-2.2A major new development plans and projects, particularly those related tobacco and alcohol establishments, to ensure that projects are designed and operated in a manner that minimizes the potential for criminal activity and maximizes the potential for responsive police services. Action CP-2.2B Using CPTED principles, update City regulations to incorporate requirements for design of multi-family residences and public spaces that deter criminal activity in neighborhoods, streets, and public areas and promote opportunities for natural surveillance. Work with the GVRD to improve and maintain park facilities as Action CP-2.2C safe places for community gathering. Action CP-2.2D Work with GVRD and VCUSD to establish standards for site layout, lighting, and signage to deter criminal activity in and

FIRE PROTECTION

Overall, the risk of fire in Vallejo is typical of that in other primarily suburban California communities. Vallejo is comprised predominantly of low-density residential development, and the risk of structural fire associated with this building type is considered moderate. In areas of the city with higher concentrations of higher-density residential, commercial and industrial structures, taller buildings, and older structures, the risk of structural fire is higher. These areas are generally concentrated in the vicinity

around parks, schools, and recreation sites.

of Stations 21, 23, and 24 (see Map CP-1), and on Mare Island where some of the buildings of the former Naval Shipyard complex are at higher risk due to their age and condition. In general, Vallejo has experienced a relatively low level of fire loss, primarily as a result of newer construction, compliance with current fire and building codes, and early fire response.

The Vallejo Fire Department (VFD) currently meets response time goals in much of the city, where incidents are generally clustered in proximity to higher call-volume fire stations. Current staffing and equipment levels are able to provide an adequate number of firefighters for smaller fires and common medical or rescue situations, but resources can become strained when there are simultaneous calls for service. When major incidents occur, VFD must deploy all its resources and depend on mutual aid agreements with neighboring jurisdictions. In outlying areas of the city, steep terrain and a winding street network make maintaining response time goals more challenging. Mutual aid agreements help ensure adequate response times in the outlying areas.

VFD offers Community Emergency Response Team (CERT) training to residents and members of the business community to increase disaster awareness and emergency response capability. VFD also operates a volunteer fire cadet program for young people aged 15-21, providing mentoring and skills to local youth, and has taken some initial steps toward establishing a Reserve Firefighter Program, designed to give on-thejob experience to individuals seeking to become career firefighters while augmenting engine company personnel.

POLICY CP-2.3

Fire Prevention and Response Services. Ensure the provision of fire prevention and emergency response services that minimize fire risks and protect life and property.

Periodically review response times to gauge the need for Action CP-2.3A additional VFD facilities, equipment, and personnel, and identify specific geographic areas of the city that may not be adequately served. Action CP-2.3B Expand training programs for local residents and business owners. Establish a VFD volunteer/reserve firefighter program. Action CP-2.3C Continue to maintain mutual aid agreements that allow for Action CP-2.3D supplemental aid from other police and fire departments in the event of emergencies. Action CP-2.3F Work with property owners and public agencies to ensure that plant growth is managed to minimize fire danger.

GOAL CP-3

Strong Community Bonds: Build strong connections between residents, businesses, community groups, and City officials. 33

Building bonds between community members requires comfortable places to meet and meaningful activities to do together. Relationships grow from the everyday interactions we have with our neighbors – at school picking up the kids, relaxing in the park, taking a class, or enjoying a street fair. These relationships also help create a sense of belonging and enhance the quality of life in the community.

SCHOOLS AND LEARNING

Good schools are the building blocks of a vibrant, healthy community. With good schools, a community becomes a great place to raise a family, and a good education system not only attracts new residents but also encourages young people to stay in the community as they start their own families. Good schools can drive economic development, as businesses are attracted to communities with good schools where their employees will want to raise families.

A school can also be the center of community life, not just for families with children, but for everyone. State regulations governing the siting of new schools encourage locations within walking distance of homes and adjacent to parks, playgrounds, and sports facilities. This easy accessibility makes school sites excellent for co-locating a variety of other facilities as well, including post offices, and healthcare and social services. Some design concepts locate classrooms near or even inside senior centers and nursing homes so that children and seniors share time, spaces, and activities. Be yond mere cost savings, this concept has produced remarkable results, including lower medication levels for seniors and improved reading skills for children.

Colleges and universities, and libraries can also play an important role in the life of the community. Aside from the direct contributions they make to the local economy as large employers, post-secondary educational institutions can provide critical workforce development and training through partnerships with local businesses and community groups. In addition, libraries offer numerous educational programming for preschool to adults, including English as a Second Language (ESL) and other literacy programs.



Publicly funded primary and secondary education in Vallejo is provided by the Vallejo City Unified School District (VCUSD). Additionally, there are a number of private, predominantly parochial schools that offer primary and secondary education in the community. Post-secondary education in Vallejo is offered at the California State University Maritime Academy, Solano Community College, and Touro University. Local educational institutions are important partners for community building in Vallejo. In addition, the Solano County Library (SCL) provides a robust literacy program and maintains two branch locations in Vallejo. Finally, alliances such as the Vallejo Education and Business Alliance (VEBA) are working to improve student success.

POLICY CP-3.1 High Quality Education. Foster high quality schools that enhance civic pride.

Continue to support and participate in forums for cross-sector Action CP-3.1A coordination on continuously improving education and student success, such as the VEBA and SCL.

Engage public, private, and non-profit stakeholders, including Action CP-3.1B the SCL, in developing and implementing a "cradle-to-career" strategy for Vallejo.

Collaborate with VCUSD to address issues such as facility Action CP-3.1C upgrades, classroom capacity, truancy, graduation rates, and school violence.

Action CP-3.1D Work with charter schools, private schools, parochial schools, and preschools to assess needs for a range of high-quality educational opportunities in the community.

Neighborhood Focal Points. Promote school facilities **POLICY CP-3.2** that serve as neighborhood focal points where residents and families come together.

Work with VCUSD, private schools, public agencies, and Action CP-3.2A community service providers to identify opportunities to colocate community facilities with schools, so that multiple services may be delivered from a single location.

Support local arts groups, VCUSD, GVRD, and community Action CP-3.2B organizations in developing and delivering art and cultural educational offerings and activities for the entire community.

Update City regulations to allow co-location of classrooms near Action CP-3.2C or even inside senior centers, assisted living facilities, and nursing homes.

POLICY CP-3.3 Lifelong Learning. Promote lifelong learning opportunities throughout the community for Vallejoans

of all ages and abilities.

Work with community organizations and the SCL to establish a Action CP-3.3A

> language resource center to provide services such as English language learning programs for non-native speakers, interpretation, and translation services, and assistance in

accessing community services and programs.

Support the SCL and community groups in efforts to increase Action CP-3.3B

community access to library resources, such as small free

libraries.

Work with the SCL and community groups to support publicly Action CP-3.3C

> accessible computers, internet service, and technology training assistance at locations around Vallejo that benefit the greatest

number of people.

PARKS AS GATHERING PLACES

Public parks provide space for gathering and recreation throughout the community. Opportunities for exercise and social activities, such as dog-walking, are free and particularly valuable for children and seniors. Beyond this, public parks are places where people interact and build bonds—parents meet as their kids play, and kids make new friends. Parks can also be a rallying place for the community, where people come together on a range of projects, from picking up trash, to planting flowers, to building play structures, and even to raising funds for new amenities. In addition to community building, urban parks can contribute to youth development through programming that supports leadership and workforce training. For example, participants in a Youth Garden program learn such skills as beekeeping, rose maintenance, and low-flow watering. As they become proficient, the teenagers are promoted to help supervise or teach in the classes.

Vallejo residents have access to an abundance of parks and open space within the greater Vallejo region, as described in the Natural and Built Environment (NBE) chapter of this Plan. Parks and open space located within the city limit are generally operated by The Greater Vallejo Recreation District (GVRD) on land either owned by the City or by the GVRD, an independent special services district supported by local property tax revenues. Additionally, there is some parkland on Mare Island and along the waterfront owned by the City. The location of Vallejo parks and schools is shown on Map CP-2.

Vallejo parks are classified as follows, based on size and the type of recreational use offered:

- Mini Parks small, limited use sites generally less than 1 acre in size. Located in more densely built areas, they vary from small greens, with open grass areas, children's playgrounds, or small picnic spaces, to small squares and plazas.
- Neighborhood Parks mid-sized parks intended to serve nearby residents living within a 1/2-mile radius. They are primarily designed for informal, unsupervised recreational activities and typically feature facilities such as children's playgrounds, picnic areas, pathways, open grass areas for passive use, outdoor basketball courts, and non-lighted, multi-use ball fields. Neighborhood parks generally range from 4 to 10 acres in size, although GVRD operates several smaller neighborhood parks.
- Community Parks larger facilities intended to serve residents living within a 1- to 2-mile radius. They are generally between 10 and 70 acres in size and designed with a sports field or similar facility that provides active and structured recreation opportunities as the central focus, although they can also provide opportunities for passive recreation. Community parks attract people from a wider geographic area than neighborhood or mini parks and require ancillary facilities such as parking,

lighted sports fields, and restrooms. A community park can also function as a neighborhood park for nearby residential areas.

- Special Use Parks facilities designed for specialized recreational activities. In Vallejo, these include the Wardlaw Skate/BMX Park and Children's Wonderland.
- Linear Parks open space or landscape features such as creek corridors, canals, trail alignments, and abandoned railroad rights-of-way. They link community facilities and provide passive recreational opportunities such as walking, jogging, and bicycling. They typically feature trails, landscaped or natural areas, viewpoints, and seating areas. Neighborhood park facilities may be incorporated when space is available.
- Natural Open Space large, undeveloped properties left primarily in their natural state with recreation as a secondary use. This type of park often includes wetlands, steep hillsides, stream and creek corridors, and environmentally sensitive lands containing wildlife habitat or unique and/or endangered plant species. Typically managed by a governmental agency, natural open space may or may not offer full public access.

The City has adopted a standard of 4.25 acres of parkland per 1,000 residents for planning purposes and requires developers to provide parkland or pay impact fees of equivalent value when new homes are approved. Table CP-2 shows an inventory of Vallejo parks, together with existing acreage. With 921.17 acres of parks and open space within the city limit, Vallejo is meeting its parkland standard.

The distribution of parkland throughout the community is relatively balanced. As shown on Map CP-3, most residents live within a half-mile walk of a park or school facility. GVRD has identified underserved neighborhoods and will pursue park development to address those needs as funding is available in the future. Community engagement and partnership is key to achieving the vision of this Plan; the following

policies and actions focus on enhancing Vallejo's parks and recreational amenities and increasing use by the community.

POLICY CP-3.4

Parks. Plan for and provide parkland and facilities to support Vallejo's recreational needs.

Action CP-3.4A

Maintain a standard of 4.25 acres of parkland per thousand residents and continue to require that new residential development make a fair share contribution to future parks development.

Action CP-3.4B

Work with GVRD, VSFCD, and other community partners to identify potential sites for new parks, playgrounds, recreation centers, sports fields, skate parks, and other recreational facilities in underserved areas as well as in areas where population growth is anticipated. Collaborate to explore funding mechanisms for acquisition and maintenance of new parks and facilities.



MAP CP-2 Parks and Schools



Parks

Schools

Planned Parks

Vallejo City Limit

Mini Parks (<1 Acre)

- 1. Coventry Way 2. Crescent Park
- 3. Garthe Estates
- 4. Glen Cove Marina
- 5. Knights Circle
- 6. Martin Luther King Jr. Unity Plaza
- 7. Reflections Park

Neighborhood Parks (approx. 4-10 Acres) 51. High Glen

- 8 Alden Park
- 9. Bennington Park
- 10. Beverly Hills Park
- 11. Borges Ranch Park
- 12. Carquinez Park
- 13. Castlewood Park
- 14. Chapel Park
- 15. City Park
- 16. Crest Ranch
- 17. Delta Meadows Park
- 18. Fairmont Park 19 Glen Cove Park
- 20. Grant Mahoney Park
- 21. Henry Ranch Park
- 22. Hiddenbrooke Park
- 23. Highlands Park
- 24. North Valleio Park
- 25. Northgate Neighborhood Park
- 26. Richardson Park
- 27. Service Club Park
- 28. Setterquist Park
- 29. Sheveland Park
- 30. Terrace Park
- 31. Washington Park
- 32. Wilson Park

Community Parks (approx. 10-70 Acres)

- 33. Blue Rock Springs Park
- 34. Dan Foley Park
- 35. Glen Cove Nature Area
- 36. Hanns Memorial Park
- 37. Independence Park
- 38. Lake Dalwigk Park
- 39. Wardlaw Park

Special Use Parks

- 40. Amador Tennis Park
- 41. Children's Wonderland
- 42. McIntyre Ranch
- 43 Wardlaw Skate/BMX Park

Linear Parks

44. Blue Rock Springs Trail

Sphere of Influence (SOI)

---- Railroad

Natural Open Space

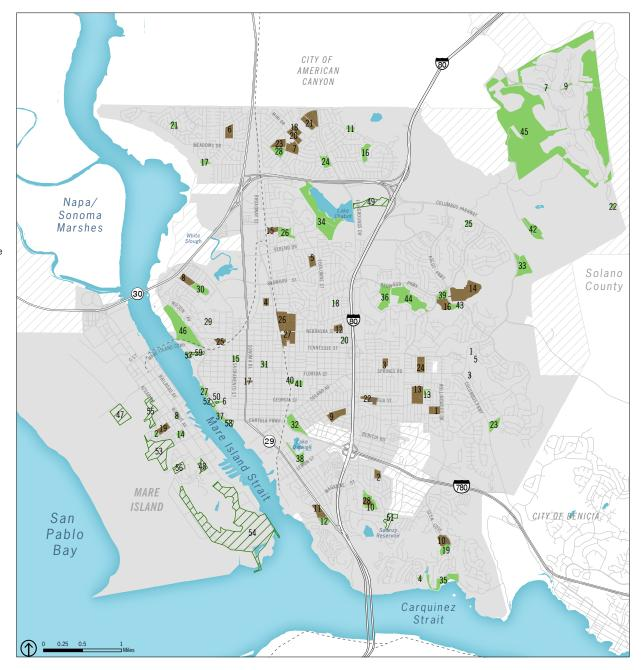
- 45. Hiddenbrooke Open Space
- 46. River Park

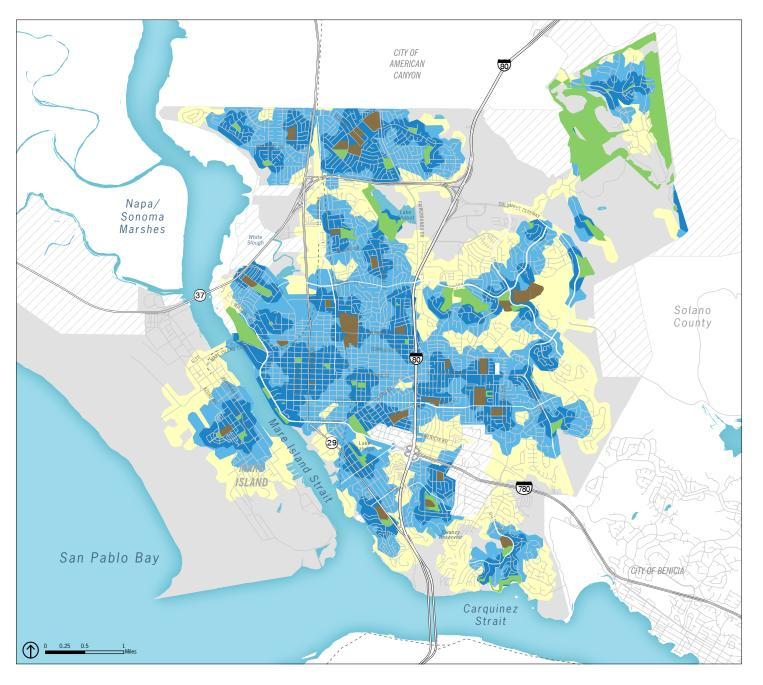
Planned Parks

- 47. City Park Mare Island
- 48. Club Drive Park
- 49. Creek Park
- 50. Festival Green
- 52. Independence Park Expansion
- 53. Mare Island Community Park
- 54. Mare Island Shoreline Heritage Preserve
- 55. Morton Field
- 56. Parade Grounds
- 57 Promenade Park
- 58. Southern Waterfront
- 59. Wetland Park

Schools

- 1. Annie Pennycook Elementary
- 2. Beverly Hills Elementary
- 3. Cave Language Academy
- 4. Caliber Charter School (Planned)
- 5. Cooper Elementary
- 6. Dan Mini Elementary
- 7. Elsa Widenmann Elementary
- 8. Federal Terrace Elementary
- 9. Franklin Middle School
- 10. Glen Cove Elementary
- 11. Grace Patterson Elementary
- 12. Highland Elementary
- 13. Hogan Middle School
- 14. Jesse M. Bethel High School
- 15. John Finney High School/Peoples (Continuation School)
- 16. Joseph H. Wardlaw Elementary
- 17. Lincoln Elementary School
- 18. Loma Vista Environmental Science Academy
- 19. Mare Island Health & Fitness Academy
- 20. Mare Island Technological
- Academy 21. Solano Middle School
- 22. Steffan Manor Elementary
- 23. Vallejo Adult Transition/Everest
- 24. Vallejo Charter School
- 25. Vallejo Education Academy
- 26. Vallejo High School
- 27. Vallejo High School/ Independent Study Academy
- 28. Valleio Regional Education Center





MAP CP-3 Parkland Access

Parks

Schools

Within 0.25 Mile of Park/School

Within 0.5 Mile of Park/School

Within 1 Mile of Park/School

---- Railroad

Vallejo City Limit

Sphere of Influence (SOI)

Park access is generated using a walkable street and sidewalk network.

Park Name	Size (Acres)	Amenities	Operated By
Mini Parks (App. <1 A	cre)		
Coventry Way	.25	Walking path, park benches	City of Vallejo
Crescent Park	1.96	Benches, trash receptacles, landscaping and irrigation	City of Vallejo
Garthe Estates	.75	Play structure, basketball hoop, walking path	City of Vallejo
Glen Cove Marina	.75	Walking trail, benches	City of Vallejo
Knights Circle	.25	Walking path, park benches	City of Vallejo
Martin Luther King Jr. Unity Plaza	.6	Benches	City of Vallejo
Reflections	1.5	Walking trails, gazebo	City of Vallejo
Subtotal	6.06		
Neighborhood Parks (A	App. 4-10 Acres		
Alden	5	Landscaped ceremonial area, bandstand, flagpole, informal area with landscaped walking paths	City of Vallejo
Bennington	2.5	Walking path, tot lot, park benches	City of Vallejo
Beverly Hills	11.7	Playground with play structure, turfed play areas, walking trail	Greater Vallejo Recreation District
Borges Ranch	3.4	Drinking fountain, multi-use field, picnic tables, playground with play structure	Greater Vallejo Recreation District
Carquinez	6.3	Turfed hill with picnic tables, Carquinez Bridge trailhead, off street parking	Greater Vallejo Recreation District
Castlewood	4.6	Community building, elementary play area, restroom, swimming pool, unlighted tennis courts, off-street parking	Greater Vallejo Recreation District
Chapel Park	3	St. Peter's Chapel, site furnishings, landscaping, and irrigation	City of Vallejo
City Park	3	Drinking fountain, horseshoe pits, picnic tables, elementary play area, tot lot, restroom	Greater Vallejo Recreation District
Crest Ranch	10.3	Ballfield, basketball court, handicapped parking, horseshoe pits, multi-use field, picnic areas, elementary play area, tot lot, restroom, soccer field, walking/jogging trail, off-street parking	Greater Vallejo Recreation District
Delta Meadows	4	Basketball courts, elementary play area, tot lot, rustic nature area, walking/jogging trail	Greater Vallejo Recreation District
Fairmont	1	Picnic tables, elementary play area, tot lot	Greater Vallejo Recreation District

Park Name	Size (Acres)	Amenities	Operated By
Glen Cove	6.8	Drinking fountain, multi-use field, picnic tables, elementary play area, tot lot, restrooms, soccer field, unlighted tennis court, handicapped parking, off-street parking	Greater Vallejo Recreation District
Grant Mahoney	1.5	Multi-use field, picnic tables, elementary play area, ping pong tables, rose garden, handicapped parking, off-street parking	Greater Vallejo Recreation District
Henry Ranch	3.4	Elementary play area, tot lot, off-street parking	Greater Vallejo Recreation District
Hiddenbrooke	2.05	½ basketball court, restrooms, water play, tot lot, elementary play area, bocce court, shaded picnic tables. Future plans include equestrian access, off-street parking	Greater Vallejo Recreation District
Highlands	9.3	Basketball court, covered picnic areas, elementary play area/multi-purpose field, bocce ball court, off- street parking	Greater Vallejo Recreation District
Northgate	4	Two playgrounds, walking path, benches, BBQ area	Greater Vallejo Recreation District
North Vallejo	8.9	Community Center, playground, basketball court, lighted baseball field, multi-purpose field, restrooms, off-street parking	Greater Vallejo Recreation District
Richardson	13.3	Ballfield, multi-use field, elementary play area, tot lot	Greater Vallejo Recreation District
Service Club	4.2	Landscaping, lighting, festival grounds, pedestrian waterfront promenade	City of Vallejo
Setterquist	8.9	Ballfield, community building, drinking fountain, elementary play area, tot lot, unlighted tennis courts, daycare building	Greater Vallejo Recreation District
Sheveland	1	Picnic table, elementary play area, tot lot, off-street parking	Greater Vallejo Recreation District
Terrace	11	Ballfield, drinking fountain, picnic area, picnic tables, elementary play area, tot lot, handicapped parking, off-street parking	Greater Vallejo Recreation District
Washington	2.5	Lighted ballfield, multi-use field, elementary play area, tot lot	Greater Vallejo Recreation District
Wilson	17.8	Ballfields (skinned and skinned & lighted), drinking fountain, multi-use field, picnic area, elementary play area, tot lot, restroom, soccer field, handicapped parking off-street parking	Greater Vallejo Recreation District
Subtotal	149.45		
Community Parks (Ap	p. 10-70 acres)		
Blue Rock Springs	24.5	Barbeques, drinking fountains, lake/river access, picnic areas (medium and large), picnic tables, elementary play area, tot lot, reservable areas, restrooms, rustic nature area, walking/jogging trails, trailhead to open space, restrooms, handicapped parking, off-street parking	Greater Vallejo Recreation District

Park Name	Size (Acres)	Amenities	Operated By
Dan Foley	68.2	Ballfields: grass, skinned & lighted, basketball court, community building, lake/river access, multi-use field, picnic areas (medium and large), picnic tables, elementary play area, tot lot, restroom, rustic nature area, Olympic size artificial turf soccer/softball field, community center, handicapped parking, off-street parking	Greater Vallejo Recreation District
Glen Cove Nature Area	15	Natural and undeveloped park with trail connections to the San Francisco Bay Trail, picnic tables, off- street parking	Greater Vallejo Recreation District
Hanns Memorial	22.6	Creekside trails, lake/river access, large picnic area, picnic tables, restroom, off-street parking stage area	Greater Vallejo Recreation District
Independence Park	1	Mare Island Naval Shipyard memorabilia, sand area, restrooms; to be expanded	Greater Vallejo Recreation District
Lake Dalwigk	8.9	Basketball court, picnic area, elementary play area, tot lot, turf area	Greater Vallejo Recreation District
Wardlaw	13	Three soccer fields, two baseball backstops	Greater Vallejo Recreation District
Subtotal	153.20		
Linear Parks			
Blue Rock Springs Corridor	44	Hiking trail providing access to the ridge of Sulfur Springs Mountain with views of Vallejo and the Napa River	Greater Vallejo Recreation District
Subtotal	44		
Natural Open Space			
Hiddenbrooke Open Space	481	Natural areas interspersed throughout Hiddenbrooke residential development	Greater Vallejo Recreation District
River Park	54	Undeveloped parkland and wetland, trails, off-street parking	Greater Vallejo Recreation District
Subtotal	535		
Special Use Parks			
Amador Tennis	5	Four tennis courts	Greater Vallejo Recreation District
Children's Wonderland	3	Fully-fenced park with play areas, reservable picnic areas, outdoor theater, restrooms, off-street parking	Greater Vallejo Recreation District
McIntyre Ranch	24	Ranch house, swimming pool, cottage, historic tack house, barn, paddocks, well, pasture land, horse boarding, campground, yurt	Greater Vallejo Recreation District
Wardlaw Skate/ BMX and Dog Park	1.46	Concrete bowl and modular equipment in separately fenced areas for beginners and intermediate users; Dog park, large and small areas	Greater Vallejo Recreation District

	Size		0
Park Name	(Acres)	Amenities	Operated By
Subtotal	33.46		
Total Acreage - Existing	921.17		
Planned Parks			
City Park — Mare Island	32	Recreational open space	City of Vallejo
Club Drive Park	5	Passive recreation	City of Vallejo
Creek Park	6	Water feature, recreational open space	City of Vallejo
Festival Green	2.7	Passive recreation area	City of Vallejo
High Glen Park	5	Planned new neighborhood park	Greater Vallejo Recreation District
Independence (extension)	3.7	Picnic tables, other passive recreational uses	City of Vallejo
Mare Island Community Park	26	Playing fields, hiking trails, winter storm-water detention area, scenic outlooks	Greater Vallejo Recreation District
Morton Field	6	Lighted playing fields, recreational open space	Greater Vallejo Recreation District
Parade Grounds	4	Recreational open space, playing fields	City of Vallejo
Promenade Park	4	Walking and biking path	City of Vallejo
Mare Island Shoreline Heritage Preserve	176	Walking, cycling and equestrian trails, habitat conservation, other passive recreational uses	City of Vallejo
Southern Waterfront	10.9	Picnic tables, other passive recreational uses	City of Vallejo
Wetland Park	4	Passive recreation area	City of Vallejo
Total Acreage - Planned	285.30		

Update City regulations to allow a portion of the parkland Action CP-3.4C dedication requirement to be met through the provision of onsite mini parks and trails in new development.

POLICY CP-3.5 Parks Maintenance. Maintain and improve parks and facilities in Vallejo.

Consider ways to increase funding for park maintenance, Action CP-3.5A including a park impact fee applicable to commercial development.

Action CP-3.5B Work with GVRD and VSFCD to establish a program that engages local residents in the stewardship and maintenance of parks and facilities in Vallejo.

Formalize an arrangement for managing and operating the Action CP-3.5C Mare Island Shoreline Heritage Preserve.

POLICY CP-3.6 Park Safety. Ensure that parks are designed and managed to maximize the personal safety of users and maintain the visibility of play areas.

Implement community-based policing strategies in coordination Action CP-3.6A with neighborhood groups and local residents to improve personal safety and encourage use of parks and facilities.

> Work with GVRD to periodically conduct CPTED audits of park facilities to identify and prioritize improvements that can enhance safety.

RECREATION AND CULTURE

Vallejo residents have access to an array of recreational and cultural activities. GVRD runs four community centers in addition to the Amador Sports Complex, the Mare Island Sports Complex, and the Cunningham Aquatic Center. GVRD offers computer courses, academic assistance, art classes, and music lessons, as well as after-school programs in collaboration with VCUSD, and special events. The City of Vallejo oversees a number of recreational facilities, including Blue Rock Springs Golf Course, Florence Douglas Senior Center, Mare Island Strait Boat Launch, and the Municipal Marina. In addition, the city is home to privately owned Mare Island Golf Course, Hiddenbrooke Golf Course, Vallejo Yacht Club, and the Glen Cove Marina. The non-profit Police Activities League (PAL) offers a range of programs and activities for youth in Valleio. PAL has softball fields, soccer fields, a snack bar, and meeting space located at 301 Wallace Avenue, and offers boxing, judo, track and field, and wrestling at school facilities in the city. The Continentals of Omega Boys and Girls Club on Mini Drive offers academic assistance and recreational activities for Vallejo youth.



Action CP-3.6B

Vallejo has a number of regular cultural events, ranging from the Vallejo Symphony to the monthly Downtown Art Walk. Mira Community and Cultural Center offers activities for children, teens, seniors, and veterans as well as community performance space. The newly renovated Empress Theatre anchors the Downtown Arts and Entertainment District, with live music and performances in an iconic space. There are three weekly farmers markets at different locations around town, and popular festivals, including the Northern California Pirates Festival, Pista Sa Nayon, and Juneteenth Celebrations in June; Mad Hatter Holiday Festival in December; and Vallejo Waterfront Weekend in the fall.

Recreational and cultural facilities in Vallejo are shown on Map CP-4. The following policies and actions are intended to enhance cultural and recreational opportunities in Vallejo, recognizing that these opportunities help to build strong community bonds.

POLICY CP-3.7 Recreational and Cultural Activities. Provide a full range of recreational, cultural, and artistic activities that caters to the diverse interests of Vallejoans, including intergenerational opportunities.

Collaborate with GVRD to periodically assess community needs, Action CP-3.7A develop responsive recreational and cultural programming and facilities, and identify funding.

Support community groups in providing recreational and Action CP-3.7B cultural activities and programs for community members, including after school and weekend programs for youth.

Assemble a volunteer task force to assist in developing teen Action CP-3.7C programming and increasing participation rates.

Develop and adopt an Arts and Culture Master Plan to promote Action CP-3.7D and enrich arts and culture throughout the community based on surveys and other data to identify needs and priorities, and identify public and private funding sources to ensure ongoing support for arts and cultural activities.

Action CP-3.7F Pursue joint use agreements with VCUSD and other educational institutions that provide Vallejo residents with additional opportunities for cultural and recreational activities in school and college facilities.

Action CP-3.7F Revive the Commission on Culture and the Arts to serve as the voice of the arts community, stimulate the visual and performing arts in Vallejo, and promote Vallejo's culture and artistic assets to enhance the positive image of the city.

POLICY CP-3.8 Recreational and Cultural Facilities. Encourage recreational and cultural venues in neighborhoods, corridors, urban villages, and downtown, including private commercial recreational facilities, to complement activities and programs provided by GVRD.

Action CP-3 8A Review City regulations and update as feasible to facilitate development of new recreational and cultural facilities in Vallejo's neighborhoods.



Source: City of Vallejo, 2014; Solano County, 2014; ESRI, 2010; PlaceWorks, 2016.

MAP CP-4 Cultural and Recreational **Facilities**

Museums and Art Facilities

- 1. Artiszen Cultural Art Center
- 2. Coal Shed Studios Building
- 3. Empress Theatre
- 4. Fetterly Playhouse
- 5. Mare Island Museum
- 6. Mira Community Cultural Center
- 8. Vallejo Architecture Heritage Foundation
- 9. Vallejo Naval & Historical Museum
- 10. Vallejo Symphony

Library

- 11. John F. Kennedy Library
- 12. Springstowne Library

Cultural & Community Centers

- 13. Dan Foley Cultural Center
- 14. Florence Douglas Senior Center
- 15. Norman C. King Community Center
- 16. North Vallejo Community Center
- 17. Omega Boys and Girls Club
- 18. Vallejo Community Center
- 19. Vallejo Veterans Memorial Building

Sports & Recreation Facilities

- 20. Amador Tennis Courts/Recreation Center
- 21. Blue Rock Springs Golf Course
- 22. CSU Phys Ed and Aquatics Center
- 23. Children's Wonderland
- 24. Cunningham Aquatic Center
- 25. Glen Cove Marina
- 26. Hiddenbrooke Golf Club
- 27. Loma Vista Farm
- 28. Mare Island Golf Club
- 29. Mare Island Sports Complex
- 30. Vallejo Boat Launching Facility
- 31. McIntyre Ranch
- 32. Vallejo Municipal Marina
- 33. Wardlaw Skate/BMX Park and Dog Park



Vallejo City Limit



Sphere of Influence (SOI)



POLICY CP-3.9

Celebrate Vallejo. Promote community events, festivals, and public art installations that highlight Vallejo's history, identity, and diversity while celebrating the interests of Vallejo residents and attracting visitors.

Action CP-3.9A

Support community festivals and events that promote diversity and build connections in the community, such as the Mad Hatter Festival, National Night Out, farmers markets, treeplanting events, arts and cultural gatherings, and neighborhood clean-up days.

Action CP-3.9B

Work with community groups and local businesses to identify public and private spaces, such as civic plazas and shopping malls that may be used for cultural awareness activities such as festivals, art exhibitions, and poetry presentations.

GOAL CP-4

Active, Participatory Community: Encourage the active participation of residents and local businesses in civic life. 55

The active participation of the community in local government brings diverse viewpoints and values into the decision-making process and helps ensure that City actions benefit the broadest range of people possible. Inclusive, participatory processes lead to better informed solutions and build mutual understanding and trust between local government officials and the public they serve.

OPEN GOVERNMENT

The City is committed to open government and has continually expanded the ways in which community members can participate in local government. The City has a robust online forum for civic engagement, and, in 2012, Vallejo made history by becoming the first U.S. municipality to approve a community-wide participatory budgeting process that engages all residents in deciding how to spend a portion of the City budget. The City also encourages the public to participate in government affairs. Citizens serve on the City Council and 15 different boards and commissions, as well as a number of standing and ad hoc committees.

POLICY CP-4.1	Inclusive Decision-Making. Encourage inclusive, participatory City processes that emphasize the collaborative exchange of ideas by all segments of the community.
Action CP-4.1A	Continue to offer open, interactive processes for decision- making.
Action CP-4.1B	Support neighborhood and community organizations in communicating local priorities and concerns to the City.
Action CP-4.1C	Collaborate with other public agencies to promote and facilitate inclusive, participatory decision-making processes.
POLICY CP-4.2	Broad Participation. Increase public participation by all segments of the community in City governance.
Action CP-4.2A	Hold public meetings at neighborhood gathering places when feasible.
Action CP-4.2B	Use a variety of methods to invite public participation, including door hangers, flyers, email blasts, social media, newsletters, the City website, and community networks.
Action CP-4.2C	Include youth representatives in City-sponsored activities and organizations.
Action CP-4.2D	Continue to implement, evaluate, and update the City of Vallejo Communications Plan.





POLICY CP-4.3 Informed Discussion. Provide decision-makers, project

applicants, and residents with information about planning policies and regulations as well as advance

notice of upcoming changes, projects or issues.

Continue and expand the use of technology to provide public Action CP-4.3A

information and obtain input from community members.

ACTIVE CIVIL SOCIETY

With a large faith-based community and many active neighborhood associations, Vallejo has a vibrant civil society. In the downtown area, property and business owners have formed the Central Core Restoration Corporation (CCRC) that manages the popular downtown farmers market and provides a range of other services. Throughout the city, local businesses are active in multiple chambers of commerce, and residents also offer their time and skills as volunteers. Collaboration in and among these networks will help realize the community's vision for the future of Vallejo.

Foster Collaboration. Foster collaboration between the **POLICY CP-4.4**

> City, educational institutions, the business community, social service providers, community organizations, and

grassroots neighborhood and civic groups.

When feasible, allocate City staff time and resources to Action CP-4.4A

> volunteer-initiated projects whose activities and actions will help achieve City goals that otherwise could not be accomplished.

Establish a healthy community consortium, including Solano Action CP-4.4B

> Public Health and other government agencies, foundations, non-profit and other community and faith-based groups,

educational institutions, and businesses to address and promote the community health and wellness topics presented in this Plan.

Volunteering. Encourage and support residents as **POLICY CP-4.5**

volunteers to supplement City and agency staff in the delivery of community services, including recreation,

youth, and senior programs.

Action CP-4 5A Partner with community organizations and faith-based groups

to establish a volunteer program that expands services to

seniors.

Action CP-4.5B Partner with community organizations, parent teacher

> associations, and workforce development organizations to establish volunteer programs that match residents with volunteers who can provide mentoring and relevant, real-world

training to youth and adults.

Action CP-4.5C Work with advocacy groups to encourage individuals from

> underrepresented minority populations to represent their communities in civic life, including on City boards and

commissions.

GOAL CP-5

Caring, Equitable Community: Promote a culture of compassion, dignity, and fairness that celebrates Vallejo's diversity. 33

A wide range of community services is available to Vallejo residents, through City and County sponsored initiatives, as well as the efforts of local non-profit groups. The City uses federal Community Development Block Grants (CDBG) to support service providers and a variety of activities for persons of lower income or with special needs. The County operates a Primary Care Clinic in Vallejo, providing medical care to residents, in addition to a range of other services such as nutrition counseling and public health nurse home visits for mothers and babies. These services are complemented by a network of non-profit groups providing additional services for youth, families, seniors, and the homeless.

COMMUNITY SERVICES

With a large proportion of Vallejoans moving into their golden years, the need for medical care and social services in the community continues to grow. Community services should be delivered in ways that allow seniors to "age in place," living as independently as possible alongside other community members in an environment suited to people at all stages of life.

In Vallejo, low-income families and youth also have specific needs, particularly in neighborhoods of the city where as many as one in four residents lives below the federal poverty line. Many local non-profit groups and faith-based organizations actively address the needs of this population, including Fighting Back Partnership, which operates family resource centers in Vallejo that offer a range of services and activities aimed at promoting healthy families and developing capacity to become involved members of the community.

D	n		C١	,		ח	_	1
P	W	LU	L		L	Ρ-	Э.	- 1

Child and Senior Care Facilities. Encourage the development of reasonably priced childcare and senior care facilities and services in a variety of settings, including in residential neighborhoods and near work sites, to meet the needs of Vallejo residents and employees.

Action CP-5.1A

Work with regulators, service providers, and employers to ensure the provision of safe, affordable, high-quality childcare services.

Action CP-5.1B

Provide incentives such as density bonuses to residential and non-residential developers to encourage space for childcare and senior care facilities in new development.

Action CP-5.1C

Support local churches and religious institutions in providing services and facilities for children and seniors.

POLICY CP-5.2 Action CP-5.2A	Lifelong Care. Support community members at all stages of life with programs to improve quality of life. Coordinate with local and regional agencies and community	Action CP-5.2D	Coordinate with local and regional agencies and organizations to address the welfare of children, through such means as trauma-informed care for children, youth, and families involved with child welfare.
	organizations to address the needs of lower income and unhoused persons, including shelter, food, clothing, health care, mental health, and transportation.	POLICY CP-5.3	Foster Respect. Promote a culture of inclusivity and understanding throughout the community.
Action CP-5.2B	Continue to support local community service agencies and organizations in the provision of social services to Vallejoans in need, including special needs services that foster independence for older adults, people with disabilities, and those facing	Action CP-5.3A	Support local community service agencies, organizations, and faith-based groups in providing and expanding programs that promote self-esteem, responsibility, and leadership, including programs aimed at youth.
Action CP-5.2C	physical or mental challenges. Provide information about shelter and food assistance programs via the range of the City's communication tools.	Action CP-5.3B	Consider establishing a volunteer community outreach coordinator to connect Vallejo residents to services offered by the City, Solano County, non-profit agencies, and other organizations.



DIVERSITY

Vallejo's rich cultural and ethnic diversity is an asset that offers fresh perspectives and alternative skills in all aspects of community life. Effective delivery of community services requires service providers who reflect the diversity of the population and understand how to serve people with different values, beliefs, and approaches.

POLICY CP-5.4	Workforce Diversity. Promote diversity in the workplace,
	including equal opportunities for economically, physically, and socially disadvantaged people.
Action CP-5.4A	Continue to implement fair hiring practices in recruiting for staff

positions with the City of Vallejo.

Action CP-5.4B Continue to support and ensure that private firms and public agencies contracting with the City implement nondiscrimination

policies and practices.

Action CP-5.4C Encourage diversity in the hiring and training practices of local

businesses, providing employment opportunities for people of all educational levels, vocational skills, and physical and mental

abilities.

Multicultural Access. Promote cultural competency by **POLICY CP-5.5**

offering City services responsive to the needs of Vallejo's

diverse cultural and ethnic communities.

Provide information in languages other than English. Action CP-5.5A

Expand educational programs and training for City employees Action CP-5.5B

and officials necessary to ensure that culturally appropriate

service can be provided.





- **Goal NBE-1: Beautiful City:** Preserve and enhance the natural, historic, and scenic resources that make Vallejo special.
- **Goal NBE-2:** A Place Where People Want to Be: Establish Vallejo as an attractive place to live, work, shop, and enjoy time off.
- **Goal NBE-3: Pride in Identity:** Nurture distinct districts and neighborhoods that contribute to a sense of local pride.
- **Goal NBE-4: Iconic Waterfront:** Make the waterfront a centerpiece of the community and the region.
- **Goal NBE-5: Hazard Protection:** Protect life and property from natural and human-made hazards.

4

NATURE AND BUILT ENVIRONMENT

Vallejo's local setting is a major asset for the community. The urbanized area of the city is ringed by important areas of natural open space, wetlands, and rolling grassland hills. Waterways, so integral to the character of the community, provide opportunities for scenic, recreational, and commercial enjoyment, and Vallejo's historic role as a State capital and a cradle of industry in northern California have left a legacy of valuable cultural heritage. Careful stewardship of all these resources is essential for a beautiful, thriving city. The focus of this chapter is on preserving and enhancing these assets and managing growth in a way that strengthens sense of place and builds local pride in identity. The chapter is organized around five key goals that represent the priorities of Vallejoans: Beautiful City, A Place Where People Want to Be, Pride in Identity, Iconic Waterfront, and Hazard Protection.

Aspects of resource stewardship and growth management are addressed in other chapters of the plan. Air quality, clean water, and access to green space are addressed in Chapter 3, Community & People. Restoration and revitalization of cultural and historic resources for tourism and economic development is addressed in Chapter 5, Economy, Education, and Training, along with City-led sustainability initiatives. Chapter 6, Mobility, Transportation, and Connectivity addresses growth management by promoting transit-oriented development and eco-mobility. Where policies and actions in other chapters in the plan have co-benefits that will help achieve the goals of this chapter, connections with those chapters are highlighted and cross-referenced.





GOALS, POLICIES, AND ACTIONS

GOAL NBE-1

Beautiful City: Preserve and enhance the natural, historic, and scenic resources that make Vallejo special.

The natural and physical environment around us has a direct impact on mood and sense of well-being. Access to nature, whether outside the city or in urban green spaces, can have a calm, restorative impact, and well-designed buildings and public spaces can be inspiring. The following policies and actions are designed to enhance the natural and urban environment in Vallejo and the Planning Area.

NATURAL RESOURCES

Natural resources include not only the plants, trees, animals, fish, birds, and microorganisms present in the urban and natural environment around us, but also the water, soil, habitats, and ecosystems that make up the ecological community in which we live. The richer the diversity of life around us, the greater the opportunity for healthy living, economic development, and adaptive responses to new challenges such as climate change.

Several rare and sensitive groups of plants and animals, or "natural communities," exist in the open space lands in and around Vallejo. These include freshwater marsh, freshwater seeps and springs, riparian forest and woodland, saline emergent wetland, valley oak woodland, and native grasslands. The City collaborates with a variety of public agencies to manage and protect these and other natural resources in the Planning Area. Vallejo is participating in the ongoing effort to develop the Solano Multispecies Habitat Conservation Plan and Natural Community Conservation Plan (HCP/NCCP) for a 585,000-acre area of Solano and Yolo Counties that would address habitat conservation for a total of 36 species. The City also supports a number of ongoing and recently completed habitat restoration and conservation efforts in the vicinity of Vallejo, including the Napa Sonoma Marsh restoration Project, the Cullinan Ranch restoration project, and the Sears Point Wetland restoration project.



The Vallejo Sanitation & Flood Control District (VSFCD), the U.S. Environmental Protection Agency (USEPA), the Regional Water Quality Control Board (RWQCB), Solano Land Trust, Solano County, and neighboring jurisdictions are all partners with Vallejo in protecting and restoring riparian habitat and in promoting water quality.

POLICY NBE-1.1

Natural Resources. Protect and enhance hillsides. waterways, wetlands, occurrences of special-status species and sensitive natural communities, and aquatic and important wildlife habitat through land use decisions that avoid and mitigate potential environmental impacts on these resources to the extent feasible.

Action NBE-1.1A

Cooperate with federal, State, and local regulatory and stewardship agencies to promote the restoration and long-term sustainability of local natural resources, including wetlands and wildlife habitat at River Park.

Action NBE-1.1B

Continue to participate in the implementation of regional habitat conservation and restoration programs, including the Solano Multispecies Habitat Conservation Plan and Natural Community Conservation Plan, and wetland restoration occurring in the Napa/Sonoma Marshes.

Action NBF-1.1C

Pursue habitat enhancement at South White Slough and River Park through mitigation banking and/or similar mechanisms, whereby developers contribute to the preservation, enhancement, restoration, or creation of a wetland, stream, or habitat conservation areas, which could offset environmental impacts on other sites.

Action NBE-1.1D

Evaluate, revise as needed, and implement the River Park Master Plan to restore, enhance, and preserve wetland and open space areas at River Park.

Action NBE-1.1E

Protect the remaining woodlands and native tree resources, and require replacement plantings where native trees must be removed.

Action NBE-1.1F

Require a biological assessment for new development proposed on sites that are determined to have some potential to contain sensitive biological and wetland resources. The assessment should be conducted by a qualified professional to determine the presence or absence of any sensitive resources, should evaluate potential adverse effects, and should define measures for protecting the resources in compliance with State and federal laws. Detailed surveys are not necessary in locations where past and existing development have eliminated natural habitat and the potential for presence of sensitive biological resources.

Action NBF-1.1G

Avoid potential impacts on jurisdictional wetlands and other waters as part of new development to the maximum extent feasible. This should include streams and associated riparian habitat and coastal salt marsh habitat along the Vallejo shoreline. Where complete avoidance is not possible, require that appropriate authorizations be secured from State and federal jurisdictional agencies and that adequate replacement mitigation be provided to ensure there is no net loss in habitat acreage or values.

special-status species, sensitive natural communities, or wetland **POLICY NBE-1.2** Sensitive Resources. Ensure that adverse impacts on that may be adversely affected by new development. sensitive biological resources, including special-status species, sensitive natural communities, and wetlands are Action NBF-1.2F Collaborate with public agencies responsible for managing avoided and mitigated to the greatest extent feasible as open space in and around Vallejo to control and reduce the development takes place. spread of non-native, invasive plant and animal species on public open space lands. Provide up-to-date information on best practices for sustainable Action NBE-1.2A management practices. Interpretive Facilities. Encourage the development of **POLICY NBE-1.3** facilities that provide education about local Update the City's Standard Specifications as needed to require Action NBE-1.2B environmental resources and ecosystems. the use of Bay-friendly and drought-tolerant native plant species. Partner with public agencies to offer programs that foster local Action NBE-1.3A environmental awareness and encourage the protection of Protect the nests of raptors and other birds when in active use, Action NBE-1.2C natural resources. as required by State and federal regulations. As part of new development, avoid disturbance to and loss of bird nests in Action NBF-1.3B Work with landowners to facilitate assembly and retention of active use by scheduling vegetation removal and new parcels of sufficient size to preserve valuable tidal marshes, construction during the non-nesting season (September seasonal marshes, managed wetlands and contiquous through February) or by conducting a preconstruction survey by grassland areas for the protection of aquatic and wildlife a qualified biologist to confirm nests are absent or to define habitat. appropriate buffers until any young have successfully fledged the nest. Provide or encourage public access to natural resource areas Action NBE-1.3C where appropriate, to enhance environmental awareness as Action NBE-1.2D Continue to require environmental review of development well as passive recreational opportunities. applications pursuant to CEQA to assess the potential impacts on native species and habitat diversity. Require adequate mitigation measures for ensuring the protection of sensitive resources and achieving "no net loss" of sensitive habitat acreage, values, and functions and encourage early consultation with all trustee agencies and agencies with review authority pursuant to CEQA for projects in areas supporting

POLICY NBE-1.4 Waterway Restoration. Restore riparian corridors and waterways throughout the city. Collaborate with GVRD, Vallejo Sanitation & Flood Control Action NBF-1.4A District (VSFCD), and other partners to evaluate creek conditions and restoration opportunities, and to develop policies covering setbacks from creeks, damage prevention, stewardship, nuisance abatement, public access, and other community and environmental concerns. Action NBE-1.4B Work with the U.S. Environmental Protection Agency (USEPA), Regional Water Quality Control Board (RWQCB), Solano County, and neighboring jurisdictions in efforts to reduce pollution in local waterbodies. Action NBF-1.4C Work with VSFCD and GVRD, as appropriate, to maintain Lake Chabot, Lake Dalwigk, and other detention basins for stormwater management and for public recreational use.

SCENIC RESOURCES

Scenic views contribute to the character of the community and can be both sources of local pride and tourist attractions. Vallejo offers many panoramic views from hilltops and elevated roadways, including views of San Pablo Bay, Mare Island Strait, the waterfront, Sulphur Springs Mountain, the Vaca Mountains, White Slough, the Napa River Wetlands, Sky Valley, and the city itself. Additionally, State Route (SR) 37 within Vallejo from Highway 29 west is eligible for designation as a State Scenic Highway.

The City has established residential view district zoning regulations to preserve scenic views from some residential neighborhoods located on hills in Vallejo. Additional

measures to protect important views and encourage attractive development within view from the freeways will help strength Vallejo's sense of place.

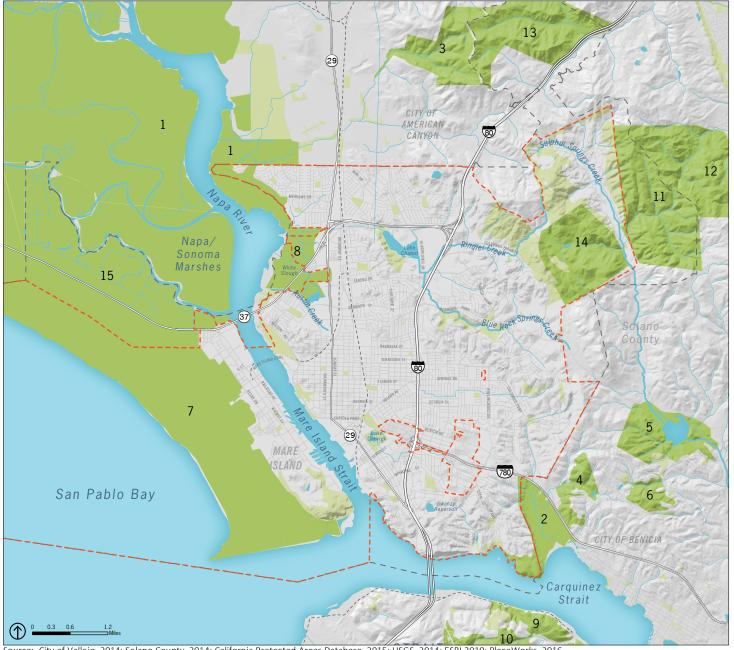
POLICY NBE-1.5	Scenic Vistas. Protect and improve scenic vistas, including views from Interstate 80 and State Route 37 in Vallejo.
Action NBE-1.5A	Identify existing scenic vistas and update City regulations to specify requirements for protection of existing scenic vistas.
Action NBE-1.5B	Update City regulations for development within view of freeways in Vallejo.
Action NBE-1.5C	Continue to administer the residential view district regulations intended to preserve panoramic views of the surrounding natural and human-made environment from residential neighborhoods located on hills.

OPEN SPACE

Natural open spaces provide an array of scenic, social, recreational, and environmental benefits. The area around Vallejo contains many large areas of protected open space, as shown on Map NBE-1. These green spaces and wetland areas help filter pollutants from the air and water, and wetlands offer natural flood protection with the capability to accommodate storm runoff

Open space lands also contribute to local visual character and provide opportunities for physical exercise and environmental education.

Ensuring connections between natural habitat areas and enhancing movement corridors for wildlife helps sustains natural populations and allow for the continued



MAP NBE-1 Regional Open Space and Waterways

California Department of Fish and Wildlife

1. Napa-Sonoma Marshes Wildlife Area

California Department of Parks and Recreation

2. Benicia State Recreational Area

City of American Canyon

3. Newell Open Space Preserve

City of Benicia

- 4. Braito Open Space
- 5. Lake Herman Open Space Area
- 6. Tourtelot Open Space

City of Vallejo

7. Mare Island Open Space/Wetlands Area 8. White Slough Specific Plan Wetlands Area

East Bay Regional Park District

9. Carquinez Strait Regional Shoreline 10. Crockett Hills Regional Park

- **Solano Land Trust** 11. Eastern Swett Ranch
- 12. King Ranch
- 13. Lynch Canyon Open Space
- 14. Vallejo Swett Ranch

United States Fish and Wildlife Service

15. San Pablo Bay National Wildlife Refuge

Streams Regional Open Space

Urban Parks/Other Open Space Lands

Vallejo City Limit Sphere of Influence (SOI)

Railroad

Source: City of Vallejo, 2014; Solano County, 2014; California Protected Areas Database, 2015; USGS, 2014; ESRI 2010; PlaceWorks, 2016.

dispersal of native plant and animal species. Local governments throughout the Bay Area are working together to protect the network of natural open spaces in the region and preserve them for future generations. Vallejo partners with Solano Land Trust, the City of Fairfield, and the City of Benicia through the Tri-City and County Cooperative Plan for Agriculture and Open Space Preservation to manage an area that includes Eastern Swett Ranch, Lynch Canyon Open Space, and Vallejo Swett Open Space, which has been recognized by local government agencies as a place with high ecological values and ecosystem functions and has been designated as a Priority Conservation Area (PCA) by the Association of Bay Area Governments (ABAG).

POLICY NBE-1.6

Open Space. Conserve and enhance natural open space areas in and adjacent to Vallejo and its waterfront.

Action NBE-1.6A

In collaboration with Solano Land Trust and North Bay partner jurisdictions, seek funding for implementation of conservation projects in the Tri-City and County Cooperative Planning Area.

Action NBE-1.6B

Identify lands in Vallejo that provide connections for animals between open spaces and/or important habitat, and assist conservation agency efforts to acquire land and/or establish easements that facilitate wildlife movement.

Action NBF-1.6C

In coastal wetland and marsh areas and along creeks, allow and provide amenities to support public recreational activities compatible with conservation of the natural environment, such as picnicking, hiking, and nature and wildlife educational opportunities.

URBAN GREENING

The urban forest is the collection of trees and plants along city streets, in private yards, and in parks and public spaces. This living canopy filters pollutants from the air, buffers gusting winds, reduces noise, and helps create pleasant, walkable neighborhoods. The urban forest can also help moderate temperature on hot, cold, or windy days, and shade from trees can also reduce the amount of energy needed to cool homes in the summer. Vallejo's urban forest is maintained by the Public Works Department and by individual property owners and neighborhood groups. The City of Vallejo Standards Specifications outlines requirements for planting and landscaping in all new singlefamily, multi-family, and commercial developments.





Green infrastructure refers to the use of plants and soils to absorb stormwater and filter pollutants before runoff is directed into the storm drain system. As a result, green infrastructure reduces the capacity needed in pipes and reduces pollution levels in stormwater runoff, offering cost savings and environmental benefits.

POLICY NBE-1.7

Green Infrastructure. Encourage the installation of green infrastructure, including tools such as permeable pavement, rain gardens, constructed wetlands, grassy swales, rain barrels and cisterns, and green roofs, to treat stormwater, attenuate floods, increase groundwater recharge, and reduce urban heat islands.

Action NBE-1.7A

Continue to administer urban greening requirements to help extend the life of public improvements such as curbs, gutters, and sidewalks, and to help ensure that trees removed due to age, health, or potential to damage property are replaced in kind with new trees that are appropriate for their locations.

POLICY NBE-1.8 Urban Forest. Encourage planting of street trees and

landscaping to beautify the city, encourage walking and

biking, and create a stronger sense of identity.

Action NBE-1.8A Support community efforts that involve tree planting, tree care,

and the stewardship of public space beyond what City resources

can provide.

Action NBE-1.8B Update the Tree Ordinance, including requirements for

preservation of trees of a minimum size.

Action NBE-1.8C Develop a Comprehensive Tree Management Program to

ensure appropriate protection for urban forest resources.

CULTURAL AND HISTORIC RESOURCES

Cultural resources are buildings, objects, features, structures, or locations with historic or cultural value. Cultural resources typically include: buildings or structures that are associated with an event or person that have contributed to the shaping or development of the city; objects, such as Native American artifacts discovered at a particular location or area of the city; or an archaeological, geological, or paleontological artifact, such as fossils.

Early indigenous inhabitants of the region around Vallejo, including the Patwin and Carquin peoples, settled in permanent villages where they lived year-round, with seasonal satellite camps close to the resources they needed at certain times of the year. Sites were often located near fresh water sources where plant and animal life was abundant. There are confirmed Native American sites located in the rock outcrops in the hills above Blue Rock Springs Park and at Glen Cove. There are no recorded fossil localities within the Planning Area.





As an early State capital and an important maritime port in the 19th Century, Vallejo also has a wealth of historic resources. Vallejo boasts three historic districts listed on the National Register of Historic Places-Mare Island Naval Shipyard, comprised of approximately 500+ contributing properties; Architectural Heritage District, comprised of 372 properties; and the Saint Vincent's Hill Historic District, comprising 543 contributing properties. In addition to historic districts listed on the National Register, Mare Island contains a National Historic Landmark District. The City also recognizes 75 City landmarks, 49 of them part of the Mare Island Naval Shipyard. Vallejo's historic sites and districts are shown on Map NBE-2.

Downtown Vallejo has seven buildings listed as local landmarks, including one building on the National Register and two on the State of California register. A preliminary Historic Resources Assessment conducted for the Downtown Specific Plan identified several buildings that have the potential either to be individually significant or to contribute to a historic district, which must be retained and celebrated as part of the Downtown/Waterfront.

The shoreline and waterways of the City of Vallejo are also part of the Sacramento-San Joaquin Delta, a region where natural, cultural, historical, and recreational resources

combine to form a cohesive landscape. The Delta and its resources reflect the region's diverse heritage.

POLICY NBE-1.9 Cultural Resources. Protect and preserve archaeological, historic, and other cultural resources.

Continue to require that land use activities comply with State Action NBE-1.9A requirements and follow best practices to ensure that cultural resources are not impacted and that appropriate agencies and technical experts are involved in the evaluation and protection of resources and sites.

Action NBE-1.9B Maintain a dialogue with local Native American groups regarding sensitive cultural resources in Vallejo.

Support protection and formal designation of the Sacramento-Action NBE-1.9C San Joaquin Delta region.

POLICY NBE-1.10 Historic Resources. Encourage the protection, rehabilitation, and reuse of historic buildings and structures.

Action NBE-1.10A Seek funding to update the City's historic resources inventory.

Require the identification and protection of all on-site historic Action NBE-1.10B resources in conjunction with any proposed development, in compliance with all applicable City provisions (including the Downtown Specific Plan Historical Resource Assessment) and State and federal quidelines for the treatment of historic

properties.



MAP NBE-2 Historic Resources

National Register Historic Districts

1. Mare Island

2. Architectural Heritage District

3. Saint Vincent's Hill

Mare Island National Historic Landmark District

Historic Resources Outside of Districts

---- Railroad

Sphere of Influence (SOI)

Vallejo City Limit

Action NBE-1.10C

Participate in federal and State programs that offer funding and economic incentives for the restoration and preservation of qualified historic buildings, including:

- The federal historic preservation tax credit for qualified rehabilitation projects;
- Reduced development fees for projects that comply with the State Historical Building Code (SHBC) and the Secretary of the Interior's Standards;
- The Mills Act Property Tax Abatement Program;
- Income tax deductions for qualified donations of historic preservation easements; and
- Transfer of Development Rights

POLICY NBE-1.11

Historic Districts. Preserve the integrity of the City's historic districts, including downtown, as physical changes occur within them.

Action NBE-1.11A

Update design guidelines to require development in historic districts to complement historic resources, including through appropriate mass, scale, and exterior features.

Action NRF-1.11R

Support preservation, rehabilitation, and reuse of known and potentially historic buildings in Downtown, and consider periodic detailed assessments to update the list of existing historic resources.

Action NBE-1.11C

Consider applying for a National Register Historic Commercial District designation for a portion of Downtown.

POLICY NBE-1.12 Historic Preservation. Promote community awareness of

the benefits of historic preservation.

Action NBF-1.12A

Work with community, real estate, and commerce organizations to promote the connection between historic resources and the economic and cultural well-being of the community.

Action NBE-1.12B

In collaboration with local historic preservation organizations, continue the annual preservation awards program to recognize property owners for completing appropriate rehabilitation and/or restoration of historic properties.

COMMUNITY STANDARDS

Well-maintained properties send a signal that someone cares about them, and they help to deter nuisance activities and crime. The City provides services to residents and business that help maintain community standards. The SeeClickFix service allows community members to report maintenance issues and code violations directly to City staff via a smartphone app. Through the Neighborhood Law Program, City staff from several departments work proactively with property owners to eliminate blight and nuisance conditions.



POLICY NBE-1.13 Community Preservation. Encourage high standards of property maintenance and rapid abatement of conditions contributing to blight. Update City regulations, adequately staff and fund, and Action NBE-1.13A increase enforcement as needed to require adequate structure and yard upkeep, increase penalties for illegal dumping and graffiti, and prohibit inappropriate outdoor storage (including non-operating vehicles). Support efforts by homeowners associations, neighborhood Action NRF-1.13B groups, and civic organizations to abate nuisances and improve the appearance of the community. Conduct regular inspections to ensure that multi-family Action NBE-1.13C properties comply with City building, sanitation, property maintenance, and safety codes.

RESOURCE CONSERVATION

Repeated drought years in California have highlighted the need for emergency water conservation measures. Prohibitions on unnecessary water use and limitations designed to help minimize water waste comprise one means of protecting this precious resource, while creating the option of using reclaimed (or "recycled") water offers another. Simple "greywater" systems that reuse water from bathroom sinks, showers, bathtubs, and washing machines can provide irrigation water for some home garden needs. Additionally, in conjunction with the Solano County Water Agency, the City offers cash rebates to water customers who purchase and install water efficient home appliances and equipment.

Grants and incentives are also available to help property owners finance energy efficient, renewable energy, and water saving improvements, and the City provides information about these options to the community. The City also encourages solid waste reduction, partnering with non-profit groups to promote backyard composting, and regulates construction and demolition debris.

POLICY NBE-1.14 Water Conservation, Promote water conservation through a range of proactive City efforts.

Continue the Community-wide Water Conservation Program, Action NBE-1.14A including free residential water use surveys and audits, and water-use efficiency education in local schools.

Action NBE-1.14B Continue to provide water customers with information on conservation techniques, services, devices, and rebates (including greywater use), including online and through inperson community outreach.

Action NBF-1.14C Update the Green Building Standards Code to require the use of low flow plumbing fixtures, low volume irrigation systems, and drought-tolerant plant palettes.

Energy Efficiency. Support measures to reduce energy **POLICY NBE-1.15** consumption and increase energy efficiency in residential, commercial, industrial, and public buildings.

Connect businesses and residents with voluntary programs that Action NBF-1.15A provide free or low-cost energy efficiency audits, retrofit installations, rebates, financing and contractors.

Participate in regional energy efficiency financing programs Action NBE-1.15B such as low-interest revolving loan funds, the California Comprehensive Residential Building Retrofit Program, California First, and the Property Assessed Clean Energy (PACE) program that enable Vallejo property owners to obtain low-interest

financing for energy improvements.

Action NBE-1.15C Consider creating a Residential Energy Conservation Ordinance

> (RECO) and Commercial Energy Conservation Ordinance (CECO) to require point-of-sale energy audits and retrofits for all buildings that do not meet minimum energy efficiency

requirements.

POLICY NBE-1.16 Solid Waste Reduction, Promote reduction of the

production of solid waste throughout Vallejo.

Continue to update the City's Construction/Demolition Waste Action NBE-1.16A

Reuse and Recycling Ordinance as higher diversion rates

become feasible, necessary, or required.

Action NBE-1.16B As funding allows, provide recycling receptacles in parks and

public spaces, in addition to trash receptacles.

Continue to partner with CalRecycle and VALCORE Community Action NBF-1.16C

> Recycling to offer and promote backyard composting bins and free composting classes to Vallejo residents and to disseminate

information about composting on the City's website.

GOAL NBE-2

A Place Where People Want to Be: Establish Vallejo as an attractive place to live, work, shop, and enjoy time off. **33**

Local history and culture contribute as much to sense of place as the physical form. The activities and events that take place in Vallejo are as important to sense of place as the landscape and the buildings around us. Together, all these components provide an experience that people come to identify as essential to the unique, attractive identity of Vallejo.

SENSE OF PLACE

Sense of place is derived from Vallejo's natural and built features as much as from the spirit of the people who live, work, and play in the city. The following policies and actions are intended to enhance sense of place with a focus on urban design.

POLICY NBE-2.1 Strengthen Local Identity. Focus future growth to foster a

vibrant Downtown/Waterfront District, strong job centers, comfortable neighborhoods, thriving neighborhood corridors and urban villages, and

retail/entertainment clusters that draw visitors from the

city and the region.

Action NBF-2.1A Use the development review process, as appropriate, to

facilitate attractive, creative development.

Use City regulations, such as a Form-Based Code, to Action NBE-2.1B

> complement and enhance the character of existing older, walkable neighborhoods in Vallejo, particularly those in and

around downtown.

Inviting Gateways. Establish gateways that proudly **POLICY NBE-2.2**

announce entry to Vallejo with high-quality, similarly

themed design and/or landscaping.

Update City regulations and establish design guidelines, as Action NRF-2.2A

needed, to improve key City gateways.

Support mural projects on freeway overpasses, and install Action NBF-2.2B

streetscape and landscape features and unifying signage to

enhance gateways.

POLICY NBE-2.3 Inviting, Compatible Design. Promote attractive

development that is compatible with surrounding uses.

Continue to utilize development approval conditions to achieve Action NBE-2.3A

> compatibility between nearby uses and scale and style of buildings, and to establish limitations on activities that could

create potential adverse effects.

Update City regulations to specify standards for moderate Action NBE-2.3B

> density, higher density, and mixed-use development that address quality of development and adequate transition to

adjacent lower-density residential uses.

Action NBE-2.3C Update City regulations to require high quality materials and

> coordinated, consistent design for signage, including business signs, street signs, public and institutional signs, and wayfinding

signs along local streets and trails.



REGIONAL DESTINATION

From Six Flags Discovery Kingdom to the Vallejo Naval & Historical Museum and the Mad Hatter Holiday Festival, Vallejo offers a wide range of attractions and activities for local residents and visitors from the wider region. A vibrant local arts scene and growing cultural offerings provide momentum for positive change downtown and throughout the community.

POLICY NBE-2.4	Play to Strengths. Capitalize on Vallejo's maritime
	tradition, higher education presence, and historic
	downtown to keep and attract land use activities that
	contribute positive energy to the community.
Action NBE-2.4A	Continue to use the Mare Island Specific Plan to guide development and conservation on Mare Island and support activities that contribute to the economic and social well-being

Action NBE-2.4B Continue to work with merchants, arts groups, historic preservation advocates, and local chambers of commerce to

of the community.

promote business and revitalization efforts in the

Downtown/Waterfront District.

Encourage and facilitate the location of maritime, life sciences, Action NBE-2.4C high-tech, and other emerging land uses in locations that will

foster synergy with Vallejo's higher educational institutions.

POLICY NBE-2.5 Regional Retail and Entertainment. Support a thriving

mix of regional retail and entertainment uses near

Interstate 80.

Work with property owners in the Northgate Area to retain and Action NBE-2.5A attract businesses that cater both to local residents and regional shoppers, including through circulation and wayfinding improvements.

Action NBE-2.5B Meet regularly with Six Flags management to identify opportunities for City involvement to help support visitor

experiences at the park.

POLICY NBE-2.6 Center for Arts and Creativity. Attract more artists and

entrepreneurs to live and work in Vallejo.

Coordinate with arts, merchant, and neighborhood groups to Action NBF-2.6A

promote Vallejo as a great place to live and work as an artist.

Action NBE-2.6B Work with private interests to seek funding to assist

development projects that would rehabilitate existing buildings

for arts uses where economically feasible.

Update City regulations to allow and encourage art studios, Action NBF-2.6C

galleries, community arts spaces, and performing arts and

nightlife venues in appropriate locations.

Study the feasibility of offering incentives for development that Action NBF-2.6D

provides affordable opportunities for housing and studio spaces

for artists and creative workers in the Downtown/Waterfront

District.

GROWTH MANAGEMENT

Attracting more residents, businesses, and visitors to Vallejo requires strategic planning. Growth management refers to ways to ensure that adequate services and infrastructure will be available to serve increased demand, and that quality of life will be enhanced in the community. Locating jobs and housing near transit is one strategy for minimizing impacts on the roadway network. Balancing the number of jobs and housing units in the community can also ease the burden on the transportation system. As growth takes place, regularly monitoring the progress of the General Plan actions will help ensure that benefits are shared communitywide and that impacts can be mitigated.

POLICY NBE-2.7 Jobs-Housing Balance. Match the levels of employment

and housing opportunities locally.

Update City regulations to ensure housing opportunities in close Action NBE-2.7A

proximity to employment centers and transit, including near the

Ferry Terminal and Vallejo Transit Station.

Infill Development. Promote infill development targets **POLICY NBE-2.8**

> vacant and underutilized sites for community-desired and enhancing uses that is compatible with surrounding

uses.

Identify sites suitable for redevelopment; work with property Action NRF-2.8A

> owners to promote economically feasible and communitydesired uses that enhance and are compatible with the existing

urban fabric.

POLICY NBE-2.9

Public Service Provision. Ensure that private development provides sufficient funding for infrastructure and public services to support the development.

Action NBE-2.9A

Require fiscal impact analyses, as appropriate, for development proposals in order to evaluate public facility needs and costs, and the revenue likely to be generated by that development.

Action NBE-2.9B

Continue to facilitate establishment of assessment districts to finance and maintain public facility improvements.

Action NBE-2.9C

Maintain and update a list of potential, proposed, and approved projects in the city, and report annually the number of housing units and the amount of non-residential development constructed or rehabilitated.



Periodically update nexus studies and adjust development Action NBE-2.9D

> impact fees as may be needed to ensure that there is sufficient funding for the infrastructure and public services needed to

support growth.

Action NBE-2.9E Engage the Vallejo City Unified School District (VCUSD) in the

review of major new residential development projects to ensure

that adequate school facilities are or will be available to

accommodate new students.

GOAL NBE-3

Pride in Identity: Nurture distinct districts and neighborhoods that contribute to a sense of local pride. **33**

The land use planning framework for this plan, described in Chapter 2, promotes a mosaic of places and experiences throughout Vallejo. The neighborhoods, districts, employment centers, gateways, and corridors of the city each promote a sense of place and build pride in Vallejo's identity.

DOWNTOWN/WATERFRONT

The Downtown/Waterfront is the traditional heart of the community that grew across the strait from the Naval Shipyard. Today, its historic streets and buildings are

attracting artists and entrepreneurs, while the Ferry Terminal and newly completed Transit Center connect the area to the wider region. The walkable network of linear streets and public spaces downtown is just a stone's throw from the iconic waterfront, adding to the charm of this part of town. While the downtown/waterfront is the subject of the Downtown Specific Plan and the Waterfront Planned Development Master Plan, the following additional policies and actions are intended to help build sense of place and strengthen Vallejo's image as a river and bay city.

POLICY NBE-3.1

Catalyst Projects. Accelerate investment in the Downtown/Waterfront that will generate prosperity throughout Vallejo.

Action NRF-3.1A

Develop criteria for evaluating proposed development, based on economic development objectives.



Action NBE-3.1B	Continue the use of residential density bonuses to incentivize or fund the construction of public benefits, such as plazas, open space, and public art.
Action NBE-3.1C	Continue to provide public improvements in the Downtown/Waterfront District so the built environment continues to attract investors, developers, shoppers, and new residents.
Action NBE-3.1D	Study and enhance critical linkages connecting downtown and the waterfront, including Capitol Street, Georgia Street, and Santa Clara Street, focusing on the integration of public realm improvements, building character, and land uses.
Action NBE-3.1E	Explore strategies to improve the market feasibility of the Central Waterfront, optimize its value, and enhance its urban design, transit, and pedestrian-oriented character.
POLICY NBE-3.2	Downtown Identity. Ensure that buildings and public spaces contribute to the visual identity of the Downtown/Waterfront District and complement the walkable character of the area.
Action NBE-3.2A	Continue to apply the Downtown and Waterfront Design Guidelines and require compliance with the Secretary of the Interior's Standards for designated historic resources.
Action NBE-3.2B	Continue to offer innovative programs to make interim use of vacant and underutilized spaces downtown, such as the Downtown Art Windows Project.

Action NBE-3.2C Allow pop-up retail and other creative uses of alleyways and underutilized properties to better connect downtown and the waterfront.

POLICY NBE-3.3 Entertainment. Promote a variety of retail, restaurant, and entertainment uses that bring economic vitality downtown, enhance the Downtown Arts District, and activate the pedestrian environment.

Action NBE-3.3A Continue to support the Central Core Restoration Corporation in administering the downtown Property and Business Improvement District.

Develop and implement a strategy to attract desired retailers to Action NBE-3.3B the Downtown/Waterfront District both in the near and long term.



Action NBE-3.3C POLICY NBE-3.4	Update City regulations to allow for outdoor dining, with appropriate consideration for public safety and potential conflicts with neighboring uses and activities. Local Art Scene. Promote arts and culture, and integrate public art and performances spaces into public and	POLICY NBE-3.5	Variety of Housing. Attract and encourage higher-density residential development that offers a range of housing options throughout the downtown area, including market rate housing, flexible work-live units, as well as student and senior housing.
Action NBE-3.4A	private development. Consider adopting a "percent for art" ordinance, requiring new development and redevelopment over an established threshold to incorporate public art or make an in lieu contribution to the	Action NBE-3.5A	Consult with downtown property owners to identify opportunities to facilitate redevelopment or rehabilitation of existing structures, including opportunities for consolidation of smaller lots.
Action NBE-3.4B	Public Art Project Fund. Sponsor mural projects for blank building walls in the Downtown/Waterfront District.	Action NBE-3.5B	Provide housing developers and home buyers with information on how to expand homeownership opportunities, including limited-equity components and Location-Efficient Mortgages.
Action NBE-3.4C	Continue to support the Downtown Arts & Entertainment District consistent with the Downtown Specific Plan.	Action NBE-3.5C	Study the feasibility of measures to stimulate mixed-use development, such as credit assurance, equity investment, and soft second loans.
		Action NBE-3.5D	Explore opportunities for transit-oriented development with major landowners, developers, and public agencies, including Water Emergency Transportation Authority (WETA) and Soltrans.
100		Action NBE-3.5E	Identify appropriate sites for a college campus or student union downtown.
		POLICY NBE-3.6	Start Up Space. Promote a variety of incubator and small office opportunities.

Action NBE-3.6A

Update City regulations to allow for office space with a component of pedestrian-related activity, such as medical offices, in vacant retail shop fronts, as appropriate.

OTHER DISTRICTS

In addition to the Downtown/Waterfront, three other distinct districts represent the diversity and range of opportunity in Vallejo: Solano360, North Gateway, and Mare Island. Solano360 is the subject of a specific plan adopted in 2013 for the Six Flags/County Fairground area that intends to complement the area's destination entertainment success with a revitalized County Fairgrounds – the "Fair of the Future", an iconic, region-serving public entertainment destination - with private mixed-use development. The North Gateway District, between Sonoma Boulevard and Broadway Street north of SR 37, offers an opportunity to capitalize on significant daily regional travel by both residents and visitors in a mixed-use district. Mare Island is also the subject of a specific plan (adopted 1999, amended 2005, and last amended 2013), the objectives of which have begun to materialize. The island is envisioned to diversify with opportunities to live work, shop, and play in close proximity, which is the overall goal of each of the city's districts.

Solano360. Achieve the objectives of the Solano360 **POLICY NBE-3.7** Specific Plan.

Action NBE-3.7A Implement Solano360 actions as resources allow.

POLICY NBE-3.8 North Gateway. Accelerate investment in the North Gateway area to achieve a mixed-use district that caters to both locals and regional travelers to Napa Valley.

Target business attraction strategies for the North Gateway that Action NBE-3.8A can take advantage of local commercial needs, as well as the

area's location at the entry to the wine country.

Mare Island Specific Plan. Achieve the objectives of the **POLICY NBE-3.9**

> Mare Island Specific Plan to foster a multi-use community with a balance of industrial, office,

commercial, residential, educational, recreation, cultural, and open space uses, meeting the needs of future

generations.

Action NBF-3.9A Working with Lennar Mare Island, continue to implement Mare

Island Specific Plan actions as resources allow.

Action NBF-3.9B Continue working with Lennar Mare Island to attract retail and

dining options on Mare Island.

Seek funding to improve pedestrian and transit connections on Action NRF-3 9C

Mare Island, including connections to the Mare Island Ferry

Terminal.

EMPLOYMENT CENTERS

Vallejo's three main employment centers are located on Mare Island; south of downtown between Sonoma Boulevard and Curtola Parkway; and along Sonoma Boulevard and Broadway Street between Redwood Street and SR 37. Each center is anchored by a cluster of key businesses, and each has room for growth. They are all well-served by transportation infrastructure with easy access to regional roadways and ferry or bus service. Employment is the primary activity in each of these areas. Shops and services that cater to the daily needs of employees can also contribute to the character of these areas.

POLICY NBE-3.10	Curtola Employment Center. Strengthen and grow the employment cluster directly south of the downtown area.
Action NBE-3.10A	Update City regulations to allow for accessory and secondary activities that support the local workforce in the Curtola Employment District such as banks, cafes, printers, and office supply stores.
Action NBE-3.10B	Attract a mix of uses, such as multi-family housing, student housing, or a corporate or educational campus, to the Cityowned south waterfront site that support the vitality of the Curtola Employment Center.
POLICY NBE-3.11	Mare Island. Support industrial, office, and retail uses as envisioned in the Mare Island Specific Plan.
Action NBE-3.11A	Pursue redevelopment of North Mare Island with job-generating uses as a near-term priority.
Action NBE-3.11B	Collaborate with Lennar Mare Island to facilitate development and redevelopment of its holdings on Mare Island pursuant to the development agreement for that land.
Action NBE-3.11C	Manage the community services district on the island in a manner that provides necessary services and transparent fiscal practices.
Action NBE-3.11D	Seek funding from federal, State and other sources to complete the implementation of the Mare Island Specific Plan, including

the planned open space areas.

POLICY NBE-3.12 Sonoma-Broadway District. Foster a mixed-use employment district well-served by transit in the area surrounding Kaiser Permanente and Soltrans properties.

Explore opportunities for transit-oriented development (i.e., Action NBE-3.12A Urban Village) near the Sereno Transit Center in collaboration with Soltrans and adjacent property owners.

RESIDENTIAL NEIGHBORHOODS

Vallejo's residential neighborhoods fan out from the downtown area, comprising the majority of the urbanized area of the city. Closer to the Downtown/Waterfront District, homes are built on a linear, walkable street grid. These neighborhoods are characterized primarily by single-family homes, but there are some smaller scale apartment buildings as well as duplexes and fourplexes mixed among them. There are many historic homes in this part of town, concentrated in the Saint Vincent's Hill Historic District and Vallejo Old City Historic District.

Further from the center, Vallejo's neighborhoods have a more suburban development pattern. Particularly in postwar subdivisions east of Interstate 80, homes are constructed on curvilinear streets. These neighborhoods are predominantly characterized by single-family homes, although there are some multi-family developments adjacent to shopping centers. On Mare Island, duplexes that formerly housed naval personnel line one side of Azuar Drive, while charming new neighborhoods with tree-lined streets and new urbanist style homes flank Flagship Drive.

The following policies and actions are intended to preserve and enhance the quality of Vallejo's neighborhoods.

POLICY NBE-3.13 Neighborhood Character. Preserve the character of existing single-family residential neighborhoods.

Continue to carefully review development proposals to preclude Action NBE-3.13A substantial increases in density and new land uses in order to minimize the impact to the character of existing single-family neighborhoods.

Continue to allow a mix of housing types along the Action NBE-3.13B interconnected linear street grid that contributes to the charm and walkability of Vallejo's central residential neighborhoods, where appropriate.

> Continue to allow small group homes for disabled persons and seniors in all residential zones, consistent with State housing law, and continue to allow large group homes and large family daycare facilities, subject to use permit requirements that minimize impacts to neighborhoods.

Continue to permit home-based businesses in residential neighborhoods, provided that off-site impacts are minimized and the residential nature of structures and their surroundings is not compromised.

Consistent with the CPTED policies and quidelines, update City regulations to require that fences, and other safety and privacy features are aesthetically compatible with each other, adjacent structures, neighborhood context, and pedestrian, bicycle, and vehicle safetv.



CENTRAL CORRIDOR/NEIGHBORHOOD CORRIDORS

Corridors serve as a connecting function among all of the elements of the city's structure and tie the community together. They pass through residential neighborhoods, linking residents to key destinations around town. Each corridor also functions as a local destination for nearby residents, serving as a neighborhood "main street" where people run errands, hold festivals, and meet friends and neighbors. Concentrating activities and uses at key intersections and other locations create "urban villages", where corridors provide safe, convenient connections for transit, bicycling, and walking, and offer a range of housing options.

Action NBF-3.13C

Action NBF-3.13D

Action NBE-3.13E

POLICY NBE-3.14 Neighborhood Corridors. Connect the community with mixed-use corridors that function as neighborhood main streets for adjacent residential areas.

Action NRF-3.14R

Action NBE-3.14C

Work with property owners to develop corridor-specific Action NBE-3.14A strategies for attracting and retaining businesses that will provide synergistic opportunities and improve the availability of goods and services within and adjacent to specific neighborhoods.

> Update City regulations to incorporate standards for activating corridors, including standards for the placement of doors and windows.

Identify key intersections, other locations, and catalyst sites along neighborhood corridors and work with property owners to facilitate development of urban villages at these locations with shops, services, and housing.

Use the Sonoma Boulevard Specific Plan to guide development Action NRF-3.14D and redevelopment along the Central Corridor.

Update City regulations to require that corridors are designed Action NBE-3.14E as "complete streets" with wide sidewalks, street furniture and trees, bicycle lanes, crosswalks and bus turnouts to make it easy, safe, and enjoyable to get around by any mode of transportation.



GOAL NBE-4

Iconic Waterfront: Make the waterfront a centerpiece of the community and the region. **33**

Vallejo's waterfront extends from Dillon Point along the Carquinez Strait, up both sides of Mare Island Strait, and along the Napa River past White Slough to the northern City limit. Throughout the city's history, the waterfront has played a pivotal role in the life of the community, and today it remains a valuable natural resource and public amenity. Preserving and enhancing the waterfront is integral for the social and economic well-being of Vallejo.

COMMUNITY ENHANCING USES

The waterfront plays many roles along its length. It provides habitat for plant, animal and fish species, and access to nature for the residents of the city. It's a driver of the local economy as well, particularly along the western shore of Mare Island where jobgenerating industrial uses are concentrated, but also along the eastern shoreline, where the Ferry Building and Municipal Marina are located. At River Park, Glen Cove and other points along its length, the waterfront provides recreational opportunities for boating, hiking, and picnicking. The central and northern waterfronts, which runs along the eastern shoreline from Curtola Parkway to the Mare Island Causeway also hosts festivals and celebrations, serving as a focus for community life.

POLICY NBE-4.1	Waterfront Focus. Prioritize public access and
	recreational and water-dependent uses along the
	waterfront while minimizing adverse effects on the
	natural environment.

Incorporate existing plans, including the Mare Island Specific
Plan and Waterfront Planned Development Master Plan, into a
comprehensive, integrated vision for both sides of the Mare
Island Strait south of State Route 37, focusing on waterfront
access and amenities.

Action NBE-4.1B	Investigate and provide access to places for in-water
	recreational activities and for commercial and recreational
	small crafts, such as water taxis, canoes, and kayaks.

n NBE-4.1C	Collaborate with private sector partners on redevelopment of
	the waterfront on both sides of Mare Island Strait, consistent
	with existing plans and agreements.

Action NBE-4.1D	Update City regulations to emphasize mixed-use development along the central waterfront, on the east side of Mare Island Way that enhance connections between downtown and the waterfront.
POLICY NBE-4.2	Waterfront Open Space. Activate waterfront open spaces adjacent to downtown Vallejo.
Action NBE-4.2A	Work with local and regional economic agencies and groups to attract business and activities that will bring local residents, families, and visitors to the waterfront regularly.
Action NBE-4.2B	Sponsor activities, programs, and temporary events for community members and visitors that activate the waterfront on both sides of Mare Island Strait.
Action NBE-4.2C	Encourage temporary uses such as food trucks, vendors, and festivals.

spaces, and public art.

Install amenities such as playscapes, exercise equipment, picnic

ACCESS AND CONNECTIVITY

Action NBF-4.2D

Public access to the waterfront is a basic foundation of shoreline planning around San Francisco Bay. The San Francisco Bay Conservation and Development Commission (BCDC), which regulates new development within the first 100 feet inland from the Bay shoreline, has established public access design guidelines that seek to maximize public access to the water, encourage water-oriented uses, and protect valuable environmental resources along the shoreline. The City has also adopted Waterfront

Action

Action NBE-4.1A

Design Guidelines to guide public and private investments along the waterfront between Solano Avenue and the Mare Island Causeway.

An important waterfront project will be the development of a promenade and trail along the eastern shoreline of Mare Island Strait. Envisioned as a natural trail with scenic pause points at its extremities in the central waterfront area adjacent to downtown, the promenade would connect a series of public green spaces with recreational amenities for families and children. The central waterfront promenade would be a true community amenity, integral to Vallejo's sense of place.

POLICY NBE-4.3	Trails. Support development and implementation of a
	comprehensive plan for trails that provides access to the

waterfront.

Facilitate development of a promenade and trail, along the Action NBE-4.3A

> waterfront or as close to the waterfront as feasible, extending from the Zampa Bridge in South Vallejo north to River Park and

White Slough.

Identify priority scenic views and points of interest along the Action NRF-4.3B

waterfront and potential connections to surrounding

destinations.

Seek funding for infrastructure improvements, landscaping, and Action NBF-4.3C

> outdoor amenities to increase pedestrian, bike, and transit access to the water and build linkages to downtown Vallejo.

Visual Continuity. Foster a cohesive and distinctive visual **POLICY NBE-4.4**

experience along the waterfront.

Continue to use the Waterfront Design Guidelines to guide Action NBE-4.4A

public and private investments along the waterfront between

Solano Avenue and the Mare Island Causeway.

Action NBE-4.4B Continue to use BCDC Public Access Design Guidelines in

reviewing waterfront development proposals.

POLICY NBF-4.5 Waterfront Stewardship. Manage commercial areas of

the waterfront so as to contribute to the overall

sustainable fiscal health of the City.

Action NRF-4.5A Create a phased Waterfront Capital Improvement Program that

identifies projects and estimates operational and maintenance

costs.

GOAL NBE-5

Hazard Protection: Protect life and property from natural and human-made hazards.

Every general plan in California must address natural and human-made hazards and dangers to identify the potential risk of death, injuries, property damage, and economic and social dislocation resulting from fires, floods, earthquakes, landslides, and other events. The following policies and actions are intended to promote public safety and reduce the risk of hazards.

PREPAREDNESS

Like much of the Bay Area, Vallejo is vulnerable to seismic activity due to the presence of several active faults in the region. In California, the Alquist-Priolo Act requires the identification of active faults and the establishment of earthquake fault zones around them so that communities can plan land use to avoid these areas. There are no Alguist-Priolo fault zones in Vallejo. The closest and most prominent active faults are the Rodgers Creek Fault and the Concord-Green Valley Fault, whose nearest approaches lie approximately five miles from the Vallejo city limit. There are some more minor potentially active faults that run through the Planning Area, including the Franklin Fault and the Southhampton Fault, as shown on Map NBE-3. According to the US Geological Survey (USGS), no historical seismic events have been attributed to these faults.

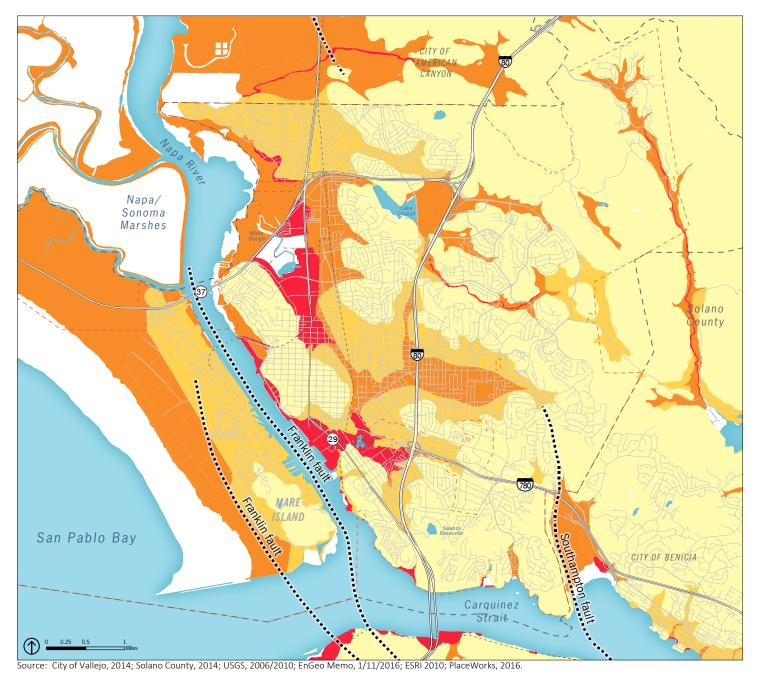
The probability of a magnitude 6.7 or greater earthquake prior to the year 2036 in the Bay Area is considered to be 63 percent, according to USGS estimates, with the probability of an event of this magnitude estimated at 31 percent on the Rodgers Creek-Hayward Fault and 3 percent for the Green Valley-Concord Fault. Earthquakes of this magnitude can create ground accelerations severe enough to cause major damage to structures and foundations not designed to resist the forces generated by earthquakes. Underground utility lines are also susceptible where they lack sufficient flexibility to accommodate the seismic ground motion. With a seismic event of this magnitude, most parts of Vallejo are expected to experience "very strong" shaking.

Under certain circumstances, ground shaking can temporarily transform an otherwise solid, granular material to a fluid state. This process is known as liquefaction, and generally occurs in areas with moist, fine-grained sediment or fill. Liquefaction is a serious hazard because it can cause buildings to subside and suffer major structural damage. Liquefaction is most often triggered by seismic shaking, but it can also be caused by improper grading, landslides, or other factors. Parts of the planning area are susceptible to liquefaction are shown on Map NBE-4. With proper foundation design and adherence to building code standards, development in these areas can still safely occur.

Mapped landslide zones in Vallejo are almost exclusively found on steeper hillsides in the northeast part of the community, such as the areas near Sulphur Springs Mountain, although smaller, isolated landslides have also been documented in the low hills at the south end of Mare Island as well as the steep, west-facing slopes of Carquinez Heights east of the Napa River. Due to the differences in the physical characteristics of slope materials, some superficially similar areas may differ widely in terms of landslide hazard potential. For this reason, site-specific geotechnical analyses are considered essential to the accurate assessment of landslide hazard risk at a given location.

Map NBE-4 shows Fire Hazard Severity Zones in the Planning Area, based on topography, weather and fuel classification. State Responsibility Areas (SRA) indicate areas where the State has fiscal responsibility and can charge fees to support fire prevention, while Local Responsibility Areas show where the City of Vallejo has fiscal responsibility. There are no Very High Fire Hazard Areas in or adjacent to Vallejo.

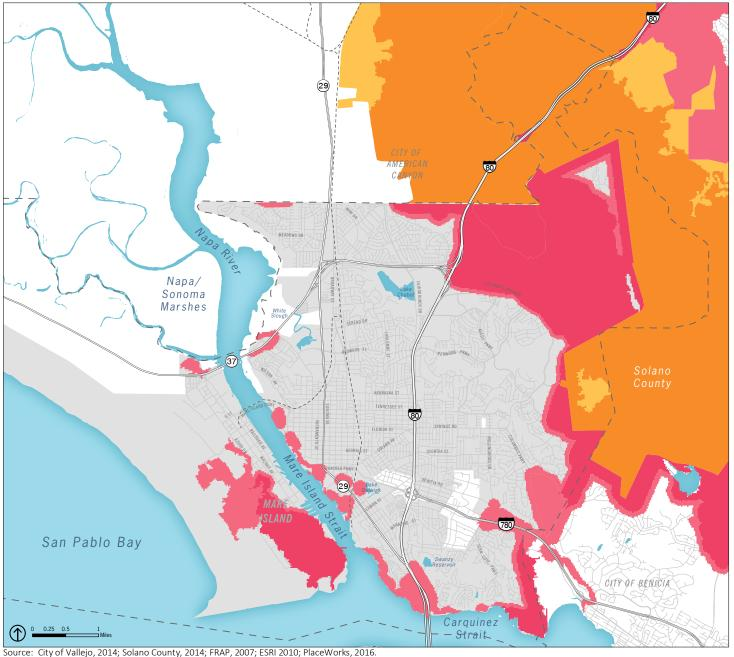




MAP NBE-3 Earthquake and Liquefaction Hazard Zones



Disclaimer: Maps depict the regional distribution of Quaternary surficial deposits and relative liquefaction susceptability zones in the central San Francisco Bay area and are appropriate for planning purposes. The maps lack the necessary resolution, however, for site-specific conclusions or design.



MAP NBE-4 Wildfire Risk Areas

State Responsibility Area Moderate Vallejo Local Responsibility Area Moderate Vallejo City Limit Sphere of Influence (SOI)

---- Railroad

Grassland areas along the eastern perimeter of the city and on the southern portion of Mare Island have High Fire Hazard classification, although wildfire risk with this type of vegetative cover is more easily controlled through preventive weed abatement measures than in places with heavier brush and more trees. Areas of wildland/urban interface, where high-value structures such as homes meet highly flammable native vegetation, are more vulnerable and, as a result of serious wildland fires throughout the state in recent years, are more stringently subject to fire-prevention regulations on development.

The City and Solano County coordinate for response in emergency situations. The City and the County have adopted separate but consistent Emergency Operations Plans used for pre-emergency planning and emergency response to natural and human-made disasters. Additionally, the Vallejo Fire Department offers Citizens Emergency Response Training (CERT) to community members for disaster preparedness.

POLICY NBE-5.1	Event Readiness. Prepare sufficiently for major events to enable quick and effective response.
Action NBE-5.1A	Periodically update the City's Local Hazard Mitigation Plan as well as the Emergency Management Plan, including by ensuring consistency with the Solano County Emergency Operations Plan.
Action NBE-5.1B	Conduct regular emergency response training exercises.
Action NBE-5.1C	Coordinate with emergency response agencies, nearby cities, community groups, and private enterprise in developing comprehensive disaster preparedness, assistance, and post-disaster recovery plans.

Action NBE-5.1D	Collaborate with the Greater Vallejo Recreation District, Solano Land Trust, and other public agencies to ensure that open spaces are maintained so that ground fuels do not promote the spread of wildfire.
Action NBE-5.1E	Periodically update the City's Capital Improvement Program to include improvements that will expedite emergency response.
Action NBE-5.1F	Work with local gas, electric, cable, water, sewer, and other utility providers to help and ensure their ability to function (or be quickly restored) following an outage.
POLICY NBE-5.2	Community Preparedness. Increase public awareness of City emergency preparedness programs and resources.
Action NBE-5.2A	Continue to provide Community Emergency Response Team (CERT) training to residents and business community members.
POLICY NBE-5.3	Health and Safety Codes. Enforce development regulations and building code requirements to protect residents, businesses, and employees from flooding, liquefaction, earthquakes, fires, and other hazards.

Action NBE-5.3A

Action NBE-5.3B

Health and Safety Codes. Enforce development regulations and building code requirements to protect residents, businesses, and employees from flooding, liquefaction, earthquakes, fires, and other hazards.

Periodically revise construction codes and regulations to incorporate the latest information and technology related to natural hazards such as earthquakes and flooding.

Continue to require development to comply with building and safety codes and continue to route plans and drawings to all relevant City departments for review.

POLICY NBE-5.4	Project Location and Design. Prohibit development in any area where it is determined that the potential risk from natural hazards cannot be mitigated to acceptable	Action NBE-5.4D	Locate public facilities that are critical to health and safety (such as police and fire stations, and water and sewer facilities) so as to minimize potential impacts from hazards.
Action NBE-5.4A	levels. Continue to require geotechnical studies for land use proposals to determine engineering measures that may be necessary to	Action NBE-5.4E	Work with property owners to facilitate the retrofitting of existing structures to reduce the potential for damage during earthquakes.
	adequately mitigate any seismic, flooding, sea level rise, landslide, erosion, or related risk.	POLICY NBE-5.5	Hazard Awareness. Promote public awareness of hazards and resources available to help property and business
Action NBE-5.4B	Continue to require drainage and erosion control measures for landslide-prone or geologically hazardous hillside areas to minimize risks to downhill areas.	Action NBE-5.5A	owners improve safety and prepare for emergencies. Continue to partner with neighborhood and community organizations to conduct emergency preparedness exercises.
Action NBE-5.4C	Continue to use the development review process to ensure that development is planned and constructed to resist the encroachment of uncontrolled fire.	Action NBE-5.5B	Update "high fire hazard severity zone" maps as necessary and provide landowners with information on minimum defensible space requirements for development in affected areas.



FLOOD CONTROL

A major portion of Vallejo's western boundary consists of low-lying mud flats and marshlands adjacent to the Napa River. Although much of the area within the historic floodplain has been filled and/or diked, some areas are still subject to seasonal flooding. The levees were constructed at the turn of the 20th century when the practice of reclaiming wetlands for agriculture was common throughout the Bay Area. The area around White Slough was once protected by levees; however, the levees were breached in the 1960s and again in the 1970s when the Napa River flooded. After the second of these storm cycles, the levees were not repaired and the area was inundated by tidal flows, creating the wetlands that exist today. Heavy rains and high

tides have also caused historic flooding around Lake Dalwigk and in the floodplain around Nebraska and Sutter-Napa Streets.

The Federal Emergency Management Agency (FEMA) maps areas at risk of inundation in the event of a 100-year flood, which has a 1 percent chance of occurring in any given year, and a 500-year flood, where the risk of flooding is 0.2 percent in a given year. FEMA flood risk areas are shown on Map NBE-5. Construction within flood hazard zones is restricted by the provisions of the Vallejo municipal code, and the City participates in FEMA's National Flood Insurance Program (NFIP), providing subsidized flood insurance to property owners. The City cooperates on flood control planning with the Vallejo Sanitation and Flood Control District (VSFCD), which operates and maintains the storm drain system that helps protect the community from flooding. Statewide regulations require new development projects and redevelopment projects to treat stormwater and reduce runoff.

Map NBE-5 also shows the inundation areas for four dammed reservoirs owned and operated by the City of Vallejo: Lake Chabot, Summit Reservoir, Swanzy Lake, and Fleming Hill No. 2 Reservoir. The California Division of Safety of Dams (DSOD) inspects each dam on an annual basis to ensure the dam is safe and performing as intended. The dams have been assessed for seismic stability and are projected to withstand the maximum credible earthquake. The probability of local dam failure is extremely low, and Vallejo has never been impacted by a major dam failure.

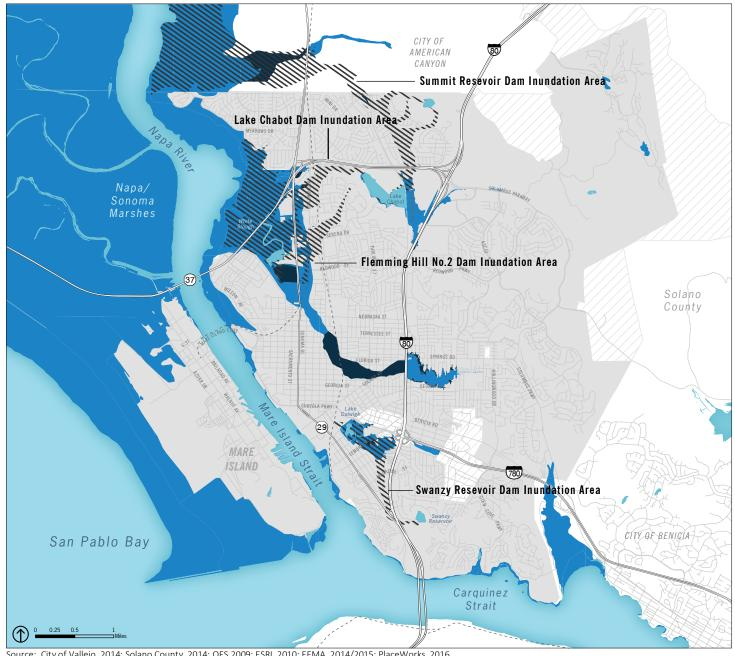
BCDC has identified areas in Vallejo that may be affected by sea level rise of 55 inches by 2100, as shown on Map NBE-6. Given local elevation, most of Vallejo is not susceptible, but some areas near White Slough and on the South Waterfront could be flooded. Most shoreline damage from flooding will occur as a result of storm activity in combination with higher sea levels. BCDC requires that shoreline protection projects, such as levees and seawalls, be designed to withstand the effects of projected sea level rise and be integrated with adjacent shoreline protection. Whenever feasible, projects

must integrate hard shoreline protection structures with natural features, such as marsh or upland vegetation, that enhance the Bay ecosystem. BCDC also requires risk assessments for projects within 100 feet of the shoreline; however, as a matter of best practice, development within areas susceptible to sea rise should be designed for resilience.

DOLLCV NDE E 6

Flood Control Planning Protect the community from

POLICY NBE-5.6	Flood Control Planning. Protect the community from potential flood events.
Action NBE-5.6A	Maintain up-to-date Flood Insurance Rate Maps for use in planning and public works decisions.
Action NBE-5.6B	Collaborate with the Vallejo Sanitation and Flood Control District (VSFCD) and Solano County Water Agency (SCWA) to implement comprehensive flood control planning.
Action NBE-5.6C	Continue to refer projects in flood prone areas to the VSFCD for review and comment.
Action NBE-5.6D	Continue to enforce City regulations that prohibit development, grading, and land modification activities that would adversely affect the local drainage system or create unacceptable erosion impacts.
Action NBE-5.6E	Continue to require that new or modified structures within the 100-year floodplain comply with the City's Flood Management Regulations, including elevation of building pads above the floodplain and flood-proofing of buildings, and continue to prohibit permanent structures in designated floodways.
Action NBE-5.6F	Work with FEMA to evaluate levees on the western side of Mare Island to enhance the embankments, as necessary.



MAP NBE-5 Flood Zones and Dam **Inundation Areas**

100-Year Flood Zone



500-Year Flood Zone



Dam Inundation Areas



Railroad

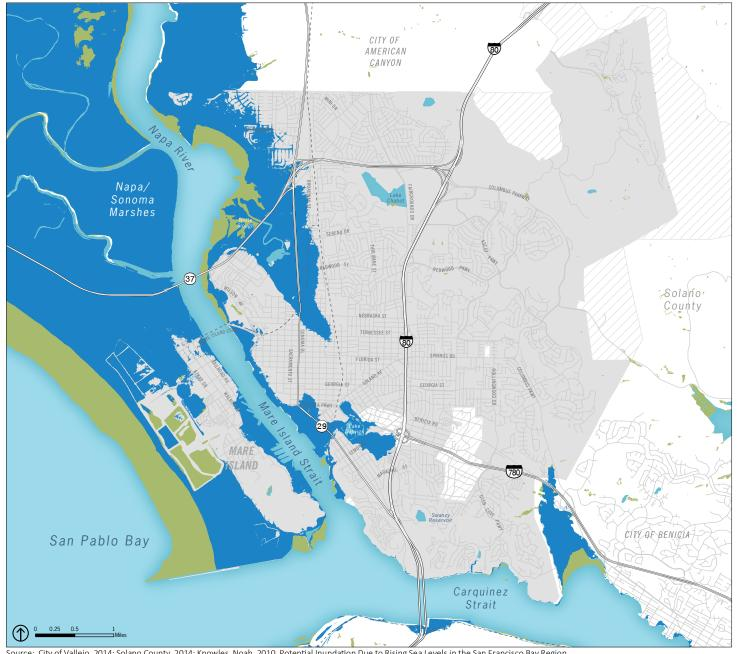


Vallejo City Limit



Sphere of Influence (SOI)

Source: City of Vallejo, 2014; Solano County, 2014; OES,2009; ESRI, 2010; FEMA, 2014/2015; PlaceWorks, 2016.



MAP NBE-6 Projected Sea Level Rise

Area vulnerable to a projected 55-inch sea level rise by 2100 (100-year recurrence level)

Vallejo City Limit

Sphere of Influence (SOI)

---- Railroad

Wetland

Disclaimer: Inundation data does not account for existing shoreline protection or wave activity. This map is for informational purposes only. Users, by their use, agree to hold harmless and blameless the Association of Bay Area Governments along with the State of California and its representatives and its agents for any liability associated with its use in any form. The maps and data shall not be used to assess actual coastal hazards, insurance requirements, or property values or be used in lieu of Flood Insurance Rate Maps issued by the Federal Emergency Management Agency (FEMA).

Source: City of Vallejo, 2014; Solano County, 2014; Knowles, Noah. 2010. Potential Inundation Due to Rising Sea Levels in the San Francisco Bay Region. San Francisco Estuary and Watershed Science, 8:1. Available at http://escholarship.org/uc/search?entity=jmie_sfews;volume=8;issue=1. Data from website: http://cascade.wr.usgs.gov; ESRI, 2010; PlaceWorks, 2016.

POLICY NBE-5.7 Design for Stormwater Control. Encourage new development and redevelopment to minimize the area of new roofs and paving. Provide informational materials that promote the use of Action NBE-5.7A permeable materials for driveways, streets, parking lots, sidewalks, and plazas. Action NBE-5.7B Continue to manage and maintain City-owned storm drainage infrastructure to avoid flooding and reduce the negative effects of stormwater runoff.

Dam Safety. Ensure that City-operated dams are properly **POLICY NBE-5.8** maintained through regular inspections, and take precautions necessary to protect Vallejo properties from related flood hazards in the event of dam failure.

> Work with the California Division of Dams (CDOD) and California Office of Emergency Services (CalOES) in the update of dam inundation maps and Emergency Action Plans (EAPs), as needed, for the dams operated by the City of Vallejo.

Sea Level Rise. Plan for sea level rise and participate in **POLICY NBE-5.9** regional adaptation efforts for areas of Vallejo at risk from sea level rise.

Action NBF-5.9A For City underground utilities, use materials that are more resistant to corrosion from saltwater intrusion.

Action NRF-5.9B Seek funding to develop and implement sea level rise adaptation strategies and projects.

Action NBE-5.9C

In consultation with Solano County and the San Francisco Bay Conservation and Development Commission (BCDC), develop a Sea Level Rise Strategy that identifies properties and resources susceptible to sea level rise and includes protection and adaptation strategies, based on the latest sea level rise planning quidance from the State.

HAZARDOUS MATERIALS

Federal, State, and local laws regulate the production, storage, handling, and disposal of hazardous materials and waste. These are materials that pose a significant hazard to human health and safety or to the environment, including industrial wastes, pesticides, radioactive wastes, asbestos, and combustible fuels. Hazardous materials commonly used in the home include garden pesticides, waste oil, paint supplies, car batteries, and pool chemicals. Limited quantities of household hazardous waste may be transported to and dropped off at a recycling center.

Both the State and the federal government require businesses that store or handle hazardous materials to comply with inventory and reporting programs. Businesses that store more than 55 gallons of hazardous liquids, 500 pounds of solids, or 200 cubic feet of compressed gases must also file an annual business plan to establish incident prevention measures, hazardous-materials handling protocols, and emergency response and evacuation procedures.

Although hazardous materials are carefully regulated today, past activities have left several contaminated sites in Vallejo, and there are others where contamination is suspected and investigation is underway. Contamination has resulted from leaking underground storage tanks, disposal of hazardous materials, and various past industrial practices. The potential for accidents and spills means that the City must strive to reduce risks and be prepared for emergencies. The California Department of Toxic Substances Control (DTSC) oversees the environmental cleanup of

Action NBE-5.8A

contaminated sites. On Mare Island, master developer Lennar Mare Island and the Navy under DTSC oversight continue to clean and remediate the former shipyard for residential, industrial, and commercial use. The Mare Island Restoration Advisory Board (RAB), consisting of members from the Navy, the local community, local business, regulatory agencies, and special interest groups, offers a forum for information sharing and community input into the environmental cleanup process.

POLICY NBE-5.10

Site Safety. Ensure that affected soil, groundwater, or buildings will not have the potential to adversely affect the environment or the health and safety of site occupants.

Action NBE-5.10A

Continue to require remediation of hazardous material releases from previous land uses as part of any redevelopment activities.

Action NBE-5.10B

Continue to require environmental site assessments stipulated by State and County regulations for potential hazardous material releases from prior uses and assessments for lead and asbestos present in building materials.



Action NBE-5.10C

Continue to work with the Navy, Lennar Mare Island, and the Mare Island Restoration Advisory Boards (RABs) to prioritize the cleanup of remnant contamination on Mare Island and assure remedial actions are maintained.

Action NBE-5.10D

Seek funding and technical assistance to facilitate brownfield redevelopment, including federal Tax Incentives for brownfields sites, DTSC Revolving Loan Fund (RLF) Program, Cleanup Loans and Environmental Assistance to Neighborhoods (CLEAN) Loan Program, Brownfields Tax Incentives, and the U.S. Environmental Protection Agency (EPA) brownfields grant and loan programs.

POLICY NBE-5.11

Risk Reduction. Reduce the risk of hazardous materials. accidents, spills, and vapor releases, and minimize the effects of such incidents if they occur.

Action NBE-5.11A

Continue to require the preparation of Hazardous Materials Business Plans for new uses that will handle hazardous materials, including inventory of materials by type, quantities, and conditions of storage and transportation, assessment of potential hazards associated with the materials, and steps to be taken to minimize risks and in the event of a spill.

Action NBF-5.11B

Continue to require that businesses using hazardous materials maintain safe distances from sensitive uses, such as homes and schools.

Action NBF-5.11C

Work with appropriate State and federal agencies to designate and periodically update official routes for the transportation of hazardous materials.

Action NBE-5.11D	Continue to require compliance with all hazardous waste transport standards established by State and federal agencies.
Action NBE-5.11E	Continue to require that all facilities where hazardous materials are used, handled, or stored are designed and constructed to minimize the possibility of environmental contamination and off-site impacts.
Action NBE-5.11F	Collaborate with county, State, and federal agencies to ensure that facilities where hazardous materials are used, handled, or stored are regularly inspected and that applicable regulations are enforced.
POLICY NBE-5.12	Public Awareness. Ensure that residents and businesses can obtain up-to-date information about hazardous materials handling, storage, and regulations in the community.
Action NBE-5.12A	Publicize household hazardous waste collection events, and provide residents with information on safe disposal procedures for household waste such as paint, motor oil, and batteries.
Action NBE-5.12B	Enforce community disclosure (Right to Know) laws that inform property owners of the presence of hazardous materials nearby.
Action NBE-5.12C	Work with rail and waterborne cargo transporters and the California Public Utilities Commission (CPUC) to ensure safe conditions for the loading, unloading, and transport of hazardous materials through Vallejo.

NOISE

Noise can affect the way people live and work. Some types of noise are only shortterm irritants, like the pounding of a jackhammer or the whine of a leaf blower. These noise sources can generally be controlled through City noise regulations, including noise ordinances. However, noise from certain sources, such as freeways, roadways, aircraft, and railways that are permanent fixtures in the community can potentially diminish quality of life and detract from community character. To limit exposure to noise and to minimize adverse effects on sensitive receptors like homes and schools, land uses must be planned such that compatibility with noise sources can be achieved, and, where conflicts exist, noise reduction mitigation measures must be used.


State law requires general plans to use the Community Noise Equivalent Level (CNEL) or the Day/Night Average Sound Level (Ldn) to describe the community noise environment (in decibels, "dBA") and its effects on the population. Vallejo's land use compatibility standards for noise, described in Ldn, are summarized in Table NBE-1.

POLICY NBE-5.13 Noise Control. Ensure that noise does not affect quality of life in the community.

Action NBE-5.13A Continue to require that new noise-producing uses are located sufficiently far away from noise-sensitive receptors and/or include adequate noise mitigation, such as screening, barriers, sound enclosures, noise insulation, and/or restrictions on hours of operation.

Update City regulations to require that parking, loading, and Action NBE-5.13B shipping facilities and all associated mechanical equipment be located and designed to minimize potential noise and vibration impacts on residential neighborhoods.

TABLE NBE-1 California Land Use Compatibility for **Community Noise Environments**



Normally Acceptable:

Specified land use is satisfactory based upon the assumption that any buildings involved are of normal conventional construction, without any special noise insulation requirements.

Normally Unacceptable:

New construction or development should generally be discouraged. If new construction does proceed, a detailed analysis of the noise eduction requirements must be made and needed noise insulation features included in the design.

Conditionally Acceptable:

New construction or development should be undertaken only after a detailed analysis of the oise reduction requirements is made and the needed noise insulation features included in the design. Conventional construction, but with closed windows and fresh air supply systems or air conditioning will normally suffice.

Clearly Unacceptable:

New construction or development generally should not be undertaken.

Action NBE-5.13C

Update City regulations to restrict the allowable hours to between 7 AM and 7 PM on weekdays for construction, demolition, maintenance, and loading/unloading activities that may impact noise-sensitive land uses.

Action NBE-5.13D

Require proponents of mixed-use projects to notify potential residents that they may be affected by noise from adjacent/nearby commercial, retail, entertainment, and/or circulation components of the project.

POLICY NBE-5.14

Vibration Control. Ensure that vibration does not affect quality of life in the community.

Action NBE-5.14A

Update City regulations to establish quantified vibration level limits similar to commonly used quidelines found in the Federal Transit Administration document "Transit Noise and Vibration Impact Assessment" (2006).

POLICY NBE-5.15

Noise Compatibility Standards. Apply the General Plan noise and land use compatibility standards to all new residential, commercial, and mixed-use development and redevelopment.

Action NBF-5.15A

For new single-family residential projects, use a standard of 60 Ldn for exterior noise in private use areas, and require appropriate impact mitigation.

Action NBE-5.15B

For new multi-family residential projects, use a standard of 65 Ldn in outdoor areas, excluding balconies, and require appropriate impact mitigation.

Source: Governor's Office of Planning and Research, General Plan Guidelines, November 2003.

Action NBE-5.15C

For new mixed-use projects that include a residential component, use a standard of 65 Ldn in outdoor areas, excluding balconies, and require the design to minimize commercial noise intrusion into residential areas, including by separating residential areas from noise-generating sources such as mechanical equipment, entertainment facilities, gathering places, loading bays, parking lots, driveways, and trash enclosures to the extent reasonably feasible.

Action NBE-5.15D

Require maximum interior noise levels at 45 Ldn in all new residential units, and require appropriate impact mitigation.

Action NBF-5.15F

When approving new development, limit project-related noise increases to the following for permanent stationary and transportation-related noise sources:

- no more than 10 dB in non-residential areas:
- no more than 5 dB in residential areas where the withproject noise level is less than the maximum "normally acceptable" level in the Noise and Land Use Compatibility figure; and
- no more than 3 dB where the with-project noise level exceeds the "normally acceptable" level in Noise and Land Use Compatibility figure.

Action NBE-5.15F

Require acoustical studies with appropriate mitigation measures for projects that are likely to be exposed to noise levels that exceed the 'normally acceptable' standard and for any other projects that are likely to generate noise in excess of these standards.



- **Goal EET-1: Strong, Stable, and Diverse Economy:** Cultivate a strong, stable, and diverse local economy.
- **Goal EET-2: Good Jobs, Education, and Training:** Promote workforce development to build the local economy.
- Goal EET-3: Innovation, Entrepreneurship, and Successful Local Businesses: Foster innovation and entrepreneurship.
- **Goal EET-4: Sustainable Economic Development:** Pursue economic development that enhances equitable local wealth growth, improves quality of life, and respects the natural environment.

ECONOMY, EDUCATION, AND TRAINING

Prosperity for Vallejo means a local economy that creates well-paying jobs, revitalizes the downtown and neighborhoods, and grows revenues to pay for critical public services. The purpose of the Economy, Education, and Training chapter is to establish a framework under the General Plan that empowers Vallejo to undertake bold economic development, education, and training initiatives that will position Vallejo as an appealing location in the dynamic San Francisco Bay Area region.

Enhancing Vallejo's presence as an economic hub depends on retaining, supporting, and attracting a diverse range of businesses that will sustain the local economy despite the whims of market forces. It also requires preparing the local workforce for meaningful employment, including through professional and vocational programs for young Vallejoans. Finally, the city's success as an economic engine requires nurturing local innovation and entrepreneurial spirit, while ensuring that business activities benefit the community and the environment.

Vallejo's economic development and prosperity also involves a variety of initiatives addressed in Chapter 4, Nature and Built Environment and Chapter 6, Mobility, Transportation, and Connectivity. Where policies and actions in other chapters in the plan have co-benefits that will help achieve the goals of this chapter, connections with those chapters are highlighted and cross-referenced.



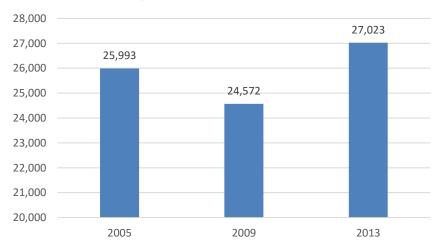


ECONOMIC PROFILE

Vallejo's economy has been steadily improving since the Great Recession, and Tables EET-1 through EET-4 illustrate this trend. Total employment, which is at more than 31,000 jobs in 2016, now exceeds the pre-recession peak level. Jobs are most plentiful in the health care, retail trade, government, accommodation and food services, and arts, entertainment, and recreation sectors. These industry sectors are also reflected in Vallejo's top employers, which are led by the Kaiser Permanente Medical Center.

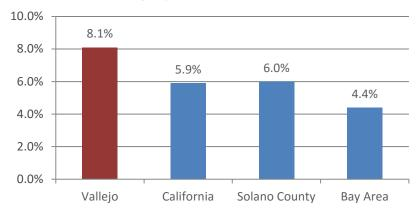
However, Vallejo's unemployment rate has remained high compared to Solano County, the Bay Area, and California. To address this, a focus on increasing educational and training opportunities for local residents and on helping existing local businesses grow is needed. In turn, a strengthened local employment pool and growing business community will attract new employers and bring more opportunity, helping to ensure that all Vallejoans have the capacity and opportunity to secure meaningful and gainful employment. Table EET-5 highlights the key actors helping achieve this goal in Vallejo.

TABLE EET-1 Vallejo Jobs Trends



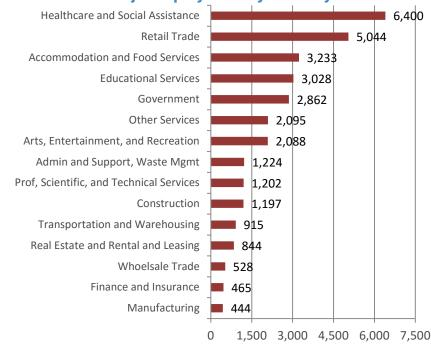
Source: BAE Urban Economics, Economic and Market Trends Report, January 2015.

TABLE EET-2 Unemployment Rates 2016



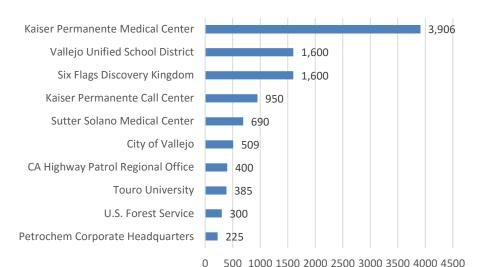
Source: California Economic Development Department, July 2016.

TABLE EET-3 Vallejo Employment by Industry Sector



Source: Info USA, May 2016.

TABLE EET-4 Top Vallejo Employers



Source: BAE Urban Economics, Economic and Market Trends Report, January 2015.

VALLEJO'S KEY ECONOMIC ASSETS

Vallejo has many attractive assets that it can use to expand its economy, create jobs, and restore fiscal health.

Strategic Location and Transportation

Vallejo has a strategic location, with excellent road, rail, and water connections to the surrounding region, including links to San Francisco and Sacramento via Interstate 80, the world-renowned Napa Valley wine country by Highway 29, Marin, and Sonoma counties through State Route (SR) 37, and central Contra Costa County by Interstates 780/680. For commuters and visitors alike, Vallejo offers high-speed catamaran ferry service direct to San Francisco and bus links to BART and Amtrak's Capitol Corridor

stations. Developing the central waterfront area around the ferry terminal and City Hall and the municipal marina further north will foster a walkable environment at the heart of the city with a vibrant mix of uses day and night, a bustling transit hub and significant open space improvements.

Downtown

Vallejo is fortunate to have a compact, human-scale, highly walkable downtown with many historic buildings within steps of its waterfront. New residential and commercial development on vacant and underutilized sites downtown can enhance the downtown's liveliness and vitality.

Waterfront

Cities across the world are leveraging their waterfronts to bring new energy, development, and new activities to reinvigorate the city and local economy. With approximately 10 miles of waterfront (plus Mare Island), Vallejo too has the opportunity to use its distinctive waterfront to strengthen the economy, revitalize downtown, and enable the community to prosper.

Mare Island

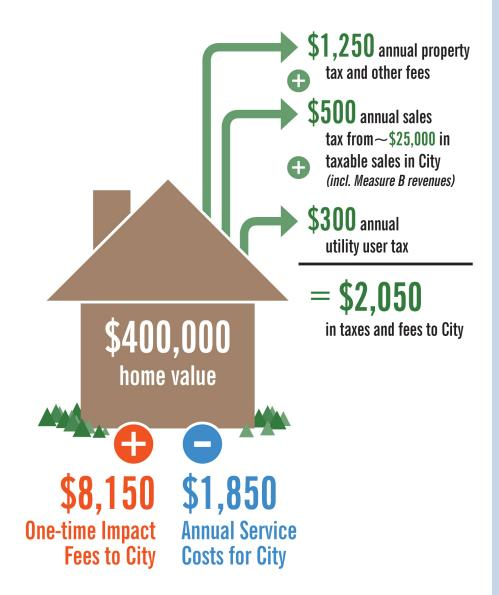
The 5,250-acre Mare Island contains a large inventory of buildings, commercial and industrial facilities, as well as land for new development. Mare Island's inventory of older industrial structures provide opportunities for adaptive reuse for a wide variety of commercial and industrial uses, including production, distribution, and repair ("PDR") uses, general manufacturing and assembly, artist spaces, green/clean tech, and more.

TABLE EET-5 Key Actors in Economic Development

Organization	Mission/Function
Central Core Restoration Corporation (CCRC)	Administration of the downtown Vallejo Property and Business Improvement District (PBID) through coordination with property and business owners, city agencies, and community organizations; promotes the area's economic well-being.
Downtown Action Committee	City-supported committee that organizes art-related programs and events in the Arts & Entertainment District; encourages restaurants, retail, and other establishments to locate in the District.
Leadership Vallejo	Educational program to train future business, government, and volunteer leaders.
Solano Black Chamber of Commerce (SBCC)	Member-supported business network organization providing resources and support to strengthen African American-owned business; advances the general development, prosperity, and success of Solano County.
Solano Business Development Center (SBDC)	Service center offering technical and managerial assistance for small businesses through personalized Business Advisory services; supports entrepreneurs to establish new and sustain existing businesses.
Solano Economic Development Corporation (SEDC)	Collaboration of private and public investors offering a central resource for business services; provides leadership for economic development marketing of the County and its seven cities.
Solano Filipino American Chamber of Commerce (FilAM Chamber)	Member-supported business network organization providing resources, including an incubator, for Filipino-American businesses and professionals; advances the general development, prosperity, and success in Solano County.
Solano Hispanic Chamber of Commerce (SHCC)	Member-supported business network organization providing resources and support to strengthen Hispanic-owned businesses; advances the general development, prosperity, and success of Solano County.
Vallejo Arts Alliance	Artist-led organization to create, promote and support an economically and culturally vibrant, healthy downtown and greater Vallejo.
Vallejo Community Arts Foundation (VCAF)	Non-profit organizing, facilitating, and advocating for Vallejo community participation in the arts; manages and designates community arts facilities and projects.
Vallejo Chamber of Commerce (VCC)	Member-supported business network organization providing a local source of business information and education; advances the commercial, industrial, civic, and general interests of the greater Vallejo area.
Vallejo Education & Business Alliance (VBA)	Alliance of local Chambers of Commerce focusing on issues of mutual interest, enhancing communication and coordination among community leaders within education, business and public policy sectors in order to expand educational opportunities for Vallejo residents.
Vallejo Main Street	Volunteer organization addressing the needs and inherent opportunities of businesses within Historic Old Town Vallejo; revitalizes and promotes the area as a commercial and cultural hub within a secure and progressive environment.
Visit Vallejo Source: City of Vallejo, 2016	Administration of the Vallejo Tourism Business Improvement District (VTBID) through supporting tourism in the greater Vallejo area; enhances the area's image as a desirable overnight destination.

Source: City of Vallejo, 2016.

FIGURE EET-1 FISCAL SUSTAINABILITY



Contributing to Fiscal Sustainability

Land use activities enabled by Propel Vallejo will play an important role in the City's fiscal sustainability, as estimated in the chart at left:

- Positive fiscal contribution. A fiscal analysis prepared as part of the planning process indicates that new development capacity approved under Propel Vallejo will have an overall net positive fiscal impact (e.g., more revenues are generated for Vallejo than expenditures on city services to provide services to new residents and businesses).
- Stimulating reinvestment and new development. This new general plan presents a fresh, forward-looking vision for the City and provides additional development opportunities reflecting market trends as well as an updated, pragmatic economic development strategy. Collectively, these efforts will enable Vallejo to leverage its assets for the purpose of expanding its economy and attracting new residents.
- Supporting catalytic projects. The new general plan provides a strong foundation for development of key catalytic projects like Lennar Mare Island, private development on the waterfront, and Solano360. Successful development of these projects will trigger additional investment in Vallejo and help grow the City's tax base.

Six Flags Discovery Kingdom and Solano 360

Vallejo is home to the 135-acre Six Flags Discovery Kingdom theme park that attracts over 1.5 million visitors annually. Nearby, Solano County, the City of Vallejo, and the County Fair Association have jointly prepared the Solano360 Specific Plan to transform the 149-acre Solano County Fairgrounds into a "Fair of the Future" with new entertainment theme destinations, shopping, and restaurants.

Corridors

Vallejo's key commercial corridors include Sonoma Boulevard, Springs Road, Tennessee Street, and Broadway Street. These arterial roadways connect Vallejo and offer shops and services that cater to the needs of residents and visitors from the region. Vacant and underutilized parcels along these corridors present an opportunity for redevelopment with commercial, residential, and recreational uses that can help revitalize the corridors and adjacent neighborhoods.



GOALS, POLICIES, AND ACTIONS

GOAL EET-1

Strong, Stable, and Diverse Economy: Cultivate a strong, stable, and diverse local economy.

Vallejo can build on its economic assets by enacting policies that support a strong and diverse local economy. The first step Vallejo can take is to support its existing and promising industry clusters such as manufacturing, healthcare and life sciences, tourism, and higher education. Arts and entertainment is also a driver for revitalization of the downtown. The second step is to market Vallejo as an affordable place for business, emphasizing the advantages it offers in terms of location, infrastructure, and workforce, and as a fun place to shop, dine, and visit. To grow its economy, the City will need to support economic development initiatives with quality public services, stable municipal budgets, and smart public infrastructure investments. The final step is to track progress in generating economic vitality through performance metrics and robust data and information systems.

BUILDING KEY INDUSTRY CLUSTERS

Business in the same industry sectors in close proximity to one another can act as major catalysts for economic development that spreads throughout the city.

Capitalizing on synergies between successful businesses already in Vallejo will strengthen their presence and attract complementary companies.		POLICY EET-1.2	Healthcare and Life Sciences. Retain, strengthen, and expand the health and life sciences cluster in Vallejo, in
POLICY EET-1.1	Premier Manufacturing Site. Make Vallejo a premier regional site for manufacturing, including basic and advanced fabrication, clean-tech, and green-tech industries.	Action EET-1.2A	part to also attract new related businesses. Partner with local educational institutions, including Solano Community College, California State University Maritime Academy, and Touro University, to expand health and life science educational and training opportunities in Vallejo.
Action EET-1.1A	Work with Solano Economic Development Corporation (EDC) to attract manufacturers in sectors such as food and beverage, lifescience, clean technology, green technology, and other industries that will provide high quality jobs.	Action EET-1.2B	Partner with Solano EDC, property owners, brokers, and developers to market sites that are suitable for life science manufacturing investment.
Action EET-1.1B	Prioritize North Mare Island for development, such as a manufacturing use, including facilitating infrastructure	Action EET-1.2C	Sustain strong relationships with Kaiser Permanente and Sutter Solano to support their continued growth and stability.
	investment and state and regional incentives for job creation.	POLICY EET-1.3	Visitor Destination. Make Vallejo an important visitor destination in the Bay Area.
		Action EET-1.3A	Collaborate with Visit Vallejo to enhance the tourism economy, including a multi-faceted strategy that includes arts, culture, history, lodging, and entertainment.
		Action EET-1.3B	Promote Vallejo's rich naval heritage and support development of a naval tourist attraction on Mare Island.
		Action EET-1.3C	Update City regulations to expand opportunities for lodging in the Downtown/Waterfront District.
		Action EET-1.3D	Collaborate with major land owners to recruit retailers, dining establishments, and hotels.

Action EET-1.3E

Seek funding for regional transportation links between tourist destinations in Vallejo and the surrounding region, including visitor rail, shuttle service, and enhanced ferry service.

POLICY EET-1.4

Higher Education. Capitalize on Vallejo's role as host to multiple institutions of higher education and their important place in the community and economy.

Action EET-1.4A

Regularly communicate with officials from Touro University, California State University Maritime Academy, and Solano Community College to determine how best to support their continued growth.

Action EET-1.4B

Work with local higher education institutions to help design programs that support technology transfer and business startups in Vallejo.



ARTS AND ENTERTAINMENT

POLICY EET-1.5

Arts and Entertainment. Foster a vibrant local arts community to strengthen Vallejo's position as a regional destination for arts and entertainment.

Action EET-1.5A

Promote the Downtown/Waterfront District as a music, theater, and entertainment district serving students, visitors, and the region.



Action EET-1.5B	Attract new businesses to complement existing music, theater, and entertainment venues.	Action EET-1.6B	Produce a new economic development brand, logo, and tagline for the City.
Action EET-1.5C	Increase the visibility of local arts and artisans through citywide marketing and branding.	Action EET-1.6C	Create City marketing materials and online tools to promote Vallejo's key industry concentrations, including manufacturing and related industries; tourism; healthcare and life sciences; and
Action EET-1.5D	Support the coordination of community festivals and events, including working with local groups to market and publicize		higher education.
	materials and volunteer resources, to promote Vallejo festivals and boost attendance.	Action EET-1.6D	Through initiatives such as College Town Vallejo, continue to promote Vallejo as a place where students can thrive and where scholarship and vocational training produce new and innovative
Action EET-1.5E	Continue the City's film permitting program to attract film and television efforts that boost Vallejo's visibility and provide		products and leaders.
	revenue for the City.	POLICY EET-1.7	Recreational Tourism. Promote recreational

Action FFT-1.7A

MARKETING VALLEJO

Action FFT-1.6A

Recovering from a recession and becoming resilient to future downturns requires a broad section of the community, including government, to advance a cohesive narrative of the economic opportunities and success in the city.

POLICY EET-1.6	Market Vallejo. Promote Vallejo as a great place to do		
	business, emphasizing setting, infrastructure capacity,		
	and favorable development costs relative to other Bay		
	Area locations.		

Work with local and regional chambers of commerce, ecol	nomic
development organizations, and other employers to develop	р а
Vallejo marketing program across websites, social media, o	and
print media.	

POLICY EET-1.7 Recreational Tourism. Promote recreational opportunities in local natural open space areas.

	Tront that react all states, and recall taria sterral asimple agentics
	and non-profit organizations to develop promotional materials highlighting recreational opportunities in and around Vallejo.
Action EET-1.7B	Support efforts by property owners, public agencies, and non- profit groups to market Mare Island as a visitor and recreational

Work with federal. State, and local land stewardship agencies

STEWARDSHIP OF PUBLIC ASSETS

destination.

City government is an essential partner to the private sector in elevating the economic status of Vallejo. The City can play a successful, active role in assisting business development and supporting its growth by leveraging publicly owned land to spur economic activity, and by providing essential services to employers and the workforce they depend on.

POLICY EET-1.8

Public Investments. Leverage public investments to enhance Vallejo's economic vitality, and invest resources in ways that ensure that Vallejo is a healthy, safe, and engaged community.

Action EET-1.8A

Continue to balance revenues with expenditures to maintain and enhance Vallejo's fiscal sustainability.

Action FFT-1.8B

Consider identifying and setting aside funds that can be used as local match funds to solicit grants and non-traditional funding for priority projects not otherwise feasible.

Action EET-1.8C

Ensure that the Capital Improvement Plan identifies and prioritizes infrastructure needs to be supported by new development.

POLICY EET-1.9


Municipal Services. Provide robust, high-quality municipal services and build revenue to achieve a selfsustaining model of funding.

Action EET-1.9A

Continue to partner with public agencies to enhance Vallejo's infrastructure, including active transportation and transit connections and facilities, and services needed for new development and investment.

POLICY EET-1.10

Public Land. Improve City-owned land and properties to stimulate private investment in employment and highquality commercial, residential, and mixed-use development.





Action EET-1.10A	Structure any land transaction for North Mare Island to require job creation prioritizing jobs for Vallejo residents.	Action EET-1.11D	Identify and study the feasibility of methods to improve transportation to and from Mare Island.
Action EET-1.10B	Implement the Waterfront Planned Development Master Plan for the Northern Waterfront (north and west of Mare Island Way and south of Mare Island Causeway) to provide housing, visitor serving retail and dining, and open space amenities.	Action EET-1.11E	Pursue development of North Mare Island that prioritizes jobgenerating uses and positions Vallejo as a key manufacturing site.
Action EET-1.10C	Coordinate the cleanup, reuse, and revitalization of the Southern Waterfront area, including by managing remediation, and creating and implementing an economically feasible development program that reflects the community's vision.	development activity, s Up-to-date economic	to measure the City's progress in encouraging economic so that the City can evaluate trends and adjust course if needed. data will prove essential to making sure the City understands the e who are looking to become part of the community.
Action EET-1.10D	Identify opportunities to co-locate public facilities to achieve economies of scale and create convenient neighborhood service centers for Vallejoans.	POLICY EET-1.12	Performance. Measure economic development outcomes.
POLICY EET-1.11	Mare Island. Facilitate development and redevelopment on Mare Island to stimulate citywide job creation.	Action EET-1.12A	Periodically conduct an analysis of the local economy's strengths, weaknesses, threats, and opportunities, and adjust economic development strategy as needed to respond to
Action EET-1.11A	Continue to collaborate with developers and other relevant partners to enhance economic activity on Mare Island, consistent with the Mare Island Specific Plan.	Action EET-1.12B	changing factors. Establish a set of indicators to define desired economic and
Action EET-1.11B	Work with property owners to facilitate the restoration and reuse of Navy assets on Mare Island for productive maritime use by marine contractors.		workforce development outcomes in Vallejo, such as a strong business community, quality schools, safe neighborhoods, a vibrant downtown, an active waterfront, and a skilled workforce.
Action EET-1.11C	Identify and pursue funding and partnerships to facilitate cleanup of sites on Mare Island and support brownfield redevelopment.	Action EET-1.12C	Regularly evaluate progress toward implementing desired economic development outcomes using metrics such as growth and number of high and living wage jobs; unemployment rate; educational attainment; and number of businesses with more than 50 employees.

Identify public actions and investments that could reinforce and Action EET-1.12D help realize desired economic and workforce development outcomes.

Data and Information Systems. Invest in data and **POLICY EET-1.13** mapping capabilities to realize sustainable economic development and evaluate potential environmental impacts.

Action EET-1.13A Develop and maintain a GIS database and zoning map for the City that facilitates a clear vision for the development community about the types of development allowed and desired in the city's neighborhoods, corridors, and districts.

Partner with SolTrans and WETA to collect and analyze data Action FFT-1.13B that assist in making strategic land use and economic development decisions, including origin and destination studies, transit ridership projections, and supporting data to determine appropriate jobs-to-housing ratio and level of retail services.

GOAL EET-2

Good Jobs, Education, and **Training:** Promote workforce development to build the local economy. 77

Providing good jobs for Vallejoans requires making sure that there a wide variety of jobs available and that community members have the education and skills needed to get those jobs. Similarly, to attract new businesses, Vallejo must offer a workforce that possesses the skills employers need. Promoting the workforce and building the local economy requires diversifying the economy and preparing Vallejo's youth for employment after graduation from high school or college.

BUSINESS ATTRACTION

Vallejo's history has taught that a viable economy depends on a diverse range of industries that offer jobs that can truly support families and individuals. With the transportation and other infrastructure resources that exist in the city, a wide range of businesses can thrive in Vallejo.

Economic Diversification. Attract employment- and tax-**POLICY EET-2.1** generating businesses that support the economic diversity of the city.

Action FFT-2.1A In City economic development plans, target firms in production, distribution, and repair that are part of the supply chain to Vallejo's key industries.

Maintain and distribute an inventory of available commercial Action EET-2.1B properties with key information and characteristics.

POLICY EET-2.2 Good Jobs. Retain and attract new businesses offering high quality jobs.

Update City regulations to streamline project review as feasible Action EET-2.2A for businesses that meet the City's economic development and workforce support objectives.



Action EET-2.2B

Seek out businesses that build on Vallejo's competitive advantages and offer high and living wage jobs in a range of industries such as advanced manufacturing, maritime industrial, biosciences/life sciences, and tourism/hospitality.

Action EET-2.2C

Appeal to businesses that engage high- and semi-skilled labor, including satellite functions of existing companies such as call centers, and customer service centers, as well as other innovation businesses such as green technology, value manufacturing, research and development, and office uses.

Action FFT-2.2D

Support Six Flags and others entities in providing entry-level employment and training for local teens and young adults.

POLICY EET-2.3

Customer Service. Maintain a customer- and business-friendly environment in Vallejo.

Action EET-2.3A

Continuously improve the efficiency, timeliness, and transparency of the City's permitting process, while providing certainty in fee calculations and regulatory requirements.

Action EET-2.3B

Explore establishing local economic incentives to retain and attract investment, such as Community Revitalization and Investment Districts, and other financing tools.

WORKFORCE DEVELOPMENT

Providing local, meaningful jobs, especially for people already in Vallejo, can offer multiple benefits to the community, from investment in public safety and schools, to a lesser need for driving and therefore lower pollution levels. A variety of organizations are actively working on providing professional education and vocational training for Vallejoans, with whom the City can partner.

POLICY EET-2.4

Prepared and Versatile Workforce. Increase community workforce preparedness for a wide variety of sectors, including arts and culture, health care, high tech, maritime, and manufacturing.

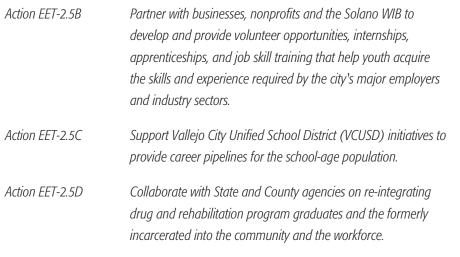
Action EET-2.4A

Collaborate with local health care companies to expand training and job opportunities, including addressing the health needs of the senior community.



Action EET-2.4B	Partner with the Solano Workforce Investment Board (WIB) and Solano Community College to promote and prioritize job training programs that offer professional credentials and certifications.
Action EET-2.4C	Assist the Solano WIB in developing and maintaining a prioritized list of funding and technical assistance opportunities available through State and federal economic and workforce development programs.
Action EET-2.4D	Seek funding and technical assistance for workforce development programs, based on priorities identified in collaboration with WIB.
Action EET-2.4E	Identify and market local life-long learning opportunities, including work-study programs, internships, and expanded curriculum offerings, in collaboration with educational institutions, businesses, and non-profit organizations.
Action EET-2.4F	Provide paid and volunteer jobs for economically, physically, and socially disadvantaged people.
POLICY EET-2.5	Focus on Youth. Enhance primary and secondary education, increase high school graduation rates, and improve workforce-readiness for youth.
Action EET-2.5A	Establish forums/channels for discussion and action on better aligning secondary and post-secondary education and training

with the needs of local businesses.





GOAL EET-3

Innovation, Entrepreneurship, and Successful Local **Businesses:** Foster innovation and entrepreneurship. 33

There are many ways that Vallejo can support its existing businesses and make them stronger and prosper. Vallejo can set the stage for innovation and entrepreneurship by partnering with local, regional, State and federal agencies and organizations like the Small Business Development Center at Solano Community College, the Vallejo Convention and Visitors Bureau, and Vallejo Chamber of Commerce to promote existing and new local businesses. Vallejo can also leverage support for revitalization and redevelopment of the Downtown/Waterfront District and retail corridors with new mixed use development and encourage and support Vallejoans who wish to start and run small businesses from their homes or in shared work environments. New publicprivate partnerships, such as in the municipal fiber optic network, can attract, retain, and give businesses a competitive edge with high capacity telecommunications infrastructure. All these actions taken together will foster innovation, entrepreneurship, and successful local businesses.

BUSINESS DEVELOPMENT

Between merchant groups, arts advocates, innovators, and makers, the city is becoming known as a destination for great minds with business acumen. These resources, plus the great potential for greater tourism activity in Vallejo, can offer mutual success through coordinated efforts across all economic sectors.

POLICY EET-3.1	Local Business Development. Foster and encourage the
	development of local businesses, including worker-

owned co-ops.

Continue to partner with the Small Business Development Action EET-3.1A

> Center (SBDC) at Solano Community College to expand the number of Vallejo residents and small businesses taking advantage of its no-cost business consulting and low-cost

training programs.

Partner with the Vallejo Convention and Visitors Bureau, Visit Action EET-3.1B

> Vallejo, local chambers of commerce, and local businesses to market Vallejo shopping, dining, and lodging destinations in the

city and the surrounding region.

Action FFT-3.1C Maintain a local procurement program that prioritizes sourcing

supplies and services from local businesses.

Local Business Retention. Retain existing businesses and **POLICY EET-3.2**

encourage their expansion within Vallejo.

Continue implementing an active business retention and Action FFT-3 2A

> expansion program for existing businesses, recognizing that the majority of new local jobs are created among existing firms.

Action EET-3.2B	Continue to conduct a coordinated business visitation program to understand changing needs for success in the local community.
Action EET-3.2C	Support strategies by local and regional business groups to increase local business-to-business commerce.

DISTRICTS AND CORRIDORS

The Downtown/Waterfront District can continue to play a major role in attracting investment to Vallejo. Its success can spread along the city's corridors to provide a variety of live/work/play environments. Providing safe, attractive, and comfortable corridors, which serve as neighborhood shopping streets, can help support local innovation and investment in Vallejo. Programs such as shop local that promote these corridors are an important strategy for achieving the city's economic development goals.



POLIC	Y EE	Γ-3.3
-------	------	-------

Dynamic Downtown. Reduce commercial vacancy and increase business activity in the downtown, including arts and cultural enterprises and student-serving businesses.

Action EET-3.3A

Use the Vallejo marketing program and media campaign to promote tourism and day visits to the city, highlighting the historic Downtown and its emergence as an arts and entertainment district (refer to EET-1.6).

Action FFT-3.3B

Assist in the coordination of regular arts events Downtown that highlight local talent and increase foot traffic for merchants.

Action EET-3.3C

Strengthen connections within the Downtown/Waterfront District through improved wayfinding features and dining and retail business attraction efforts.

Action FFT-3.3D

Work with Vallejo Central Core Restoration Corporation (CCRC), property owners and managers, and employers in the shopping, entertainment, arts, dining, hotel, recreation, and nightlife sectors to coordinate marketing efforts and improve inter-business synergy.

POLICY EET-3.4

Commercial and Neighborhood Corridors. Enhance commercial corridors to create a vibrant mix of places to live, work, shop, and play.

Action EET-3.4A

Engage stakeholders to determine whether to establish Business Improvement Districts (BIDs) or Community Revitalization Investment Authority (CRIA) along corridors such as Sonoma Boulevard, Tennessee Street, and Springs Road to improve aesthetics and to provide a coordinated revitalization strategy.



Action EET-3.4B

Commission a coordinated or phased revitalization study of three Sonoma Boulevard corridor segments to determine optimal land use mix, needed transportation and pedestrian connections, and supportive physical amenities:

- Redwood Street to Lewis Brown Drive.
- State Route 37 to Mini Drive.
- Zampa Bridge to Curtola Parkway.

Action EET-3.4C

Evaluate underperforming corridors and retail centers, and develop a strategy to introduce a mix of new uses that reduce vacancy and improve appearance.

Action EET-3.4D

Collaborate with business owners, property owners, and/or BIDs to seek funding for and provide incentives to facilitate facade/streetscape/access improvements, improve signage, and provide for public art and gathering places along commercial corridors.

Collaborate with local chambers of commerce and businesses Action EET-3.4E to continue to implement a "Shop Valleio First" campaian.

Consider developing parking management strategies for Action FFT-3.4F commercial and neighborhood corridors in cooperation with business owners and/or BIDs in order to manage parking capacity effectively, maximize operational efficiencies, and achieve economies of scale.

Action EET-3.4G Market Sonoma Boulevard as a gateway and link between the Napa Valley and downtown Vallejo.

Work with neighborhood groups to market and expand the Action FFT-3.4H presence of ethnic retail clusters, including along Sonoma Boulevard, Broadway, Tennessee Street, and Springs Road.

Help coordinate communication between local businesses and Action FFT-3.41 the arts community, including cooperation on branding, streetscape activation initiatives, festivals, and events starting downtown and spreading to the corridors.

INFRASTRUCTURE TO SUPPORT LOCAL INNOVATION AND **ENTREPRENEURSHIP**

A significant opportunity exists in Vallejo to support a wide range of business through the establishment of a higher-speed communication network. In addition, accommodating incubator and similar businesses can support economic diversification and resiliency.



Fiber Optics. Establish a Municipal High-Speed Fiber **POLICY EET-3.5** Optic Network to support enhanced telecommunications capacity of the City.

Action EET-3.5A	Adopt a Fiber Optic Master Plan for Vallejo to galvanize the
	citywide traffic signal fiber network and provide service to public
	agencies, educational institutions, medical facilities, and
	businesses.

Incorporate telecommunications conduit in all public
infrastructure projects, where appropriate and feasible,
affording connections to local area networks, including the City's
Fiber Optic Network.

Action EET-3.5C	Require new development to incorporate telecommunications
	conduit, where appropriate and feasible, affording connections
	to local area networks, including the City's Fiber Optic Network.

POLICY EET-3.6	Innovative Enterprises and Workspaces. Support
	community-based and non-governmental efforts that
	nurture start-ups and small-scale manufacturers to help
	them grow in Vallejo.
Action EET-3.6A	Identify and promote zoning that supports innovative
	businesses located in residential neighborhoods, including
	home-based, peer-to-peer, mobile, and micro businesses.

Action EET-3.6B	Identify existing buildings suitable for or that could be reused or
	re-purposed for food and beverage production, small-scale
	artisanal and specialized manufacturing, contemporary maker
	businesses, and small maker spaces.

Action EET-3.6C	Seek out developers who have expertise in adaptive reuse.
Action EET-3.6D	Amend City regulations as necessary and appropriate to
	accommodate incubator and co-working spaces to serve
	Vallejo's artist, entrepreneurial, and low-income communities.

Action EET-3.6E

Consider promoting all or a portion of Downtown Vallejo o	r
Mare Island's industrial district as an "Innovation District,"	
"Maker District," and/or "Advanced Manufacturing Hub" t	0
clearly position the City as part of the San Francisco Bay Al	ea
innovation eco-system, and coordinate this initiative with the	<i>ie</i>
development of the Vallejo marketing program.	

Action EET-3.5B

GOAL EET-4

Development: Pursue economic development that enhances equitable local wealth growth, improves quality of life, and respects the natural environment.

Economic development and prosperity does not have to come at the cost of compromising the environment. Vallejo can benefit from California's and Silicon Valley's path-breaking environmental and energy initiatives by targeting and attracting businesses developing new technologies and products to save energy and lower humanity's impact on the environment. This is one way of thinking about sustainable economic development, but there is another meaning too: the benefits that come from greater economic prosperity should be shared by all Vallejoans, sustaining and improving the lives of families and individuals who today reside and work in Vallejo.

SUSTAINABLE DEVELOPMENT AND GREEN BUSINESS

Clean, green business practices are not just good ideas that build company morale and sense of place in the community. They ever increasingly make good fiscal sense and create competitive advantages that help firms and their communities succeed and stand apart.

POLICY EET-4.1

City-led Sustainability. Pursue programs that enable the City to contribute meaningfully to economic development and diversification efforts by retaining, attracting, and promoting green and sustainable businesses.

Action FFT-4.1A

Develop a green business strategy that supports the City's marketing narrative and advances sustainable development practices while addressing the needs of new businesses.

Action FFT-4.1B

Continue to participate in the Solano County Green Business Program.



Action EET-4.1C	Promote Green Business Certification to local businesses and make links to enrollment and certification materials available on the City website.
Action EET-4.1D	Work with Solano County, the real estate and business communities, educational institutions, labor organizations, and other community partners to attract and retain green businesses.
POLICY EET-4.2	Responsible Development. Favor residential, commercial, and industrial development that can mitigate or avoid environmental impacts.
Action EET-4.2A	Continue to incorporate sustainable design elements such as solar panels and water efficient landscaping into the construction of City-owned and operated facilities.
Action EET-4.2B	Consider adopting thresholds of significance for environmental review of proposed developments under the California Environmental Quality Act.
Action EET-4.2C	Assess how the City's procurement policies and employee commute modes and patterns could contribute to greenhouse gas reductions, and offer programs to mitigate potential impacts.

EXPANDING FINANCIAL OPPORTUNITY

An economically successful business community is one that shares its lessons and some of its assets with the community as a whole. The City and partner agencies can facilitate this sharing through both educational and funding-assistance programs.

POLICY EET-4.3

Financial Literacy. Improve the overall financial understanding of Vallejo's small businesses and residents to support achieving income gains and building wealth.

Action EET-4.3A

Support available financial literacy programs operated by the Solano EDC, Housing Authority, and County Health and Social Services.

Action EET-4.3B

Explore foundation funding of additional financial literacy programming targeted to Vallejo's youth, immigrant communities, and low-income residents.

POLICY EET-4.4

Asset Building. Advance assistance programs and resources for local businesses and residents to ensure that the entire community benefits from economic development.



Source: Vallejo Chamber of Commerce

Identify model asset building programs from other Action EET-4.4A communities, and study the feasibility of implementing similar programs in Vallejo.

Investigate the feasibility of expanding the Family Self-Action EET-4.4B Sufficiency Program, currently administered by the Vallejo Housing Authority (VHA).

Action EET-4.4C

POLICY EET-4.5

Action EET-4.5A

Action EET-4.5B

Action FFT-4.5C

Seek public and private organization matching of Individual Development Account contributions by low-income residents saving towards a long-term asset such as a home, postsecondary education, or a small business.

Access to Capital. Expand the availability of capital for start-up and small businesses owned by Vallejo residents.

Work closely with the regional Small Business Administration office to promote SBA loan programs for small businesses, including woman-owned, veteran, and disadvantaged businesses.

Collaborate with the chambers of commerce to promote East Bay SCORE mentoring and workshop events to support business planning and financing for small businesses.

Identify and promote sources for start-up financing, including micro-loans, low interest loans, crowd-sourced financing, and angel investors.





- **Goal MTC-1: Regional Transportation Hub:** Make Vallejo a regional transportation hub for people and goods.
- **Goal MTC-2: Mobile Community:** Enhance local transportation options and maintain a safe, convenient, and sustainable local transportation system.
- **Goal MTC-3: Interconnected Community:** Improve connections within and between Vallejo's neighborhoods for all travel modes.

MOBILITY, TRANSPORTATION, & CONNECTIVITY

6

Vallejo is uniquely positioned as a gateway to the inner Bay Area and the Napa Valley, with excellent access by road, rail, and water. These connections to the region, highlighted on Map MTC-1, offer a variety of strategic advantages. Locally, freeways and arterials provide quick access through town, but improving connections between neighborhoods and destinations in Vallejo is a key consideration for the future. Closing gaps in the bicycle and trail network, improving the pedestrian realm, and expanding the range of efficient, safe, and easy options for getting around will enhance the quality of life for all community members. The focus of this chapter is on strengthening physical connections to the region and within the community. It is organized around three key goals that represent the priorities of Vallejoans: Regional Transportation Hub, Mobile Community, Interconnected Community.

Aspects of connectivity and mobility also are addressed in other chapters of the plan. Factors affecting social connections and access to community services are addressed in Chapter 3, Community and People. Visual connections and interrelationship with land uses are addressed in Chapter 4, Nature and Built Environment. The economic advantages of Vallejo's regional connectivity and the benefits of improved mobility within the community are addressed in Chapter 5, Economy, Education, and Training. Where policies and actions in other chapters in the plan have co-benefits that will help achieve the goals of this chapter, connections with those chapters are highlighted and cross-referenced.





GOALS, POLICIES, AND ACTIONS

GOAL MTC-1

Regional Transportation Hub: Make Vallejo a regional transportation hub for people and goods. JJ

High-quality connections to destinations throughout the Bay Area, the Sacramento region, and beyond make Vallejo's location strategic and present an opportunity to build its reputation as a regional transportation hub. Enhancing these connections will involve coordination with regional, State, and local transportation agencies and private enterprise, including organizations responsible for transit, goods movement, and trails.



Regional Transportation Plan

The Regional Transportation Plan (RTP) for the Bay Area, known as Plan Bay Area, is a comprehensive blueprint for the development of mass transit, highway, airport, seaport, railroad, bicycle, and pedestrian facilities. It is prepared by the Metropolitan Transportation Commission (MTC), the transportation planning, coordinating, and financing agency for the nine-county Bay Area, in partnership with the Association of Bay Area Governments (ABAG) and cities and counties throughout the region. State and federal law requires the regional transportation plan to be updated at least every four years to reflect new funding forecasts and respond to growth issues.

Plan Bay Area integrates long-range transportation with land use and housing plans in order to support a growing economy, provide more housing and transportation choices, and reduce transportation-related pollution in the Bay Area. It serves as the Bay Area's Sustainable Communities Strategy, demonstrating how the region will reduce greenhouse gas emissions through long-range planning as required under Senate Bill 375. It also specifies a detailed set of investments and strategies to maintain, manage, and improve the region's transportation system, presenting a framework for how anticipated federal, State, and local transportation funds (such as MTC's One Bay Area grants) will be spent. In order to be eligible for federal and State funding, transportation projects must be consistent with the adopted regional transportation plan and sustainable communities' strategy.



MAP MTC-1 Regional Connections

Regional Bus Transit

SolTrans

--- Napa VINE

- Vallejo Transit Center
- Park and Ride
- Planned Park and Ride

Truck Routes

- ____ State Highway Truck Route
- City of Vallejo Designated Truck Route

Water

- Ferry Terminal
- Ferry Routes
- -- Wharf
- ---- Railroad
- ____
- Sphere of Influence (SOI)
- Vallejo City Limit

Source: City of Vallejo, 2014; Solano County, 2014; Metropolitan Transportation Commission 2007/2014; ESRI 2010; Fehr & Peers, 2014; STA Park and Ride Lots, 2016; PlaceWorks, 2016.

REGIONAL TRANSIT

Vallejoans have access to a wealth of regional transit options, including ferry service, express bus service, and links to commuter rail. San Francisco Bay Ferry provides ferry service to San Francisco, complemented by express bus service to San Francisco by Soltrans, the local transit agency serving Vallejo and Benicia. In addition, Soltrans provides express bus connections to BART stations in Contra Costa County, while Amtrak provides bus service connecting Vallejo to the Martinez Amtrak station and Napa VINE provides bus connections with Napa County destinations. The Vallejo Station intermodal transit complex unites these options at a single facility in downtown Vallejo. Park-and-ride facilities and connecting transit, bikeways, and pedestrian facilities are provided to facilitate transit.

Transit is a critical component of the regional transportation system because it reduces traffic congestion and air pollution, while also providing mobility for community members who do not own or choose to use cars. Vallejo's transit options and location position it well to serve as a transit hub for the region. With more than 70 percent of residents in Vallejo and Solano County reporting that they drive alone to work (as shown on Chart MTC-1), there is a significant opportunity to work with regional transit providers to enhance service and increase ridership while producing environmental benefits and decreasing congestion.

POLICY MTC-1.1 Regional Transit Connections. Enhance regional transit service for residents, employees, and visitors.

Action MTC-1.1A Work with regional transportation agencies to coordinate regional transit planning activities, including increased frequency of bus, ferry, and rail service, timed connections, and tourism support.

Action MTC-1.1B Collaborate with transit agencies to study the feasibility of regional bus rapid transit.

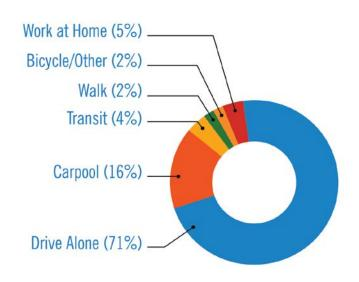
Action MTC-1.1C Coordinate with private investors and regional transportation agencies to investigate the feasibility of water transport connecting downtown Vallejo/Vallejo Ferry Terminal with Napa.

Action MTC-1.1D Study the feasibility of a visitor rail connection between the Vallejo Ferry Terminal and the Napa Valley in coordination with private investors.

POLICY MTC-1.2 Transit Ridership. Increase regional transit and ferry ridership to and from Vallejo, particularly by commuters and visitors.

Action MTC-1.2A Participate in and contribute to regional programs to improve commute alternatives and efficiency.

CHART MTC-1 COMMUTE MODES



Source: American Community Survey, 2014.

Action MTC-1.2B Promote Solano Napa Commuter Information (SNCI) programs

and services.

POLICY MTC-1.3 First/Last Mile Connections. Provide enhancements to

the local transit network that make it easier and more

convenient to use regional transit.

Action MTC-1.3A Pursue One Bay Area grants and other funding to better

connect regional transit and the local bicycle and pedestrian network, including through physical infrastructure, wayfinding

signage, and real-time information displays.

Action MTC-1.3B Work with the Solano Transportation Authority (STA) and local

employers to expand guaranteed ride home and rideshare programs, including through preferential parking, recognition

incentives, and use of social media and smartphones.

REGIONAL GOODS TRANSPORT

International trade, transportation, warehousing, and logistics are important drivers of the regional economy, and the MTC's Regional Goods Movement Plan outlines a long range strategy to promote the effectiveness of these "industries of opportunity." Vallejo's location within the regional goods movement infrastructure (seaports, air cargo airports, rail lines and terminals, and highways) includes seaport connections to the Port of Oakland, the nation's fifth-highest volume port for container traffic, the Port of West Sacramento, and the Port of Stockton. Currently, there is limited materials transfer and shipping, mostly related to marine contractors performing work in other Bay Area locations. The infrastructure on Mare Island continues to support ship repair and the transportation of commodities and materials. South of downtown, a wharf at Kiewit Pacific Company supports the movement of construction-related commodities and materials. Both the waterway navigation channel leading to Mare Island and the

actual Mare Island Channel are former Naval Navigation channels still authorized as Federal Navigation Channels and eligible to receive funding for dredging.

Vallejo also has two short line railway connections that link to the larger rail system serving North America. The railroad tracks entering the city limits from the north are owned and operated by the California Northern Railroad Company (CFNR). The tracks run parallel to Broadway Street, cross under State Route (SR) 37, and then split just before Sereno Street. One branch of the rail continues to run south, to the port area on the east side of the Mare Island Strait. Trains have not run on these tracks in several years, and signal system upgrades and other improvements would be needed in order





Source: Marcy Wong Donn Logan Architects

to put these tracks into service. From the junction at Sereno Street, a second rail line runs west to the Mare Island Strait. This railroad belongs to the City of Vallejo, and it crosses the strait on the Mare Island causeway, which shares the causeway and drawbridge with G Street. CFNR operates the rail line to serve one facility, Alstom Transportation Inc.

Future development of the rail network in Vallejo will be informed by the STA Solano Rail Facilities Plan Update. The Update, adopted in 2015, provides an analysis of rail facilities and recommendations, which will inform regional decision making over the next ten years. In addition, an important local element of the regional goods movement network—truck scales located on westbound Interstate Highway 80—lie just outside the city limit in Fairfield.

Goods movement routes are shown on Map MTC-1. Connections to the regional transportation network represent an important economic development opportunity for Vallejo. Likewise, facilitating goods movement in a way that minimizes the adverse effects of truck, rail, and vessel traffic on residents and the natural environment is a priority for the City.



POLICY MTC-1.4 Regional Transportation Planning. Ensure that Vallejo is well connected to road, rail, air, and maritime systems in

support of both mobility and local economic

development.

Action MTC-1.4A Continue to coordinate with State and regional agencies on the

planning and implementation of regional transportation

systems.

Action MTC-1.4B Support improvements to regional goods movement facilities,

such as truck scales, that facilitate local economic development.

Action MTC-1.4C Advocate for freeway system changes with Caltrans, including

potential interchange closures, freeway access improvements, and improved roadway maintenance, to enhance circulation and roadway safety within Vallejo and to improve the flow of goods and people as needed for Vallejo's continued economic

development.

Action MTC-1.4D Periodically review designated truck routes and enforce

compliance to optimize goods movement and minimize impacts

on neighborhoods and sensitive land uses.

Action MTC-1.4E Consider studying the feasibility and desirability of ongoing

freight rail service in Vallejo.

Action MTC-1.4F Continue to study the feasibility of a visitor rail connection

between the Vallejo Ferry Terminal and Napa Valley in

coordination with private investors.

Action MTC-1.4G Work with shoreline land owners to develop services to the

maritime industry and water based transportation.

TRAILS

With its scenic natural beauty and bayside location, Vallejo plays an important role in the regional trail network. Many trail segments exist already and there are plans to expand the network, close gaps through Vallejo, and complete connections. Map MTC-2 shows the current trails in or adjacent to Vallejo, and planned extensions and connections, including those identified in the Bay Trail-Vine Trail Feasibility and Preliminary Engineering Study, prepared by STA in conjunction with the City of Vallejo and the Bay Trail and Vine Trail agencies. The following policies and actions are designed to support the planning and completion of trails that connect Vallejo to the region, and enhance mobility.

POLICY MTC-1.5 Regional Trail Network. Continue to participate in efforts

to complete the regional trail network through Vallejo.

Action MTC-1.5A Seek funding to complete the San Francisco Bay Trail through

Vallejo from the Zampa Bridge in the south, along the waterfront or as close to waterfront as feasible, to the Napa Valley Vine Trail in the north, and the San Francisco Bay and

Ridge Trail to the east of I-80 in the Glen Cove area.

POLICY MTC-1.6 Public Access. Promote public access to open space and

trails.

Action MTC-1.6A Work with responsible public agencies, including transit

operators, to provide convenient public access to open space lands and trails, except in those areas where public safety would be compromised or significant land use conflicts would occur.

Action MTC-1.6B Where feasible and appropriate, require conservation

easements that provide public access over private lands.

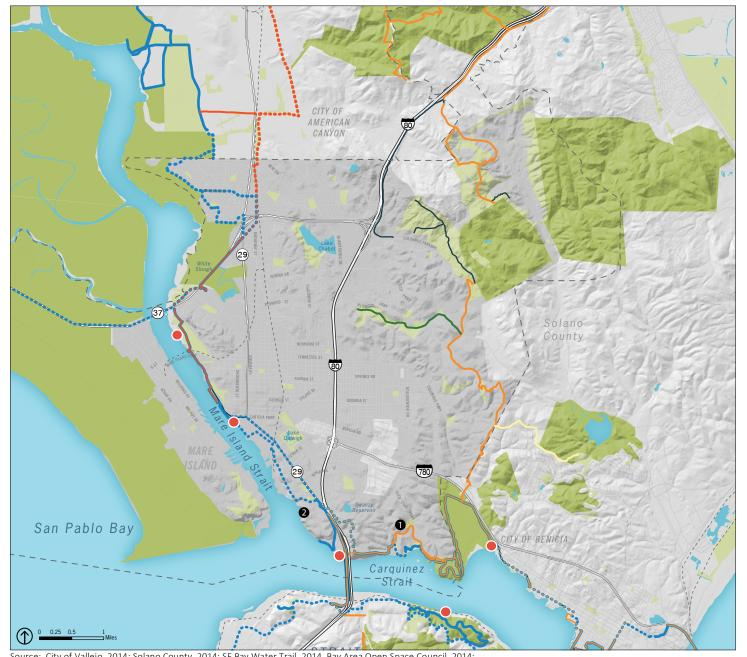
Action MTC-1.6C

Work with public agencies and non-profit organizations to establish a coordinated web-presence and region-wide map of open space areas and recreational facilities.

Regional Trails

- The San Francisco Bay Trail is envisioned as a 500-mile trail that will link the shoreline of all nine Bay Area counties and connect with the Napa Valley Vine Trail, Bay Area Ridge Trail, and San Francisco Bay Area Water Trail. Some segments of the Bay Trail are completed in Vallejo.
- The **Napa Valley Vine Trail** is a 47-mile trail from the Vallejo Ferry to Calistoga, linking Vallejoans, Bay Area residents, and San Francisco visitors with recreation and tourism in wine country. Two possible alignments between American Canyon and Vallejo are currently under study.
- The Bay Area Ridge Trail is almost complete through Vallejo, with the
 existing segments in Vallejo including the Vallejo-Benicia Buffer, VallejoBenicia Waterfront, Al Zampa Memorial Bridge, Hiddenbrooke Trail, and the
 Carquinez Strait Scenic Loop, which passes through Glen Cove Park.
- human-powered boat launch and landing sites throughout the region. Three sites are proposed in Vallejo: Vallejo Marina, south of the Ferry Terminal, and near California Maritime Academy. None are yet designated Water Trail Sites, though public boat launch facilities exist. There are also two nearby designated Water Trail Sites in Suisun City, two sites in Napa, and one in Benicia.
- The Great California Delta Trail was authorized by Senate Bill 1556 and is a continuous recreational corridor, including bicycle and hiking trails, around the Sacramento-San Joaquin Delta. It follows the Bay Trail and Ridge Trail between the Carquinez/Zampa and Benicia/Martinez bridges.
- The Blue Rock Springs Corridor Trail connects Hanns Memorial Park to Ascot Parkway.





Source: City of Vallejo, 2014; Solano County, 2014; SF Bay Water Trail, 2014, Bay Area Open Space Council, 2014; Metropolitan Transportation Commission 2014; Delta Protection Council, 2016; USGS, 2014; ESRI 2010; PlaceWorks, 2016.

MAP MTC-2 Regional Trail Network

Bay Trail (Existing)

•••• Bay Trail (Planned/Proposed)

Vine Trail (Existing)

•••• Vine Trail (Planned/Proposed)

•••• Bay and Vine Trail (Planned/Proposed)

Blue Rock Springs Corridor Trail (Existing)

Ridge Trail (Existing)

•••• Ridge Trail (Planned/Proposed)

•••• Bay and Ridge Trail (Planned/Proposed)

Rollye Wiskerson Trail (Existing)

Other Trails

Water Trail Access Points (Planned/Proposed)

Railroad

Sphere of Influence (SOI)

Vallejo City Limit

- 1 The Great California Delta Trail (proposed) and the Carquinez Strait Scenic Loop Trail co-locate with the Bay Trail and Ridge Trail in southern Vallejo along the Carquinez Strait.
- 2 The depiction of the Bay Trail (planned) is for illustrative purposes. The trail should be located along the waterfront or as close to the waterfront as feasible. (Action MTC-1.5A)

GOAL MTC-2

Mobile Community:

Enhance local transportation options and maintain a safe, convenient, and sustainable local transportation system. **33**



The local transportation system should promote mobility and accessibility for all users, with a focus on traffic safety and convenient, efficient travel between destinations in Vallejo. Enhancing mobility and connectivity for transit, bicycles, and pedestrians will also help reduce congestion and pollution while improving public health.

SAFE STREETS

Traffic safety for all users of the street system is a top priority in Vallejo. Education for motorists and bicyclists is critically important for promoting roadway safety and ensuring informed behavior on shared street systems. Additionally, the identification of high-collision intersections is key to reducing collision rates. Data in the Statewide Integrated Traffic Records System indicates that collisions in Vallejo tend to be concentrated on Sonoma Boulevard, Broadway Street, Alameda Street, and Tennessee Street, which are some of the most heavily travelled roadways in the city. The majority of bicycle collisions involve riders between the ages of 8 and 16 around schools, while Springs Road east of Interstate 80 has seen a high rate of auto-pedestrian collisions in recent years.

Solano County's Safe Routes to School (SR2S) program works to identify the best walking and biking routes for travel to school throughout the county. A similar program, Safe Routes to Transit (SR2T), identifies safe routes for pedestrians and bicyclists to reach local and regional transit connections throughout the county. In addition to support for these programs, the City can also promote safety by focusing on infrastructure improvements for pedestrians, bicyclists, and drivers. This approach, which shares responsibility for safety among roadway users and the design of the roadway system, was pioneered in Sweden as part of the Vision Zero Initiative to eliminate traffic fatalities. Today it is being implemented in communities across the US and has proven to be successful in substantially reducing traffic-related death and injury rates without compromising mobility.



POLICY MTC-2.1	Safety First. Prioritize pedestrian, bicycle, and automobile safety over traffic flow.
Action MTC-2.1A	Prepare a citywide Bicycle and Pedestrian Master Plan that builds on the 1998 Plan, identifies improvements needed to close gaps in the network and work toward a "Vision Zero" target for eliminating traffic fatalities and reducing non-fatal collisions.
Action MTC-2.1B	Prioritize completion of sidewalk and bicycle projects listed in the Bicycle and Pedestrian Master Plan as City resources allow.
Action MTC-2.1C	Establish a neighborhood traffic-calming program to involve residents in identifying issues on neighborhood streets and actions to address them.
POLICY MTC-2.2	Education. Promote safety programs to educate all road users about risks and responsibilities.
Action MTC-2.2A	Work with the Greater Vallejo Recreation District and senior advocacy organizations to develop a "safe routes for seniors" program.
Action MTC-2.2B	Provide informational materials to promote awareness of Safe Routes to School and related non-motorized transportation programs.
Action MTC-2.2C	Prioritize school access improvements identified by the Vallejo Police Department (VPD) in the City's Capital Improvement Program for near-term action.

POLICY MTC-2.3 Emergency Response Routes. Ensure adequate emergency vehicle access in all areas of Vallejo. Action MTC-2.3A Develop and adopt a map of emergency response routes that considers alternative options based on the potential for traffic congestion at peak commute times. Action MTC-2.3B Continue to involve the Police and Fire Departments in the development review process to ensure that applicable

CITYWIDE MOBILITY

Roadway classifications help define the function of various street types in the transportation network, based on level of traffic volume that can be served and the need to ensure efficient connectivity throughout Vallejo. Classifying roadway types

requirements for emergency access are met.



allows the City to monitor performance and plan for improvements needed to accommodate changes in traffic, pedestrian, and bicycle volumes, physical development, and transit service modifications over the life of the General Plan. Classifications are also necessary to ensure the City is eligible for roadway maintenance and grant funding.

As interest in safe and sustainable transportation systems has emerged, communities throughout California have been changing the transportation planning paradigm from a vehicle-centered exercise to a "Complete Streets" approach, in which all travel modes are accommodated in a balanced way based on the particular street's location, land use context, and function within the citywide circulation network. Both the Metropolitan Transportation Commission and Solano Transportation Authority administer Complete Streets Guidelines for Bay Area cities, with which the City of Vallejo complies.

Even while the shift to multi-modal Complete Streets planning is underway, Level of Service (LOS) remains a valuable tool to assess congestion levels and traffic flow performance of the roadway network at key locations. The City can use this tool along with metrics and policies governing non-auto transportation modes, with the ultimate goal of maintaining and enhancing a complete roadway network that serves all travel modes in a balanced, equitable, and sustainable way.

With a well-developed roadway network and no significant need for roadway capacity expansion beyond development of the Mare Island Specific Plan roadway network improvements, the General Plan defines the City's roadway network based on a baseline of traditional categories recognized by regional, State, and federal transportation agencies for purposes of grant funding for ongoing street maintenance and rehabilitation programs, plus an overlay of complete streets typologies as described further below.

Level of Service **Definitions**

- LOS A Free Flow or Insignificant Delays: Operations with very low delay. Most vehicles do not stop at all.
- Stable Operation or Minimal Delays: An occasional LOS B approach phase is fully utilized. Some drivers feel restricted.
- Stable Operation or Acceptable Delays: Drivers begin LOS C having to wait through more than one red signal. Most drivers feel somewhat restricted.
- LOS D Approaching Unstable or Tolerable Delays: Drivers may have to wait through more than one red signal. Queues may develop, but dissipate rapidly, without excessive delays.
- Unstable Operation or Significant Delays: Vehicles LOS E may wait through several signal cycles. Long queues form upstream from intersection.
- LOS F Forced Flow or Excessive Delays: Represents jammed conditions. Many cycle failures. Queues may block upstream intersections.

Source: Transportation Research Board 2010, Highway Capacity Manual, Volume 3, pp. 16-7 - 16-8.

Baseline Roadway Hierarchy

The General Plan roadway network using the baseline classification system is shown in Map MTC-3. The following descriptions summarize the different roadway functional classes.

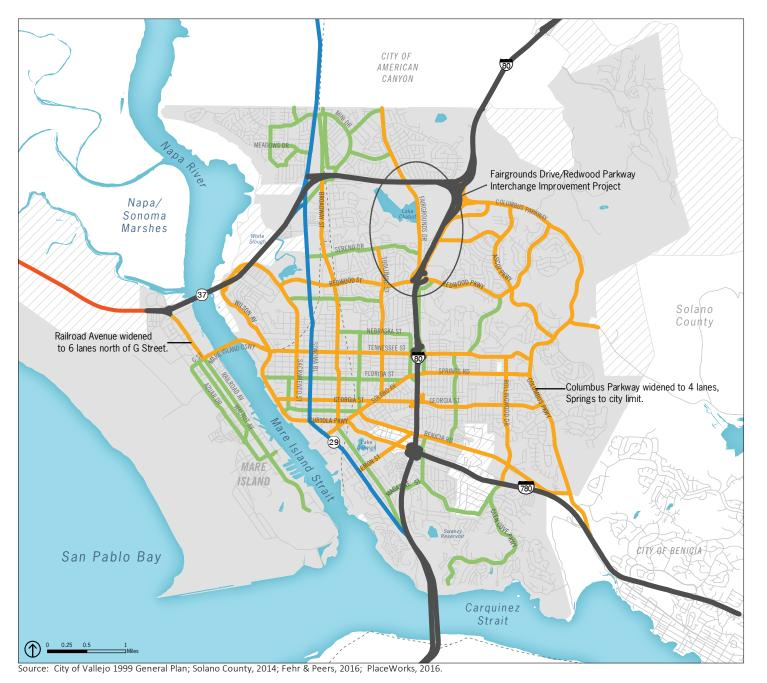
- Freeways provide mobility between Vallejo and regional destinations. Freeways are linked to the City's network via ramps, are fully access controlled, and are divided highways with at least two lanes per direction. Freeway capacities depend primarily on the number of through lanes and the presence of auxiliary lanes (lanes connecting an on-ramp to the downstream off-ramps).
- Two-Lane Highways provide mobility between Vallejo and regional destinations. The only two-lane highway in the study area is SR 37 just west of the Mare Island interchange. This facility has level terrain, a raised divider, and limited access.
- Principal Arterials/State Routes provide the highest level of mobility for traffic within the city after freeways and link freeways to other arterials, collectors, and local streets. Principal arterial streets typically have four travel lanes and are generally higher-speed roadways, with ½- to 1-mile signalized intersection spacing.
- Arterial Streets provide mobility for high traffic volumes between parts of the city, linking collectors to principal arterial streets and freeways. These roadways are typically lower-speed and have lower volumes than principal arterials, and provide two to four lanes, and sometimes six lanes. Arterials typically provide more property access points than principal arterials, but are still more restricted than collectors or local streets.
- Collector Streets provide connectivity within the city, linking local roads to arterials. Collectors, along with local streets, provide the highest level of access from private property driveways. Collectors typically have lower speeds than arterials, and more closely spaced intersections than arterials.
- Local Roadways provide direct access to property, and typically have higher intersection spacing and lower speeds than other roadway classes.

Table MTC-1 presents the 2040 daily traffic volume forecasts for the key roadway facilities in Vallejo, based on the General Plan land uses, and incorporating the planned roadway improvements shown in Map MTC-3. Using the traditional LOS grade system of A, representing free-flow uncongested conditions, and F representing jammed, stop-and-go conditions, all non-freeway roadways are projected to operate at LOS D or better.

Complete Streets Overlay

In November of 2012, the City Council adopted a Complete Streets policy to improve use of the transportation network for all users and help reduce greenhouse gas emissions. To ensure a balanced, multi-modal transportation network, the General Plan provides the guidance in Table MTC-2 as a first step toward establishing a Complete Streets Overlay Network according to typologies that consider the context of and prioritize travel modes for each street. The Complete Streets Overlay Network should be developed in coordination with the preparation of a Pedestrian and Bicycle Master Plan. The General Plan suggests the following preliminary definitions to guide the development of Vallejo's complete street typologies:

• Neighborhood Corridor – Neighborhood Corridor streets serve the transportation needs of the mix of uses within the linear corridor defined by the street. While vehicular circulation, including longer trips through the corridor, are accommodated, pedestrian and bicycle circulation are prioritized in order to make the corridor a vital public place with thriving businesses that serve the needs of the surrounding neighborhoods.



MAP MTC-3 Circulation

Freeway

Principal Arterial/State Route

Two-Lane Divided Highway

Arterial

Collector

All other roads classified as Local Roads

Vallejo City Limit

Sphere of Influence (SOI)

---- Railroad

Note regarding Mare Island roadway system:

The Mare Island Specific Plan describes a system of boulevards, avenues, commercial streets, and residential streets. For the purposes of this baseline report, the key streets shown are identified as collectors and arterials.

TABLE MTC-1 Vallejo General Plan Mitigated Update: Traffic Volume Forecasting

	Baseline	Existing (2014)			_ Baseline	Future (2040)		
Segment	Туре	Lanes	Volume	LOS	Type	Lanes	Volume	LOS
Walnut Avenue South of SR 37	Collector	2	2,900	В		N/A ^a		
Railroad Avenue South of SR 37	Collector	2	3,500	В	City Arterial	6	34,500	С
Wilson Avenue South of SR 37	Arterial	2	10,400	С	City Arterial	2	12,100	D
Sacramento Street South of SR 37	Arterial	4	3,900	С	City Arterial	4	10,000	С
Mare Island Causeway	Arterial	2	9,300	С	City Arterial	3	16,100	С
State Route 29 btwn Mini Drive & Meadows Drive	Principal Arterial	4	40,500	D	Principal Arterial	4	39,700	D
State Route 29 North of Sereno Drive	Principal Arterial	4	27,100	D	Principal Arterial	4	32,700	D
State Route 29 North of Couch St	Principal Arterial	4	18,000	С	Principal Arterial	4	18,500	С
State Route 29 btwn Florida Street & Georgia Street	Principal Arterial	4	16,100	С	Principal Arterial	4	22,700	С
Mare Island Way North of Georgia Street	Arterial	4	13,800	С	City Arterial	4	19,500	С
Georgia Street west of Santa Clara Street	Arterial	2	2,700	С	City Arterial	2	3,700	С
State Route 29 south of Solano Ave	Principal Arterial	4	10,900	С	Principal Arterial	4	14,000	С
State Route 29 south of Magazine St	Principal Arterial	4	8,900	С	Principal Arterial	4	12,400	С
Sereno Drive btwn Railroad Tracks & North Camino Alto	Collector	4	12,000	В	Collector	4	19,300	С
Redwood Street btwn Broadway & North Camino Alto	Arterial	4	19,000	С	City Arterial	4	24,100	D
Tennessee Street west of Amador Street	Arterial	4	17,200	С	City Arterial	4	31,000	D
Georgia Street west of Monterey Street	Arterial	2	7,400	С	City Arterial	2	13,400	D
Curtola Parkway east of Railroad Tracks	Arterial	4	17,400	С	City Arterial	4	22,400	С
Fairgrounds Drive North of Borges Lane	Arterial	4	19,900	С	City Arterial	4	21,500	С
Fairgrounds Drive south of SR 37	Arterial	4	11,900	С	City Arterial	4	14,400	С
Columbus Parkway west of Admiral Callaghan Lane	Arterial	6	29,000	С	City Arterial	6	36,900	D
Redwood Parkway btwn Admiral Callaghan & Cadloni Lane	Arterial	4	16,900	С	City Arterial	4	20,000	С

Vallejo General Plan Mitigated Update: Traffic Volume Forecasting **TABLE MTC-1**

	Baseline	Existing (2014)			Baseline	Future (2040)		
Segment	Туре	Lanes	Volume	LOS	Туре	Lanes	Volume	LOS
Tennessee Street btwn Maple Avenue & Vervais Avenue	Arterial	2	14,200	D	City Arterial	2	16,800	D
Springs Rd btwn Maple Avenue & Vervais Avenue	Arterial	4	15,400	С	City Arterial	4	18,200	С
Georgia Street btwn Maple Avenue & Annette Avenue	Arterial	4	8,800	С	City Arterial	4	10,400	С
Ascot Parkway btwn Columbus Parkway & Turner Parkway	Arterial	4	5,100	С	City Arterial	4	6,500	С
Columbus Parkway south of Ascot Parkway	Arterial	4	13,800	С	City Arterial	4	15,200	С
Columbus Parkway south of Georgia Street	Arterial	2	14,400	D	City Arterial	4	21,400	С
Benicia Rd west of Columbus Parkway	Arterial	2	3,300	С	City Arterial	2	4,900	С
Lake Herman Rd east of Columbus Parkway	Arterial	4	3,700	С	City Arterial	4	4,100	С

^a Walnut Avenue at SR 37 is replaced by a 6-lane two-way Railroad Avenue as part of the Mare Island Specific Plan. Source: Fehr and Peers, 2016.

TABLE MTC-2 Vallejo Preliminary Complete Street Definitions

			Mode Consideration		
Street Type	Transit	Pedestrians	Bicycles	Autos	Trucks
Neighborhood Corridor					Х
Transit Street					Х
State Route 29					
Bike Priority Streets ^a	0				Х
Arterials					Х
Collectors	0				Х
Local Streets	0				Χ
Truck Routes					

a. To be determined during Pedestrian and Bicycle Master Plan development.

☐ Accommodated X Prohibited LEGEND: ■ Dominant O Incidental



- Transit Street Transit Streets are those that serve the primary public transit routes. Signal pre-emption for transit vehicles and high-quality bus stops are provided on transit streets, and bus-only lanes may be provided where appropriate. Other travel modes, including pedestrians, bicycles and automobiles, are accommodated, but if there are conflicts in providing space for these modes, transit has the priority. Of the competing modes, the pedestrian mode is most important, since almost all transit trips begin and end with a walking trip.
- Sonoma Boulevard Designated as State Route 29 and owned and operated by Caltrans, Sonoma Boulevard is a key north-south connector in Vallejo that connects I-80 to SR 37 and points north in Solano and Napa counties. While vehicular (auto, bus, and truck) modes have traditionally been the priority on State Routes, Caltrans has adopted a Complete Streets program that mandates a balanced modal approach to planning for all state routes, and the Sonoma Boulevard Specific Plan identifies a variety of development features to support non-vehicle travel along the corridor between Curtola Parkway and Redwood Street.

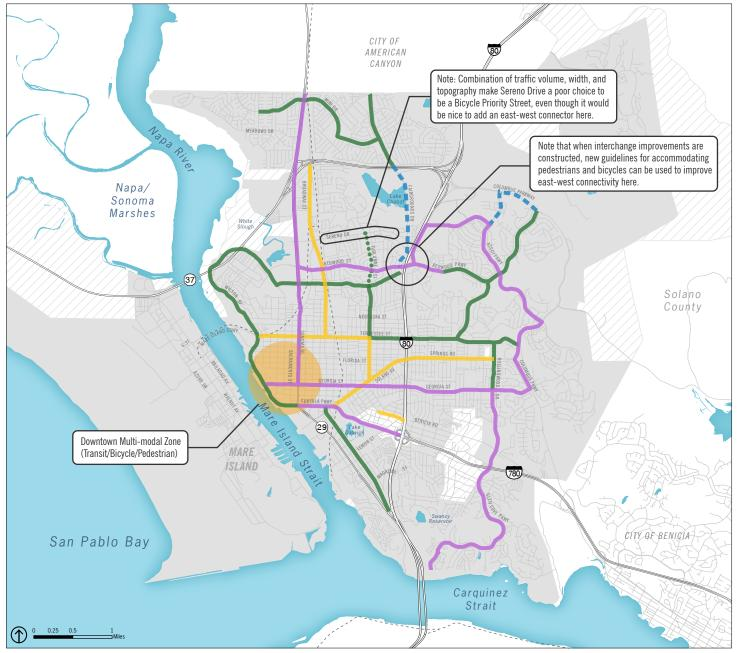
• Bike Priority Streets – Bike Priority Streets are those that provide key connections for bicyclists within the citywide bicycle network. Bike Priority Streets typically provide Class II facilities (bicycle lanes) or Class IV facilities (separated/buffered bikeways). Separated bikeways may be located on-street, but they add distance between the bicyclist and the motorized vehicle traffic. The separation may include grade separation, physical barriers, or on-street parking.

Truck Routes – While virtually all streets in the city may be used by trucks for direct delivery to a property on that street, Truck Routes are the roadways designated by the City for truck travel between the truck origin and the roadway on which the destination is located. All travel modes are generally accommodated on a truck route, but where conflicts exist, truck movements are given priority.

Map MTC-4 shows preliminary overlay locations to be used as a starting point for development of the Complete Streets Overlay Network. Together these forwardthinking efforts will position the City to be able to maintain and expand multi-modal transportation opportunities for all residents, employees, and visitors.



Source: Sonoma Boulevard Specific Plan



Source: Fehr & Peers, 2016; City of Vallejo, 2014; PlaceWorks, 2016.

MAP MTC-4 Preliminary Complete Streets Overlay

Neighborhood Corridor

Transit Street

Bicycle Priority Streets

Usable Segments for Transit Route (need exists for transit)

•••• Potential Valuable Bicycle Priority Street (topography is poor)

Vallejo City Limit

Sphere of Influence (SOI)

---- Railroa

The overlay network will be developed in coordination with the Pedestrian and Bicycle Master Plan.

POLICY MTC-2.4	Citywide Mobility. Maintain a transportation network that provides mobility for all ages and abilities and for all areas of the community.
Action MTC-2.4A	Annually update and prioritize the Capital Improvement Program list of roadway and transportation improvements needed to support all modes of travel in Vallejo.
Action MTC-2.4B	Consult with regional transportation agencies on projects that utilize the multi-modal transportation network to ensure a safe and efficient transportation system.
POLICY MTC-2.5	Street Classification System. Maintain a street classification system that establishes user mode priorities and associated performance standards for each type of street.
Action MTC-2.5A	Establish performance standards for each street type that include adequate emergency vehicle use.
Action MTC-2.5B	Set vehicle Level of Service of E or better as an advisory standard to be considered along with, but not to override, metrics for pedestrian, bicycle, transit, and emergency access performance, with the prioritization of metrics to be determined by the street type and context.
Action MTC-2.5C	 Include the following considerations in establishing performance metrics: (i) quality and connectivity of pedestrian facilities, based on best practice design guidelines including the California Manual on Uniform Traffic Control Devices (MUTCD) and

- the National Association of City Transportation Officials (NACTO) Urban Street Design Guide;
- (ii) quality and connectivity of the bicycle facilities, based on best practice design guidelines including the California MUTCD, Caltrans Highway Design Manual Chapter 1000, and the NACTO Urban Bikeway Design Guide;
- (iii) quality of the transit facilities and service, based on best practice design guidelines, including the NACTO Transit Street Design Guide, as well as on the service capacity and frequency as compared to measured or projected demand;
- (iv) adequacy of emergency access provided, as measured by the efficiency of emergency access routes and the presence or absence of barriers along primary routes.

Employ traffic management techniques, adjust traffic signal timing, and install speed management to meet performance standards for all modes of transportation.

Action MTC-2.5D

Action MTC-2.5F

Continue to collect both City and Regional transportation impact fees so that development makes fair share contribution to improvements needed to maintain established standards for all modes of transportation, including for traffic flow, roadway safety, and pavement condition.

POLICY MTC-2.6	Pavement Condition. Improve street pavement condition
	in Vallejo, prioritizing neighborhood corridors and
	arterials.

Target neighborhood corridors, commercial corridors, and Action MTC-2.6A arterial segments that have a pavement condition index (PCI) of 50 or less and enhance economic development opportunities as top priorities and seek funding for improvements.

Complete Streets. Increase accessibility for and use of **POLICY MTC-2.7** streets by pedestrians, bicyclists, and transit riders.

Action MTC-2.7A Investigate preparing and refining a Complete Streets map, classifying and prioritizing streets for alternative modes of transport.



Action MTC-2.7B	Seek funding to improve sidewalk conditions, including
	widening of substandard sidewalks and adding street trees and
	lighting.

Action MTC-2.7C Establish City regulations to improve walking and biking opportunities in new development, including features such as sidewalks, signage, streetscape improvements, bike lanes, and secured bicycle parking.

Adopt the National Association of City Transportation Officials Action MTC-2.7D (NACTO) Urban Street Design Guide and Urban Bikeway Design Guide to direct future improvement projects.

Factor in bus operational and access needs when considering Action MTC-2.7F the location, planning, and design of site improvements, considering such factors as bus operational needs, proximity of building to streets, and provision of sidewalks, supporting an efficient, reliable, and safe transit system accessible to all.

Action MTC-2.7F Update City regulations to allow use of sidewalk space for uses such as sidewalk dining or merchandise by adjacent businesses on commercial streets with sufficient width.

ECO-MOBILITY AND SUSTAINABLE TRANSPORTATION

Eco-mobility is travel through integrated, socially inclusive, and environmentally friendly transport options, including and integrating walking, cycling, rolling, and travel by transit. The objective is to encourage alternatives to the single-occupant vehicle and encourage mobility that uses fewer renewable resources, produces less pollution, and promotes community health. Eco-mobility encompasses the concept of sustainable transportation, seeking to encourage resource efficiency and environmental protection.

	on sustainably into the future will mean operating within	Action MTC-2.8F	Engage in regional planning efforts that include TDM.
available funding levels and positioning Vallejo to take advantage of current and future innovations such as alternative fuels, car-sharing, bicycle sharing, private transportation network services, autonomous vehicle technology, and other changes still to come.		POLICY MTC-2.9	Local Transit. Encourage increased local transit ridership to work, school, shopping, and recreation.
POLICY MTC-2.8	Transportation Demand Management. Decrease dependence on single-occupant vehicles by increasing the attractiveness of other modes of transportation.	Action MTC-2.9A	Coordinate with transit providers to facilitate local service that is timely, cost-effective, and responsive to community travel patterns and needs.
Action MTC-2.8A	Coordinate with employers and transit agencies to encourage and promote the use of shuttles, carpools, vanpools, transit passes, variable work hours, telecommuting, and other methods to reduce vehicle miles travelled (VMT).	Action MTC-2.9B	Work with Soltrans to identify and implement public realm improvements that support increased use of public transit, including inviting sidewalks, ADA-compliant curb ramps, signal priorities, and amenities such as sidewalks, benches, shelters, signage, and real-time schedule systems on key routes.
Action MTC-2.8B	Partner with major employers and local businesses to study the feasibility of creating one or more Transportation Management Associations (TMA) for cost-effective provision of transportation	Action MTC-2.9C	Seek funding for para-transit, neighborhood shuttle, pedi-cab, and other alternative transportation services.
	services and commute trip reduction strategies in Vallejo's job centers.	Action MTC-2.9D	Provide informational materials to promote walking and bicycling as healthy, affordable, and fun ways to get around Vallejo.
Action MTC-2.8C	As part of the site plan approval process, require development to provide services from a menu of transportation demand management (TDM) strategies that will reduce VMT.	POLICY MTC-2.10	Senior and Limited Mobility Population. Encourage provision of a variety of transportation services for
Action MTC-2.8D	Update City regulations to allow for home-based businesses, live-work spaces, shared offices, and office support uses as a way to reduce commute trips.	Action MTC-2.10A	seniors and community members with limited mobility. In collaboration with Soltrans, STA, GVRD, and local senior service providers, conduct a mobility needs assessment and
Action MTC-2.8E	As part of the General Plan annual review, include discussion of the progress of TDM improvements and programs, based on establishing methods for monitoring progress.		identify solutions to better serve the needs of seniors and people with limited mobility in Vallejo.



POLICY MTC-2.11 Sustainable Transportation. Ensure that circulation

improvements can be operated and maintained within

existing and future resource limitations.

Annually review transportation projects in the City's Capital Action MTC-2.11A

Improvement Program to ensure that near-term priorities are

achievable given available resources.

POLICY MTC-2.12 Resource Efficiency. Facilitate use of emerging vehicle

technology to help reduce vehicle miles travelled and

greenhouse gas emissions.

Monitor evolving technologies such as autonomous vehicles Action MTC-2.12A

and drone delivery systems and develop City quidelines for their

use, as appropriate, taking quidance from federal, state, and

regional regulations.

Collaborate with online wayfinding services to improve route Action MTC-2.12B

selection in Vallejo and minimize traffic routing on local

neighborhood streets.

Update City regulations to require or incentivize the installation Action MTC-2.12C

> of sufficient electric charging infrastructure at high-priority locations, such as large new employment sites and large new

multifamily residential developments.

POLICY MTC-2.13 Alternative Fuel Vehicles. Utilize alternative fuel vehicles

as much as feasible.

Work with the Solano Transportation Authority (STA) and other Action MTC-2.13A

> partners to install electric vehicle charging stations in all Cityowned parking facilities downtown and at major parking

facilities and employment centers.

Action MTC-2.13B Work with public transportation agencies, such as the Solano

> Transportation Authority and Soltrans, to develop a strategy to implement a network of public and private alternative fueling stations, such as electric vehicle charging stations and stations

providing compressed natural gas (CNG).

Consider measures such as regulations or incentives to promote Action MTC-2.13C

the installation of electric charging infrastructure at high-priority

locations, such as new large employment sites.

Provide information to the community to support use of Action MTC-2.13D

alternative fuel vehicles.

GOAL MTC-3

Interconnected Community: Improve connections within and between Vallejo's neighborhoods for all travel modes. 33

Local mobility depends on easy, convenient connections between destinations. Direct reliable transit service, and continuous, safe, and attractive bicycle and pedestrian facilities will promote travel to destinations around town by alternatives to the automobile. Providing Vallejoans with safe and efficient options for getting around is the key to ensuring mobility and connectivity throughout the community.

CITYWIDE CONNECTIVITY

The City of Vallejo coordinates with numerous public agencies to operate the local transportation system. Caltrans has responsibility for the freeways and highways, including Sonoma Boulevard, the city's marquee thoroughfare. Solano Transportation Authority serves as the Congestion Management Agency for Solano County, responsible for overseeing countywide transportation planning, programming of select transportation funds, managing and providing transportation programs and services, delivering transportation projects, and setting transportation priorities. Soltrans plans, delivers and funds local and express bus service in Vallejo, including seven local fixed routes, four limited service routes during the school year within Vallejo and Benicia, and five intercity routes connecting to surrounding areas. Local transit service routes are shown on Map MTC-6. Continued development of a local bicycle network will build on the existing Vallejo Trails Master Plan, produced by the City and GVRD in 1988, which envisions an integrated trail system within the city and sphere of influence (SOI); and the Solano County Bicycle Plan, which includes existing and planned routes to and through Vallejo. Map MTC-5 shows the current and planned bicycle routes.

POLICY MTC-3.1 Coordinated Transportation Planning. Ensure that improvements to the transportation network support a land use pattern that connects the community and facilitates travel among Vallejo's neighborhoods.

Work with Caltrans, Solano County, Soltrans, and the Solano Action MTC-3.1A Transportation Authority to identify and seek funding for improvements that make intra-city travel easier, including for transit, bicycles, and pedestrians.

Synchronize improvements to the local street network with Action MTC-3.1B planned expansion of the County bicycle network and the regional trail system in Vallejo.

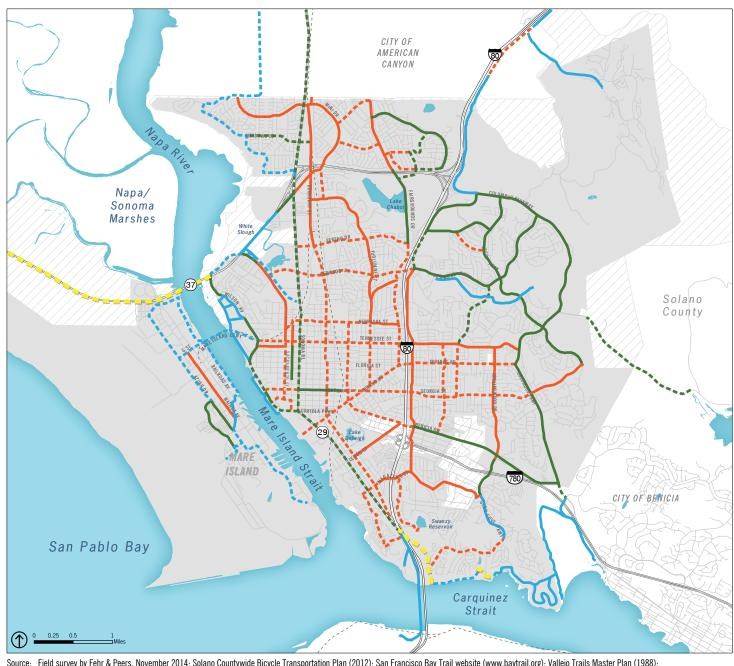
Involve residents, businesses, and other community members in Action MTC-3.1C choosing among options for street improvement projects to create a stronger sense of place and neighborhood ownership in the design of roads, streetscapes, and other transportationrelated facilities.

MAP MTC-5 Bicycle Network

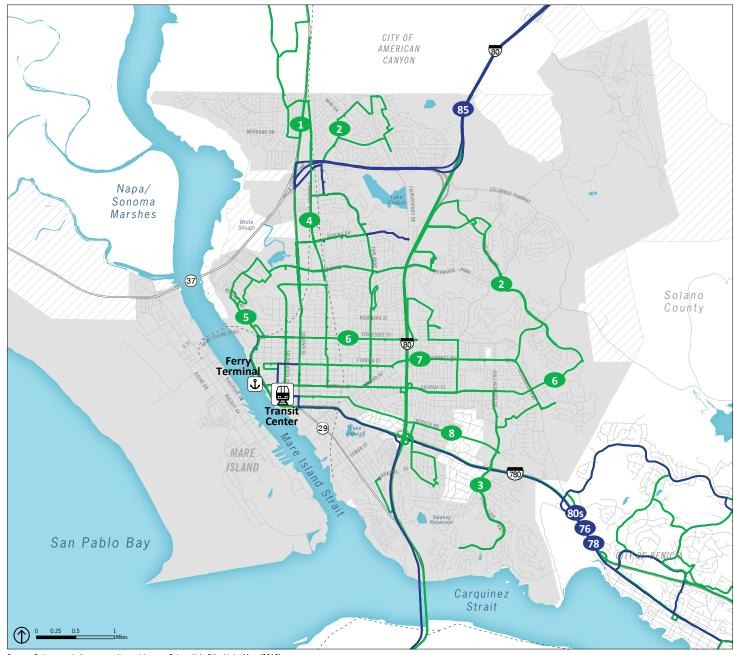
- Class 1 Bicycle Facility (Existing)
- Class 1 Bicycle Facility (Planned/Proposed)
- Class 2 Bicycle Facility (Existing)
- - Class 2 Bicycle Facility (Planned/Proposed)
- Class 3 Bicycle Facility (Existing)
- --- Class 3 Bicycle Facility (Planned/Proposed)
- Planned Bay Trail Extension
- Vallejo City Limit
- Sphere of Influence (SOI)
- ---- Railroad

Revised 08/16/2017

Note: Bicycle Network to be Revised per Action MTC-2.1A



Source: Field survey by Fehr & Peers, November 2014; Solano Countywide Bicycle Transportation Plan (2012); San Francisco Bay Trail website (www.baytrail.org); Vallejo Trails Master Plan (1988); Sonoma Blvd Specific Plan (2017); Solano Yolo Bike Links Map (2014); Mare Island Specific Plan (2008).



MAP MTC-6 **Transit Service**

Local Routes

Multi-Zone Routes

Vallejo City Limit

Sphere of Influence (SOI)

---- Railroad

Source: Soltrans website, www.soltransride.com; Solano Yolo Bike Links Map (2015).

Action MTC-3.1D Extend Capitol Street so that it connects Santa Clara Street to

Mare Island Way, improving circulation and strengthening multi-modal connections between downtown and the

waterfront, including the Ferry Terminal.

POLICY MTC-3.2 Local Transit. Encourage improvements in citywide

transit service that directly connect major destinations in Vallejo, including commercial districts, job centers, and

projected growth areas.

Action MTC-3.2A In partnership with Soltrans, provide periodic forums for

community input regarding needed changes to transit routes

and schedules.

Action MTC-3.2B Engage major employers in an effort to determine the feasibility

of a shuttle connecting Vallejo Station with job centers.

POLICY MTC-3.3 Corridors. Attract development to key "main streets" that

will catalyze use by the community.

Action MTC-3.3A Prioritize the design and installation of attractive streetscape

improvements along central Sonoma Boulevard (from Curtola Parkway to Redwood), Springs Road, Solano Avenue, Tennessee Street (west of I-80), Tuolumne Street, Broadway Street, and

Sacramento Street (near White Slough).

ACTIVE TRANSPORTATION

Active transportation is any self-propelled, human-powered mode of transportation, including walking, bicycling, rolling, and skating. Whether for recreation, commute, or everyday errand purposes, active transportation is easy, affordable and good for us. To

encourage active transportation, the focus needs to be on providing high-quality facilities, removing barriers, closing gaps in the network and encouraging use.

The relatively flat topography in many parts of the city and temperate local climate make cycling an attractive option in many parts of the city. While there are many bike lanes and designated bike routes in place, closing gaps in the network will make longer trips through the city easier and encourage more people to cycle. Figure MTC-1 illustrates the range of bikeway facility options available to further develop the active transportation network in Vallejo.

FIGURE MTC-1 BIKEWAY CLASSIFICATION



Class I Bike Path (Separated)



Class III Bike Route



Class II Bike Lane



Class IV Bikeway (Cycletrack)



POLICY MTC-3.4

Walking, Biking, and Rolling. Expand the local bicycle and trail network to provide safe, healthy, attractive options for non-motorized travel among destinations in Vallejo, including for wheelchair users.

Action MTC-3.4A

Where appropriate and feasible, convert underused City rightsof-way to bikeways along travel lanes, drainage canals, and rail corridors, to enhance connectivity.

Action MTC-3.4B

Pursue public and private funding to expand and link the network of pedestrian and bicycle paths and facilities beginning in selected transit-oriented priority areas.

Action MTC-3.4C

Regularly maintain key neighborhood connection routes to facilitate bicycle access, including through debris removal and street repair.

DOWNTOWN/WATERFRONT

The downtown and waterfront area is the heart of Vallejo, a major destination for residents, employees, and visitors alike. Access to the area needs to be guick and easy, and once there, an array of options should make getting around simple and enjoyable. A key concept for ensuring that the downtown and waterfront area remains accessible in the years to come is encouraging people to "park once" when they visit, and choose to walk, bike or take transit from one downtown destination to the next, Design guidelines developed in the Downtown Specific Plan and the Waterfront Planned Development Master Plan provides additional guidance.

POLICY MTC-3.5

Walkability. Promote a well-designed, interconnected, pedestrian-friendly environment in the Downtown/ Waterfront District.

Action MTC-3 5A

Continue to improve the pedestrian realm connecting downtown with the waterfront and along the waterfront on both sides of the Mare Island Strait, consistent with the Waterfront Planned Development Master Plan and the Mare Island Specific Plan.

Action MTC-3.5B

Convert selected downtown streets to temporary pedestrian-only use on a regularly scheduled basis for events such as the Downtown Farmers' Market.

POLICY MTC-3.6

Wayfinding. Emphasize pedestrian access in the Downtown/Waterfront circulation system.

Action MTC-3.6A

Enhance and expand the wayfinding and branded signage program for the Downtown/Waterfront District to direct residents and visitors to key destinations, transit, and parking. **POLICY MTC-3.7** Shared Streets. Facilitate access to and through the District by alternatives to the automobile.

Action MTC-3.7A Establish shared streets within the Downtown/Waterfront District that accommodate bicycles and transit through provision of dedicated lanes where appropriate.

POLICY MTC-3.8 Park Once. Encourage drivers to park once and then walk or use transit, shuttles, or other non-motorized modes of transportation between destinations in the Downtown/Waterfront District.

Action MTC-3.8A Update time restrictions for on-street parking, particularly where retail frontage is desired or required, to optimize availability and use of parking spaces.

POLICY MTC-3.9 Sufficient Parking. Provide for sufficient but not excessive parking.

Action MTC-3.9A

Update City regulations to allow shared parking, unbundled parking, and other methods to ensure appropriate levels and flexibility for parking on private properties, consistent with the Downtown Specific Plan. Consider strategies described in MTC's Parking Toolkit and other resources.

Action MTC-3.9B As needed, require parking demand and management studies for significant projects.

Action MTC-3.9C Design parking lots, where feasible, to include clearly marked and shaded pedestrian pathways between transit facilities and building entrances.

Action MTC-3.9D Develop a central parking facility, consistent with the Downtown Specific Plan.

WATERWAYS

Vallejo is a river and bay city, where local waterways provide ample opportunity to build connections within the community. The City operates the Municipal Marina, situated in a prime location between the San Francisco Bay and the Delta close to the Mare Island Causeway. The Marina has 670 slips ranging in length from 20 to 110 feet that are available to the public for rent on a monthly basis. There is also a publicly accessible boat launch ramp near the Marina and in the southern waterfront. In addition, the privately owned, publically accessible Glen Cove Marina includes 200 slips ranging in length from 24 to 72 feet. The City operates and maintains the vertical lift span bridge on the Causeway, with a clearance of 12.4 feet when the span is down and 99.7 feet with the span fully raised.

The waterfront promenade envisioned on both sides of Mare Island Strait presents opportunities for water taxis to complement cross-strait ferry service, offering enhanced connections to points along Mare Island Strait for residents, employees, and



visitors. With easy access to the Napa River, Vallejo's central waterfront area could be a launching point for a range of commercial boating activities, including dinner cruises and other recreational water-based activities.

POLICY MTC-3.10	Boating. Support recreational boating in Vallejo and foster the development of commercial boating activities, including dinner cruises and water taxis.
Action MTC-3.10A	Operate the Municipal Marina in a financially viable manner.
Action MTC-3.10B	Seek funding for marina operations and maintenance, including needed dredging within the existing harbor.
Action MTC-3.10C	Explore the interest of potential dinner cruise and water taxis operators in providing services on Mare Island Strait and the Napa River.

POLICY MTC-3.11 Cross-Strait Connections. Facilitate connections across Mare Island Strait.

Explore the feasibility of water shuttles connecting the Action MTC-3.11A Downtown/Waterfront District and points on Mare Island.



LIST OF ARTS AND CULTURE, AND **COMMUNITY HEALTH POLICIES AND ACTIONS**

INTRODUCTION

The General Plan is intended to be an accessible and user-friendly tool to engage the community in its implementation. The General Plan update process included a robust outreach process that informed the development of goals, policies, and actions, which resulted in identification of two communitywide unifying subjects that are especially key to achieving the vision encompassed in the Plan: Arts and Culture and Community Health. This index provides a tool for community members, project applicants, City staff, and partner agencies to easily and efficiently locate those key topics and identify the interrelationships among them.

Arts and Culture

Number	Text
Policy CP-3.2	Neighborhood Focal Points. Promote school facilities that serve as neighborhood focal points where residents and families come together.
Action CP-3.2B	Support local arts groups, VCUSD, GVRD, and community organizations in developing and delivering art and cultural educational offerings and activities for the entire community.
Policy CP-3.7	Recreational and Cultural Activities. Provide a full range of recreational, cultural, and artistic activities that caters to the diverse interests of Vallejoans, including intergenerational opportunities.
Action CP-3.7A	Collaborate with GVRD to periodically assess community needs, develop responsive recreational and cultural programming and facilities, and identify funding.
Action CP-3.7B	Support community groups in providing recreational and cultural activities and programs for community members, including after school and weekend programs for youth.
Action CP-3.7C	Assemble a volunteer task force to assist in developing teen programming and increasing participation rates.
Action CP-3.7D	Develop and adopt an Arts and Culture Master Plan to promote and enrich arts and culture throughout the community based on surveys and other data to identify needs and priorities, and identify public and private funding sources to ensure ongoing support for arts and cultural activities.
Action CP-3.7E	Pursue joint use agreements with VCUSD and other educational institutions that provide Vallejo residents with additional opportunities for cultural and recreational activities in school and college facilities.
Action CP-3.7F	Revive the Commission on Culture and the Arts to serve as the voice of the arts community, stimulate the visual and performing arts in Vallejo, and promote Vallejo's culture and artistic assets to enhance the positive image of the city.
Policy CP-3.8	Recreational and Cultural Facilities. Encourage recreational and cultural venues in neighborhoods, corridors, urban villages, and downtown, including private commercial recreational facilities, to complement activities and programs provided by GVRD.
Action CP-3.8A	Review City regulations and update as feasible to facilitate development of new recreational and cultural facilities in Vallejo's neighborhoods.
Policy CP-3.9	Celebrate Vallejo. Promote community events, festivals, and public art installations that highlight Vallejo's history, identity, and diversity while celebrating the interests of Vallejo residents and attracting visitors.
Action CP-3.9A	Support community festivals and events that promote diversity and build connections in the community, such as the Mad Hatter Festival, National Night Out, farmers markets, tree-planting events, arts and cultural gatherings, and neighborhood clean-up days.
Action CP-3.9B	Work with community groups and local businesses to identify public and private spaces, such as civic plazas and shopping malls that may be used for cultural awareness activities such as festivals, art exhibitions, and poetry presentations.
Policy CP-5.5	Multicultural Access. Promote cultural competency by offering City services responsive to the needs of Vallejo's diverse cultural and ethnic communities.
Action CP-5.5A	Provide information in languages other than English.

Arts and Culture

Number	Text
Action CP-5.5B	Expand educational programs and training for City employees and officials necessary to ensure that culturally appropriate service can be provided.
Policy NBE-1.9	Cultural Resources. Protect and preserve archaeological, historic, and other cultural resources.
Action NBE-1.9A	Continue to require that land use activities comply with State requirements and follow best practices to ensure that cultural resources are not impacted and that appropriate agencies and technical experts are involved in the evaluation and protection of resources and sites.
Action NBE-1.9B	Maintain a dialogue with local Native American groups regarding sensitive cultural resources in Vallejo.
Action NBE-1.9C	Support protection and formal designation of the Sacramento-San Joaquin Delta region.
Policy NBE-1.12	Historic Preservation. Promote community awareness of the benefits of historic preservation.
Action NBE-1.12A	Work with community, real estate, and commerce organizations to promote the connection between historic resources and the economic and cultural well-being of the community.
Action NBE-1.12B	In collaboration with local historic preservation organizations, continue the annual preservation awards program to recognize property owners for completing appropriate rehabilitation and/or restoration of historic properties.
Policy NBE-2.4	Play to Strengths. Capitalize on Vallejo's maritime tradition, higher education presence, and historic downtown to keep and attract land use activities that contribute positive energy to the community.
Action NBE-2.4A	Continue to use the Mare Island Specific Plan to guide development and conservation on Mare Island and support activities that contribute to the economic and social well-being of the community.
Action NBE-2.4B	Continue to work with merchants, arts groups, historic preservation advocates, and local chambers of commerce to promote business and revitalization efforts in the Downtown/Waterfront District.
Policy NBE-2.6	Center for Arts and Creativity. Attract more artists and entrepreneurs to live and work in Vallejo.
Action NBE-2.6A	Coordinate with arts, merchant, and neighborhood groups to promote Vallejo as a great place to live and work as an artist.
Action NBE-2.6B	Work with private interests to seek funding to assist development projects that would rehabilitate existing buildings for arts uses where economically feasible.
Action NBE-2.6C	Update City regulations to allow and encourage art studios, galleries, community arts spaces, and performing arts and nightlife venues in appropriate locations.
Action NBE-2.6D	Study the feasibility of offering incentives for development that provides affordable opportunities for housing and studio spaces for artists and creative workers in the Downtown/Waterfront District.
Policy NBE-3.2	Downtown Identity . Ensure that buildings and public spaces contribute to the visual identity of the Downtown/Waterfront District and complement the walkable character of the area.

Arts and Culture

Number	Text
Action NBE-3.2A	Continue to apply the Downtown and Waterfront Design Guidelines and require compliance with the Secretary of the Interior's Standards for designated historic resources.
Action NBE-3.2B	Continue to offer innovative programs to make interim use of vacant and underutilized spaces downtown, such as the Downtown Art Windows Project.
Action NBE-3.2C	Allow pop-up retail and other creative uses of alleyways and underutilized properties to better connect downtown and the waterfront.
Policy NBE-3.4	Local Art Scene. Promote arts and culture, and integrate public art and performance spaces into public and private development.
Action NBE-3.4A	Consider adopting a "percent for art" ordinance, requiring new development and redevelopment over an established threshold to incorporate public art or make an in lieu contribution to the Public Art Project Fund.
Action NBE-3.4B	Sponsor mural projects for blank building walls in the Downtown/Waterfront District.
Action NBE-3.4C	Continue to support the Downtown Arts & Entertainment District consistent with the Downtown Specific Plan.
Policy NBE-4.2	Waterfront Open Space. Activate waterfront open spaces adjacent to downtown Vallejo.
Action NBE-4.2A	Work with local and regional economic agencies and groups to attract business and activities that will bring local residents, families, and visitors to the waterfront regularly.
Action NBE-4.2B	Sponsor activities, programs, and temporary events for community members and visitors that activate the waterfront on both sides of Mare Island Strait.
Action NBE-4.2C	Encourage temporary uses such as food trucks, vendors, and festivals.
Action NBE-4.2D	Install amenities such as playscapes, exercise equipment, picnic spaces, and public art.
Policy EET-1.3	Visitor Destination. Make Vallejo an important visitor destination in the Bay Area.
Action EET-1.3A	Collaborate with Visit Vallejo to enhance the tourism economy, including a multi-faceted strategy that includes arts, culture, history, lodging, and entertainment.
Action EET-1.3B	Promote Vallejo's rich naval heritage and support development of a naval tourist attraction on Mare Island.
Action EET-1.3C	Update City regulations to expand opportunities for lodging in the Downtown/Waterfront District.
Action EET-1.3D	Collaborate with major land owners to recruit retailers, dining establishments, and hotels.
Action EET-1.3E	Seek funding for regional transportation links between tourist destinations in Vallejo and the surrounding region, including visitor rail, shuttle service, and enhanced ferry service.
Policy EET-1.5	Arts and Entertainment. Foster a vibrant local arts community to strengthen Vallejo's position as a regional destination for arts and entertainment
Action EET-1.5A	Promote the Downtown/Waterfront District as a music, theater, and entertainment district serving students, visitors, and the region.

Arts and Culture

Number	Text
Action EET-1.5B	Attract new businesses to complement existing music, theater, and entertainment venues.
Action EET-1.5C	Increase the visibility of local arts and artisans through citywide marketing and branding.
Action EET-1.5D	Support the coordination of community festivals and events, including working with local groups to market and publicize materials and volunteer resources, to promote Vallejo festivals and boost attendance.
Action EET-1.5E	Continue the City's film permitting program to attract film and television efforts that boost Vallejo's visibility and provide revenue for the City.
Policy EET-1.10	Public Land. Improve City-owned land and properties to stimulate private investment in employment and high-quality commercial, residential, and mixed-use development.
Action EET-1.10B	Implement the Waterfront Planned Development Master Plan for the Northern Waterfront (north and west of Mare Island Way and south of Mare Island Causeway) to provide housing, visitor serving retail and dining, and open space amenities.
Policy EET-2.2	Good Jobs. Retain and attract new businesses offering high quality jobs.
Action EET-2.2B	Seek out businesses that build on Vallejo's competitive advantages and offer high and living wage jobs in a range of industries such as advanced manufacturing, maritime industrial, biosciences/life sciences, arts and entertainment, and tourism/hospitality.
Policy EET-2.4	Prepared and Versatile Workforce. Increase community workforce preparedness for a wide variety of sectors, including arts and culture, health care, high tech, maritime, and manufacturing.
Action EET-2.4E	Identify and market local life-long learning opportunities, including work-study programs, internships, and expanded curriculum offerings, in collaboration with educational institutions, businesses, and non-profit organizations.
Policy EET-3.3	Dynamic Downtown. Reduce commercial vacancy and increase business activity in the downtown, including arts and cultural enterprises and student-serving businesses.
Action EET-3.3A	Use the Vallejo marketing program and media campaign to promote tourism and day visits to the city, highlighting the historic Downtown and its emergence as an arts and entertainment district (refer to EET-1.6).
Action EET-3.3B	Assist in the coordination of regular arts events Downtown that highlight local talent and increase foot traffic for merchants.
Action EET-3.3C	Strengthen connections within the Downtown/Waterfront District through improved wayfinding features and dining and retail business attraction efforts.
Action EET-3.3D	Work with Vallejo Central Core Restoration Corporation (CCRC), property owners and managers, and employers in the shopping, entertainment, arts, dining, hotel, recreation, and nightlife sectors to coordinate marketing efforts and improve inter-business synergy.
Policy EET-3.4	Commercial and Neighborhood Corridors. Enhance commercial corridors to create a vibrant mix of places to live, work, shop, and play.
Action EET-3.4D	Collaborate with business owners, property owners, and/or BIDs to seek funding for and provide incentives to facilitate facade/streetscape/ access improvements, improve signage, and provide for public art and gathering places along commercial corridors.

Arts and Culture

Number	Text
Action EET-3.4I	Help coordinate communication between local businesses and the arts community, including cooperation on branding, streetscape activation
	initiatives, festivals, and events starting downtown and spreading to the corridors.
Policy EET-3.6	Innovative Enterprises and Workspaces. Support community-based and non-governmental efforts that nurture start-ups and small-scale
Pulley EE1-3.0	manufacturers to help them grow in Vallejo.
Action EET-3.6A	Identify and promote zoning that supports innovative businesses located in residential neighborhoods, including home-based, peer-to-peer,
ACTION LLT-J.UA	mobile, and micro businesses.
Action EET-3.6B	Identify existing buildings suitable for or that could be reused or re-purposed for food and beverage production, small-scale artisanal and
	specialized manufacturing, contemporary maker businesses and small maker spaces.
Action EET-3.6C	Seek out developers who have expertise in adaptive reuse.
Action FFT 2 CD	Amend City regulations as necessary and appropriate to accommodate incubator and co-working spaces to serve Vallejo's artist,
Action EET-3.6D	entrepreneurial, and low income communities.
Action EET-3.6E	Consider promoting all or a portion of Downtown Vallejo or Mare Island's industrial district as an "Innovation District," "Maker District," and/or
	"Advanced Manufacturing Hub" to clearly position the City as part of the San Francisco Bay Area innovation eco-system, and coordinate this
	initiative with the development of the Vallejo marketing program.

Number	Text
Policy CP-1.1	Retail Food Sources. Strive to ensure that all households in Vallejo have easy access to retail sources of affordable healthy food, including organic options, such as full-service grocery stores, ethnic food markets, produce markets, and convenience stores.
Action CP-1.1A	Work with Solano Public Health, universities, and other partners to identify areas of Vallejo that lack affordable healthy food retail options, using retail food indices and the United States Department of Agriculture (USDA) "food desert" designation, and including maps that illustrate factors such as concentration of fast food restaurants and convenience food outlets, areas that lack affordable healthy food, areas with limited transportation options, and areas of poverty.
Action CP-1.1B	Update City regulations and explore incentives to attract a full service grocery store to South Vallejo and any other identified "food deserts."
Action CP-1.1C	In collaboration with Solano Public Health and other partners, consider a program to encourage markets to stock fresh produce and other healthy foods.
Action CP-1.1D	Consider updating City regulations to limit the number of fast food outlets and mobile vendors serving primarily unhealthy food near schools and parks and in areas with existing fast food outlets.
Action CP-1.1E	Work with Soltrans to improve bus service to food shopping; and with Soltrans or other partners to establish a shuttle program for seniors and other community members who may not drive.
Action CP-1.1F	Work with Solano Public Health and other partners to continue and expand the ability to use the Electronic Benefit Transfer (EBT) program at farmers' markets and other sources of healthy food.
Policy CP-1.2	Locally Grown Food. Collaborate with community partners to support and expand Vallejo's community gardens, Community Supported Agriculture (CSA) programs, and urban agriculture.
Action CP-1.2A	Work with community garden programs, Vallejo City Unified School District (VCUSD), Solano Community College, residents, and other local advocates, to establish a network of community gardens as sources of fresh produce, education, and social cohesion.
Action CP-1.2B	Work with GVRD, residents, colleges and universities, Solano Public Health, and other community partners to identify community garden opportunities in parks or appropriate properties and on City-owned property.
Action CP-1.2C	Consider leasing publicly owned, non-contaminated vacant land for agricultural use, and work with partners such as colleges and universities to identify potential sites.
Action CP-1.2D	Develop City regulations that encourage urban agriculture and farm stands, as appropriate.
Action CP-1.2E	Publicize and promote the availability of food grown in Vallejo.
Policy CP-1.3	Healthy Eating Programs. Complement access to healthy food with programs to promote healthier eating.
Action CP-1.3A	Work with schools, Solano Public Health, local hospitals, and community health professionals and organizations active in urban farming, such as Loma Vista Farms, to develop a public education program highlighting the benefits of a whole foods, plant-based diet.

Number	Text
Action CP-1.3B	Explore programs with the VCUSD, Solano Public Health, community garden groups, and other advocates to provide healthy foods in schools and other public institutions.
Action CP-1.3C	Provide information on State and federal programs such as SNAP (Supplemental Nutrition Assistance Program), WIC (Women, Infants, and Children), and school lunch programs at farmers markets and other community events.
Action CP-1.3D	Work with Solano Public Health to enlist restaurants in the CalFresh Restaurant Meals Program.
Policy CP-1.4	Active Recreation Facilities. Ensure all Vallejo residents are served by convenient and safe active recreation facilities that meet the needs of all ages, abilities, and interest groups.
Action CP-1.4A	Include active recreation opportunities for a range of ages and interests as considerations in planning and projects for the central waterfront and shoreline areas.
Action CP-1.4B	Assess on an on-going basis the safety of existing recreational facilities in Vallejo by mapping crime in areas near existing facilities and identify measures to increase safety.
Action CP-1.4C	Explore opportunities for providing access to safe places for recreational in-water activities, such as boating, kayaking, paddle boarding, and swimming.
Action CP-1.4D	Support GVRD and the Florence Douglas Senior Center in exploring the need for a multi-generational center that will provide opportunities for education, physical exercise, and other active living programs.
Action CP-1.4E	Promote community "ownership" of active recreation facilities by establishing programs that encourage local residents and neighborhood organizations to "adopt," protect, and maintain parks, open spaces, and trails.
Policy CP-1.5	Active Recreation Programming. Support and expand active recreation programs in Vallejo.
Action CP-1.5A	Support the GVRD, residents, and community partners to assess the need for recreation programs and services and develop a strategy for addressing those needs.
Action CP-1.5B	Work with local community groups and Solano Public Health to initiate walking, hiking, cycling, and other recreation clubs and activities to increase participation, safety, and social cohesion.
Policy CP-1.6	Active Transportation Network. Promote the health benefits of walking and bicycling by providing a convenient and safe network of bicycle paths and routes, sidewalks, pedestrian paths, and trails, including connections with major destinations such as civic facilities, educational institutions, employment centers, shopping, and recreation areas.
Action CP-1.6A	Identify problem locations in Vallejo regarding pedestrian/auto and bicycle/auto collisions, identify measures (e.g., traffic calming, improved street lighting) to reduce collisions, and develop a prioritized program for implementing identified measures.
Action CP-1.6B	Support and expand Vallejo's Safe Routes to Schools program in collaboration with the VCUSD, Vallejo Police Department, Solano Public Health, and Solano Transportation Authority (STA).
Action CP-1.6C	Encourage school siting decisions that take safe walking and bicycling access into account.

Number	Text
Action CP-1.6D	Develop guidelines for public and private projects that promote safe, convenient, and attractive bike and pedestrian facilities, including amenities to enhance bike and pedestrian activity, such as bicycle racks, lockers, street trees, public art, and street furniture.
Action CP-1.6E	Seek resources to increase police presence in and around bike and walking paths and pedestrian areas, through means such as reintroducing bike patrols by the Vallejo Police Department and re-establishing police substations in key areas.
Action CP-1.6F	Work with neighborhood watch groups to improve safety for bicyclists and pedestrians and to increase the use of active transportation.
Action CP-1.6G	Develop a "safe routes for seniors" program in collaboration with seniors' organizations.
Policy CP-1.7	Green Space. Promote community physical and mental health through provision and preservation of the urban forest, natural areas, and "green" infrastructure (i.e. best practices water management).
Action CP-1.7A	Seek funding to develop and implement an Urban Greening Plan that identifies needs, opportunities, projects, and potential funding, in collaboration with community partners.
Action CP-1.7B	Regularly maintain the health of City street trees.
Action CP-1.7C	Support efforts by stewardship agencies to preserve wetland and open space areas.
Action CP-1.7D	Work with partners, including Solano Public Health, universities, and other groups to develop and maintain maps that illustrate access to green spaces within Vallejo neighborhoods.
Action CP-1.7E	Continue to implement green infrastructure practices that draw upon natural processes to address storm water drainage and flood control and potentially add to Vallejo's network of green spaces.
Policy CP-1.8	Strong Schools, Engaged Students and Families. Support efforts by schools to reduce the dropout rate in recognition that education is a predictor of health.
Action CP-1.8A	Support the VCUSD, Solano Community College, other community partners, and parents helping keep students in and graduate from school.
Policy CP-1.9	Secondhand Smoke. Limit exposure to secondhand smoke, including from electronic smoking devices.
Action CP-1.9A	Work with GVRD and Solano Public Health to expand the City's existing ordinance prohibiting smoking in its parks to: 1) include electronic smoking devices; and 2) apply it to transit stops and other public outdoor spaces.
Action CP-1.9B	Work with Solano Public Health and other community partners to consider adopting an ordinance regulating smoking in new and existing multi-family units.
Policy CP-1.10	Tobacco Sales and Children. Protect children by restricting the location of tobacco sales.
Action CP-1.10A	Amend City regulations to require use permit review to consider the potential negative impacts of uses proposing to sell tobacco in proximity to schools and other youth-serving facilities, and in areas with existing tobacco retailers.

Number	Text
Action CP-1.10B	Consider establishing an annual fee on tobacco retailers to fund a regular monitoring program to increase compliance with tobacco related laws.
Policy CP-1.11	Responsible Alcohol Sales. Promote responsible alcohol sales through regulation and education.
Action CP-1.11A	Consider establishing an annual fee on alcohol retailers to fund a regular monitoring program to increase compliance with alcohol sale laws.
Action CP-1.11B	Continue to support responsible beverage service training through the California Department of Alcoholic Beverage Control.
Action CP-1.11C	Consider amending City regulations to limit the number and density of convenience stores selling alcohol, including those within close proximity to one another and to schools and other youth-serving facilities.
Policy CP-1.12	Clean Air. Protect the community from harmful levels of air pollution.
Action CP-1.12A	Convert the City fleet of street sweepers and other large-scale equipment from fossil fuel to alternative fuel types, and work with service providers to convert refuse and recycling trucks to alternative fuels, in conformance with Bay Area Air Quality Management District (BAAQMD) requirements for fleets.
Action CP-1.12B	Update City regulations to set BAAQMD-recommended limits for particulate emissions from construction, demolition, debris hauling, and utility maintenance.
Action CP-1.12C	Provide information regarding advances in air-quality protection measures to schools, home owners, and operators of "sensitive receptors" such as senior and child care facilities.
Action CP-1.12D	Periodically review and update City regulations to comply with changes in State law and BAAQMD Guidelines pertaining to coal or wood-burning devices.
Action CP-1.12E	Periodically review the Building Code for consistency with the latest California Green Building Standards Code, and assess the need for updates to require new construction and remodels to employ best practices and materials to reduce emissions, both during and after construction.
Action CP-1.12F	Update City regulations to prohibit grading operations when wind speeds (as instantaneous gusts) exceed 25 miles per hour, or require the use of water trucks to wet soil.
Policy CP-1.13	Clean Water. Provide a safe, adequate water supply citywide.
Action CP-1.13A	Periodically assess the need to repair or replace aging water supply infrastructure, and incorporate upgrades and improvements into the Capital Improvement Program as needed.
Action CP-1.13B	Develop a plan to upgrade and finance water infrastructure improvements.
Action CP-1.13C	Maintain a water rate structure that adequately funds water infrastructure maintenance and replacement projects as required by federal, State, and local regulations.
Action CP-1.13D	Continue to provide information on water conservation best practices to residents and businesses in Vallejo.
Action CP-1.13E	Support the efforts of federal, State, regional, and local agencies to clean up impaired water bodies in Vallejo.

Number	Text
Policy CP-1.14	Healthy Economic Development. Consider healthy community criteria and environmental health standards in efforts to attract new businesses to Vallejo.
Action CP-1.14A	Consider developing and adopting a "healthy development checklist" to evaluate potential new development under appropriate criteria, which might include exposure to harmful levels of air pollution, effects on the noise environment, relationship to the active transportation network and the safety of that network, and effects on social cohesion.
Policy CP-1.15	Water Quality. Maintain and improve water quality in a way that provides public and environmental health benefits.
Action CP-1.15A	Require new development to incorporate site design, source control, and treatment measures to keep pollutants out of stormwater during construction and operational phases, consistent with City of Vallejo Municipal Ordinance.
Action CP-1.15B	Encourage new development to incorporate low impact development (LID) strategies, such as rain gardens, filter strips, swales, and other natural drainage strategies, to the greatest extent feasible, in order to reduce stormwater runoff levels, improve infiltration to replenish groundwater sources, reduce localized flooding, and reduce pollutants close to their source.
Action CP-1.15C	Consult with appropriate regional, State, and federal agencies to monitor water quality and address local sources of groundwater and soil contamination, including possible underground storage tanks, septic tanks, and industrial uses, as necessary, to achieve State and federal water quality standards.
Action CP-1.15D	Require new development to connect to the Vallejo Sanitation and Flood Control District sewer system for treatment of wastewater rather than septic systems, which are not allowed.
Policy CP-3.4	Parks. Plan for and provide parkland and facilities to support Vallejo's recreational needs.
Action CP-3.4A	Maintain a standard of 4.25 acres of parkland per thousand residents and continue to require that new residential development make a fair share contribution to future parks development.
Action CP-3.4B	Work with GVRD, VSFCD, and other community partners to identify potential sites for new parks, playgrounds, recreation centers, sports fields, skate parks, and other recreational facilities in underserved areas as well as in areas where population growth is anticipated. Collaborate to explore funding mechanisms for acquisition and maintenance of new parks and facilities.
Action CP-3.4C	Update the City regulations to allow a portion of the parkland dedication requirement to be met through the provision of on-site mini parks and trails in new development.
Policy CP-3.6	Park Safety. Ensure that parks are designed and managed to maximize the personal safety of users and maintain the visibility of play areas.
Action CP-3.6A	Implement community-based policing strategies in coordination with neighborhood groups and local residents to improve personal safety and encourage use of parks and facilities.
Action CP-3.6B	Work with GVRD to periodically conduct CPTED audits of park facilities to identify and prioritize improvements that can enhance safety.

Number	Text
Policy CP-3.7	Recreational and Cultural Activities. Provide a full range of recreational, cultural, and artistic activities that caters to the diverse interests of Vallejoans, including intergenerational opportunities.
Action CP-3.7A	Collaborate with GVRD to periodically assess community needs, develop responsive recreational and cultural programming and facilities, and identify funding.
Action CP-3.7B	Support community groups in providing recreational and cultural activities and programs for community members, including after school and weekend programs for youth.
Action CP-3.7C	Assemble a volunteer task force to assist in developing teen programming and increasing participation rates.
Action CP-3.7E	Pursue joint use agreements with VCUSD and other educational institutions that provide Vallejo residents with additional opportunities for cultural and recreational activities in school and college facilities.
Action CP-3.7F	Revive the Commission on Culture and the Arts to serve as the voice of the arts community, stimulate the visual and performing arts in Vallejo, and promote Vallejo's culture and artistic assets to enhance the positive image of the city.
Policy CP-3.8	Recreational and Cultural Facilities. Encourage recreational and cultural venues in neighborhoods, corridors, urban villages, and downtown, including private commercial recreational facilities, to complement activities and programs provided by GVRD.
Action CP-3.8A	Review City regulations and update as feasible to facilitate development of new recreational and cultural facilities in Vallejo's neighborhoods.
Policy CP-4.4	Foster Collaboration. Foster collaboration between the City, educational institutions, the business community, social service providers, community organizations, and grassroots neighborhood and civic groups.
Action CP-4.4B	Establish a healthy community consortium, including Solano Public Health and other government agencies, foundations, non-profit and other community and faith-based groups, educational institutions, and businesses to address and promote the community health and wellness topics presented in this Plan.
Policy CP-4.5	Volunteering. Encourage and support residents as volunteers to supplement City and agency staff in the delivery of community services, including recreation, youth, and senior programs.
Action CP-4.5A	Partner with community organizations and faith-based groups to establish a volunteer program that expands services to seniors.
Action CP-4.5B	Partner with community organizations, parent teacher associations, and workforce development organizations to establish volunteer programs that match residents with volunteers who can provide mentoring and relevant, real-world training to youth and adults.
Action CP-4.5C	Work with advocacy groups to encourage individuals from underrepresented minority populations to represent their communities in civic life, including on City boards and commissions.
Policy CP-5.2	Lifelong Care. Support community members at all stages of life with programs to improve quality of life.
Action CP-5.2C	Provide information about shelter and food assistance programs via the range of the City's communication tools.

Number	Text
Action CP-5.2D	Coordinate with local and regional agencies and organizations to address the welfare of children, through such means as trauma-informed care for children, youth, and families involved with child welfare.
Policy NBE-1.4	Waterway Restoration. Restore riparian corridors and waterways throughout the city.
Action NBE-1.4A	Collaborate with GVRD, Vallejo Sanitation & Flood Control District (VSFCD), and other partners to evaluate creek conditions and restoration opportunities, and to develop policies covering setbacks from creeks, damage prevention, stewardship, nuisance abatement, public access, and other community and environmental concerns.
Action NBE-1.4B	Work with the U.S. Environmental Protection Agency (USEPA), Regional Water Quality Control Board (RWQCB), Solano County, and neighboring jurisdictions in efforts to reduce pollution in local waterbodies.
Action NBE-1.4C	Work with VSFCD and GVRD, as appropriate, to maintain Lake Chabot, Lake Dalwigk, and other detention basins for stormwater management and for public recreational use.
Policy NBE-1.6	Open Space. Conserve and enhance natural open space areas in and adjacent to Vallejo and its waterfront.
Action NBE-1.6A	In collaboration with Solano Land Trust and North Bay partner jurisdictions, seek funding for implementation of conservation projects in the Tri- City and County Cooperative Planning Area.
Action NBE-1.6C	In coastal wetland and marsh areas and along creeks, allow and provide amenities to support public recreational activities compatible with conservation of the natural environment, such as picnicking, hiking, and nature and wildlife educational opportunities.
Policy NBE-1.8	Urban Forest . Encourage planting of street trees and landscaping to beautify the city, encourage walking and biking, and create a stronger sense of identity.
Action NBE-1.8A	Support community efforts that involve tree planting, tree care, and the stewardship of public space beyond what City resources can provide.
Action NBE-1.8B	Update the Tree Ordinance, including requirements for preservation of trees of a minimum size.
Action NBE-1.8C	Develop a Comprehensive Tree Management Program to ensure appropriate protection for urban forest resources.
Policy NBE-1.13	Community Preservation. Encourage high standards of property maintenance and rapid abatement of conditions contributing to blight.
Action NBE-1.13A	Update City regulations, adequately staff and fund, and increase enforcement as needed to require adequate structure and yard upkeep, increase penalties for illegal dumping and graffiti, and prohibit inappropriate outdoor storage (including non-operating vehicles).
Action NBE-1.13B	Support efforts by homeowners associations, neighborhood groups, and civic organizations to abate nuisances and improve the appearance of the community.
Action NBE-1.13C	Conduct regular inspections to ensure that multi-family properties comply with City building, sanitation, property maintenance, and safety codes.
Policy NBE-4.3	Trails. Support development and implementation of a comprehensive plan for trails that provides access to the waterfront.

Number	Text
Action NBE-4.3A	Facilitate development of a promenade and trail, along the waterfront or as close to the waterfront as feasible, extending from the Zampa Bridge in South Vallejo north to River Park and White Slough.
Action NBE-4.3B	Identify priority scenic views and points of interest along the waterfront and potential connections to surrounding destinations.
Action NBE-4.3C	Seek funding for infrastructure improvements, landscaping, and outdoor amenities to increase pedestrian, bike, and transit access to the water and build linkages to downtown Vallejo.
Policy MTC-1.3	First/Last Mile Connections. Provide enhancements to the local transit network that make it easier and more convenient to use regional transit.
Action MTC-1.3A	Pursue One Bay Area grants and other funding to better connect regional transit and the local bicycle and pedestrian network, including through physical infrastructure, wayfinding signage, and real-time information displays.
Action MTC-1.3B	Work with the Solano Transportation Authority (STA) and local employers to expand guaranteed ride home and rideshare programs, including through preferential parking, recognition incentives, and use of social media and smartphones.
Policy MTC-1.5	Regional Trail Network. Continue to participate in efforts to complete the regional trail network through Vallejo.
Action MTC-1.5A	Seek funding to complete the San Francisco Bay Trail through Vallejo from the Zampa Bridge in the south, along the waterfront or as close to waterfront as feasible, to the Napa Valley Vine Trail in the north, and the San Francisco Bay and Ridge Trail to the east of I-80 in the Glen Cove area.
Policy MTC-1.6	Public Access. Promote public access to open space and trails.
Action MTC-1.6A	Work with responsible public agencies, including transit operators, to provide convenient public access to open space lands and trails, except in those areas where public safety would be compromised or significant land use conflicts would occur.
Action MTC-1.6B	Where feasible and appropriate, require conservation easements that provide public access over private lands.
Action MTC-1.6C	Work with public agencies and non-profit organizations to establish a coordinated web-presence and region-wide map of open space areas and recreational facilities.
Policy MTC-2.1	Safety First. Prioritize pedestrian, bicycle, and automobile safety over traffic flow.
Action MTC-2.1A	Prepare a citywide Bicycle and Pedestrian Master Plan that builds on the 1998 Plan, identifies improvements needed to close gaps in the network and work toward a "Vision Zero" target for eliminating traffic fatalities and reducing non-fatal collisions.
Action MTC-2.1B	Prioritize completion of sidewalk and bicycle projects listed in the Bicycle and Pedestrian Master Plan as City resources allow.
Action MTC-2.1C	Establish a neighborhood traffic-calming program to involve residents in identifying issues on neighborhood streets and actions to address them.
Policy MTC-2.4	Citywide Mobility. Maintain a transportation network that provides mobility for all ages and abilities and for all areas of the community.
Policy MTC-2.5	Street Classification System. Maintain a street classification system that establishes user mode priorities and associated performance standards for each type of street.

Number	Text
Policy MTC-2.7	Complete Streets. Increase accessibility for and use of streets by pedestrians, bicyclists, and transit riders.
Action MTC-2.7B	Seek funding to improve sidewalk conditions, including widening of substandard sidewalks and adding street trees and lighting.
Action MTC-2.7C	Establish City regulations to improve walking and biking opportunities in new development, including features such as sidewalks sidewalks, signage, streetscape improvements, bike lanes, and secured bicycle parking.
Action MTC-2.7D	Adopt the National Association of City Transportation Officials (NACTO) Urban Street Design Guide and Urban Bikeway Design Guide to direct future improvement projects.
Action MTC-2.7F	Update City regulations to allow use of sidewalk space for uses such as sidewalk dining or merchandise by adjacent businesses on commercial streets with sufficient width.
Policy MTC-3.1	Coordinated Transportation Planning. Ensure that improvements to the transportation network support a land use pattern that connects the community and facilitates travel among Vallejo's neighborhoods.
Action MTC-3.1A	Work with Caltrans, Solano County, Soltrans, and the Solano Transportation Authority to identify and seek funding for improvements that make intra-city travel easier, including for transit, bicycles, and pedestrians.
Action MTC-3.1B	Synchronize improvements to the local street network with planned expansion of the County bicycle network and the regional trail system in Vallejo.
Action MTC-3.1C	Involve residents, businesses, and other community members in choosing among options for street improvement projects to create a stronger sense of place and neighborhood ownership in the design of roads, streetscapes, and other transportation-related facilities.
Policy MTC-3.4	Walking, Biking, and Rolling. Expand the local bicycle and trail network to provide safe, healthy, attractive options for non-motorized travel among destinations in Vallejo, including for wheelchair users.
Action MTC-3.4A	Where appropriate and feasible, convert underused City rights-of-way to bikeways along travel lanes, drainage canals, and rail corridors, to enhance connectivity.
Action MTC-3.4B	Pursue public and private funding to expand and link the network of pedestrian and bicycle paths and facilities beginning in selected transit- oriented priority areas.
Action MTC-3.4C	Regularly maintain key neighborhood connection routes to facilitate bicycle access, including through debris removal and street repair.
Policy MTC-3.5	Walkability. Promote a well-designed, interconnected, pedestrian-friendly environment in the Downtown/Waterfront District.
Action MTC-3.5B	Convert selected downtown streets to temporary pedestrian-only use on a regularly scheduled basis for events such as the Downtown Farmers' Market.

Number	Text
Policy MTC-3.7	Shared Streets. Facilitate access to and through the District by alternatives to the automobile.
Action MTC-3.7A	Establish shared streets within the Downtown/Waterfront District that accommodate bicycles and transit through provision of dedicated lanes where appropriate.

